



A Member of the RSK Group plc

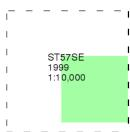
10k Raster Mapping

Published 1999

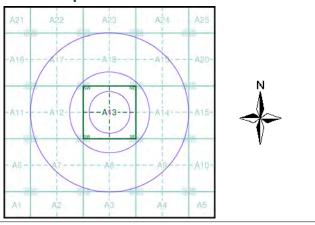
Source map scale - 1:10,000

The historical maps shown were produced from the Ordnance Survey's 1:10,000 colour raster mapping. These maps are derived from Landplan which replaced the old 1:10,000 maps originally published in 1970. The data is highly detailed showing buildings, fences and field boundaries as well as all roads, tracks and paths. Road names are also included together with the relevant road number and classification. Boundary information depiction includes county, unitary authority, district, civil parish and constituency.

Map Name(s) and Date(s)



Historical Map - Slice A



Order Details

 Order Number:
 180883921_1_1

 Customer Ref:
 733272/AW

 National Grid Reference:
 358600, 171800
 Slice: Site Area (Ha): Search Buffer (m):

А 0.05 1000

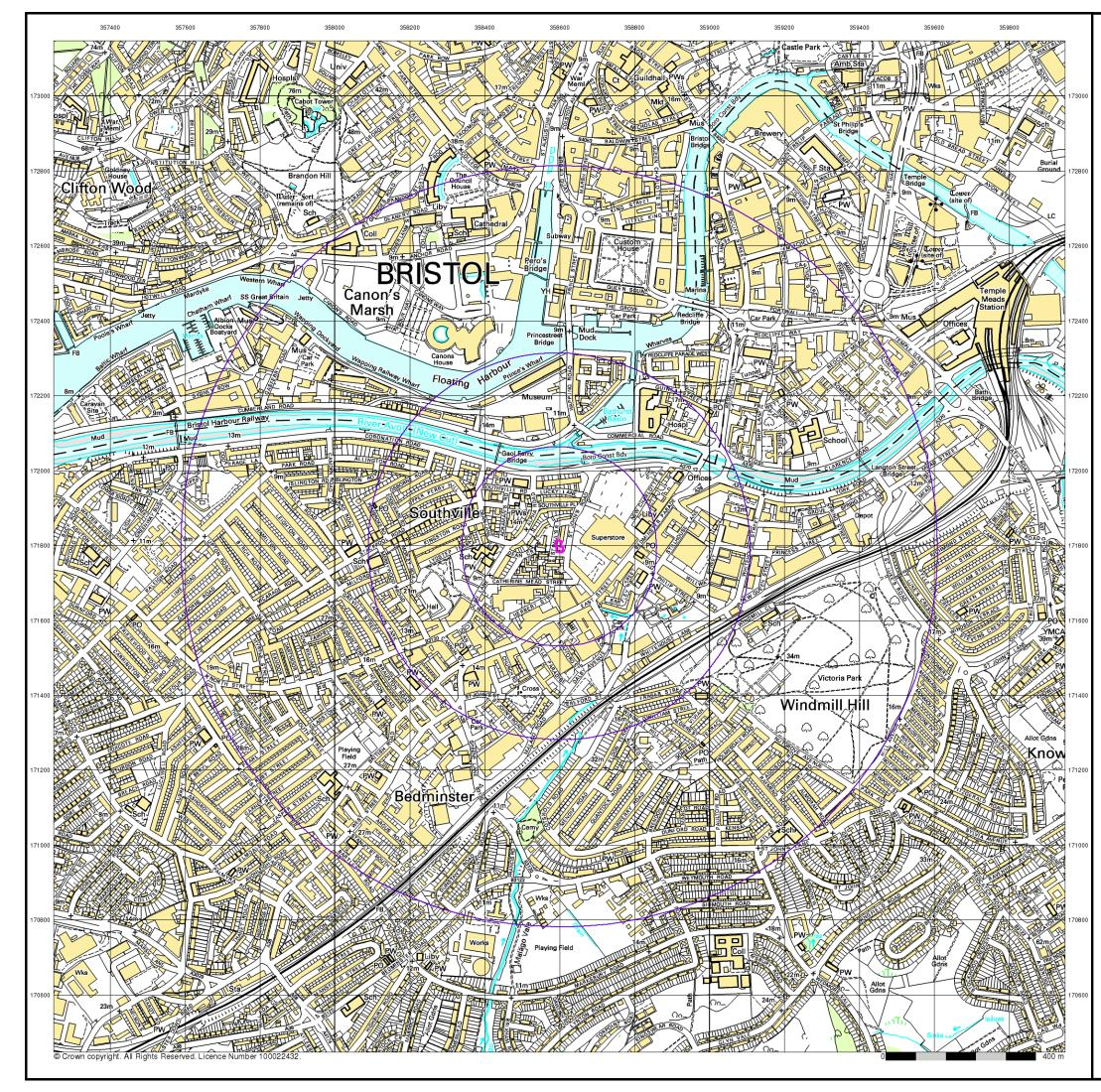
Site Details

Lombard Service Station, Brook Road, Southville, BRISTOL, BS3 1AJ





Tel: Fax: Web:





A Member of the RSK Group plc


10k Raster Mapping

Published 2006

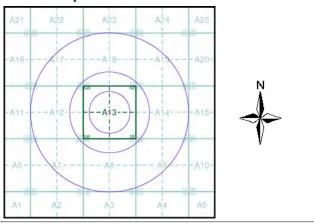
Source map scale - 1:10,000

The historical maps shown were produced from the Ordnance Survey's 1:10,000 colour raster mapping. These maps are derived from Landplan which replaced the old 1:10,000 maps originally published in 1970. The data is highly detailed showing buildings, fences and field boundaries as well as all roads, tracks and paths. Road names are also included together with the relevant road number and classification. Boundary information depiction includes county, unitary authority, district, civil parish and constituency.

Map Name(s) and Date(s)



Historical Map - Slice A



Order Details

 Order Number:
 180883921_1_1

 Customer Ref:
 733272/AW

 National Grid Reference:
 358600, 171800
 Slice: Site Area (Ha): Search Buffer (m):

А 0.05 1000

Site Details

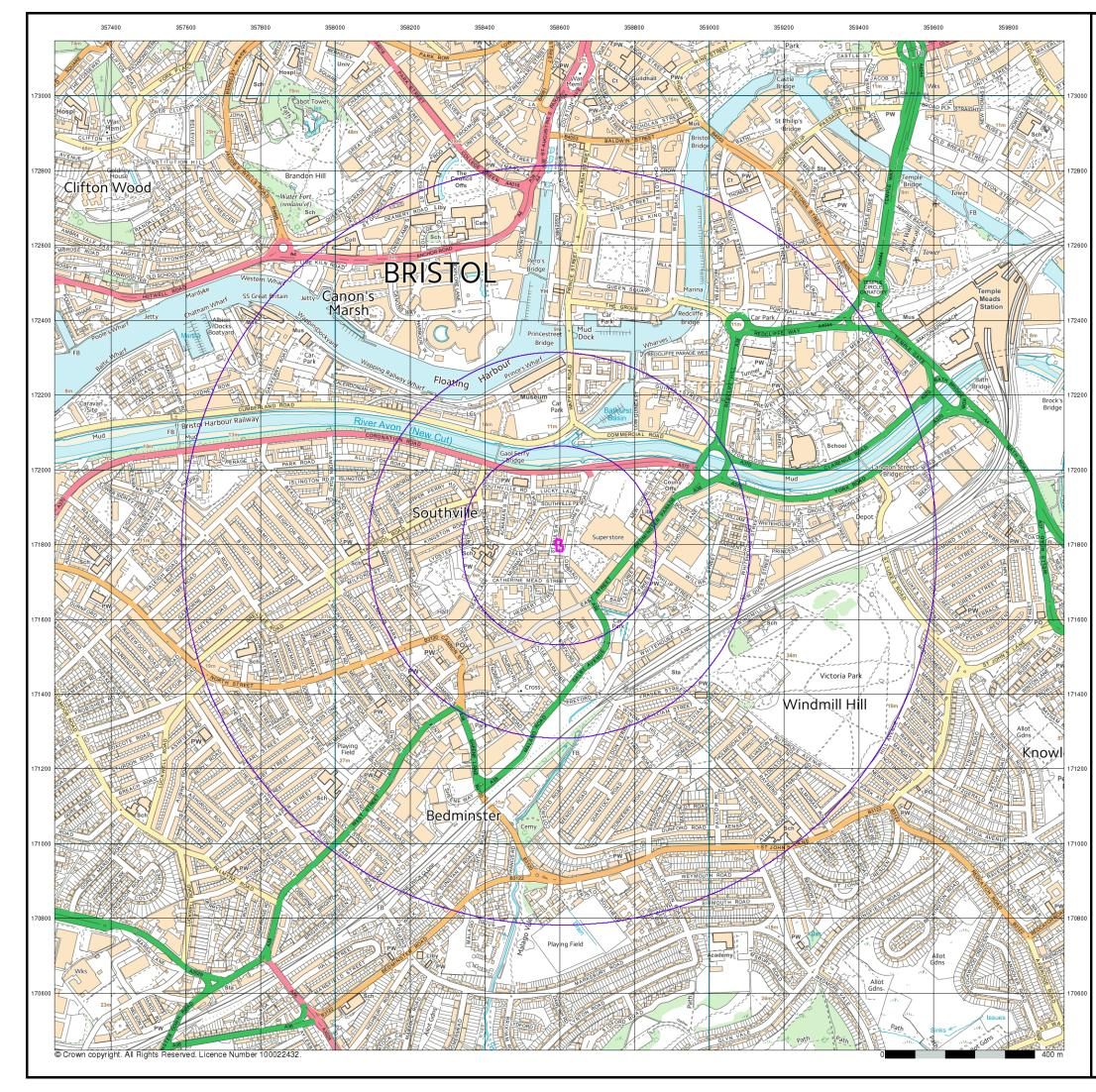
Lombard Service Station, Brook Road, Southville, BRISTOL, BS3 1AJ





Tel: Fax: Web:

0844 844 9952 0844 844 9951 www.envirocheck.co.uk





A Member of the RSK Group plc

VectorMap Local

Published 2018

Source map scale - 1:10,000

VectorMap Local (Raster) is Ordnance Survey's highest detailed 'backdrop' mapping product. These maps are produced from OS's VectorMap Local, a simple vector dataset at a nominal scale of 1:10,000, covering the whole of Great Britain, that has been designed for creating graphical mapping. OS VectorMap Local is derived from large-scale information surveyed at 1:1250 scale (covering major towns and cities),1:2500 scale (smaller towns, villages and developed rural areas), and 1:10 000 scale (mountain, moorland and river estuary areas).



Jonathan Evans

From:Petroleum <petroleum@bristol.gov.uk>Sent:02 October 2018 13:06To:Adam WattsSubject:RE: Petroleum records search for Former Lombards Service Station,

Hi Adam,

I have searched the Petroleum records held by this team and have not found any information relating to tanks past or present at this site.

That is not to say tanks have not been present and given the former site use, further investigations should be carried out.

As the petroleum licensing authority for this area we carry a limited amount of historical information about the storage of petroleum throughout the city. We took responsibility for this function from Avon Fire and Rescue Service in 2007 and ask that you bear in mind that the inherited files may not be complete.

I shall forward the invoice for this search once prepared. The fee will be £39.54. Please provide a purchase order number by return if necessary.

Regards,

Michelle

Michelle Williams Senior Public Protection Officer/Petroleum Enforcement Officer Regulatory Services Communities Bristol City Council PO Box 3176 Bristol BS3 9FS

Tel: (0117) 922 2752 Fax: (0117) 922 3395

E-mail: <u>michelle.williams@bristol.gov.uk</u> <u>michelle.williams@bristol.gcsx.gov.uk</u> <u>petroleum@bristol.gov.uk</u>

Data Protection Privacy Notice:

Full details of how Regulatory Services uses your data and why it is collected can be found at the following link:

https://www.bristol.gov.uk/en_US/about-our-website/privacy

IMPORTANT NOTICE: Privileged and/or confidential information may be contained in this message and/or any attachments to it. If you are not the intended recipient (or responsible for the delivery of the message to such person), you may not copy or deliver this message to anyone. You should instead delete it (from both your 'in box' and your 'trash' or 'recycling' box) and you are requested to kindly notify the sender to confirm this action has been taken by reply to this e-mail. Any opinions, recommendations and other information which do not relate to official business of

Bristol City Council are included in this message on the basis that they are personal to the sender and must be understood as neither given nor endorsed by Bristol City Council. Please advise immediately if your employer does not consent to internet email for messages of this kind.

From: Adam Watts [mailto:Adam.Watts@soils.co.uk]
Sent: 25 September 2018 12:13
To: Petroleum
Cc: Emma Tournier; Nick Evans
Subject: Petroleum records search for Former Lombards Service Station,

Dear Sirs,

Can we please commission a petroleum license search for the former Lombard Service Station site on Brook Lane, Southville, BS3 1AJ. The purpose of the search is to support a land contamination assessment for potential redevelopment of the site, so any records pertaining to historic fuel storage and dispensing at the site would be of interest.

The search area outline is set out on the attached drawing which suggests that the current garage building may be recorded as no.s 8 to 11 St Pauls Road.

If you have any records please confirm the fee and I will provide a purchase order by return,

Best regards,

Adam

Adam Watts Senior Geo-Environmental Engineer

Structural Soils Ltd The Old School, Stillhouse Lane, Bedminster, Bristol, BS3 4EB, UK

A member of the RSK Group plc

Switchboard: +44 (0) 117 947 1000 Mobile: +44(0) 7800 553 537 Email: <u>adam.watts@soils.co.uk</u>

http://www.soils.co.uk

Twitter: <u>@StructuralSoils</u> LinkedIn: <u>Structural-Soils</u> Facebook: <u>StructuralSoilLtd</u> Google+: <u>Structural-Soils</u>

Structural Soils Ltd is registered in England at Spring Lodge, 172 Chester Road, Helsby, Cheshire, WA6 0AR, UK. Registered number 828694

This message contains confidential information and is intended only for the individual named. If you are not the named addressee, you should not disseminate, distribute or copy this e-mail. Please notify the sender immediately by e-mail if you have received this e-mail by mistake and delete this e-mail from your system. E-mail transmission cannot be guaranteed to be secure or error-free as information could be intercepted, corrupted, lost, destroyed, arrive late or incomplete, or contain viruses. The sender therefore does not accept liability for any errors or omissions in the contents of this message, which arise as a result of e-mail transmission. If verification is required, please request a hard-copy version. Structural Soils Ltd, The Old School, Stillhouse Lane, Bedminster, Bristol, BS3 4EB, UK

Before printing think about your responsibility and commitment to the ENVIRONMENT!

Council services: http://www.bristol.gov.uk/service Latest council news: http://www.bristol.gov.uk/ournews Consultations: http://www.bristol.gov.uk/consult