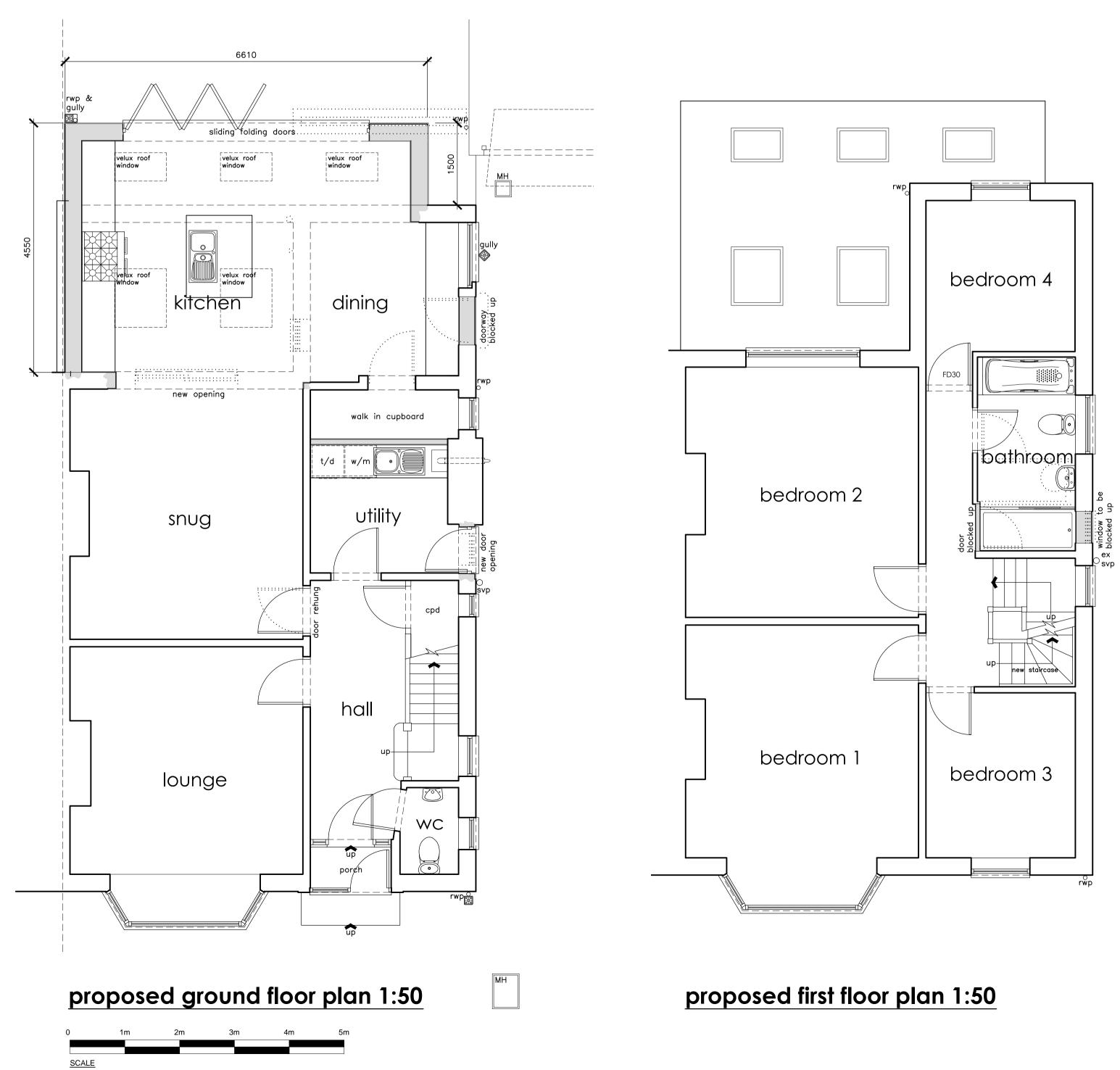


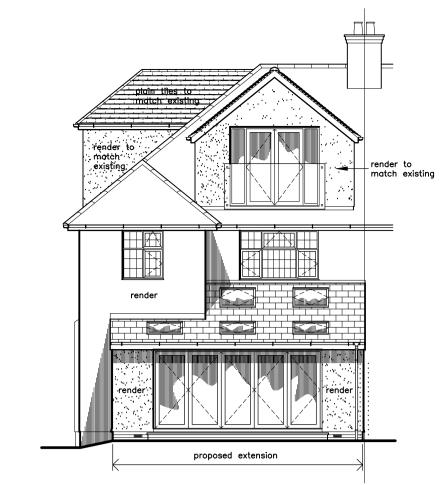
proposed front elevation 1:100

6.0m 8.0m 4.0m 10.0n SCALE 1:100

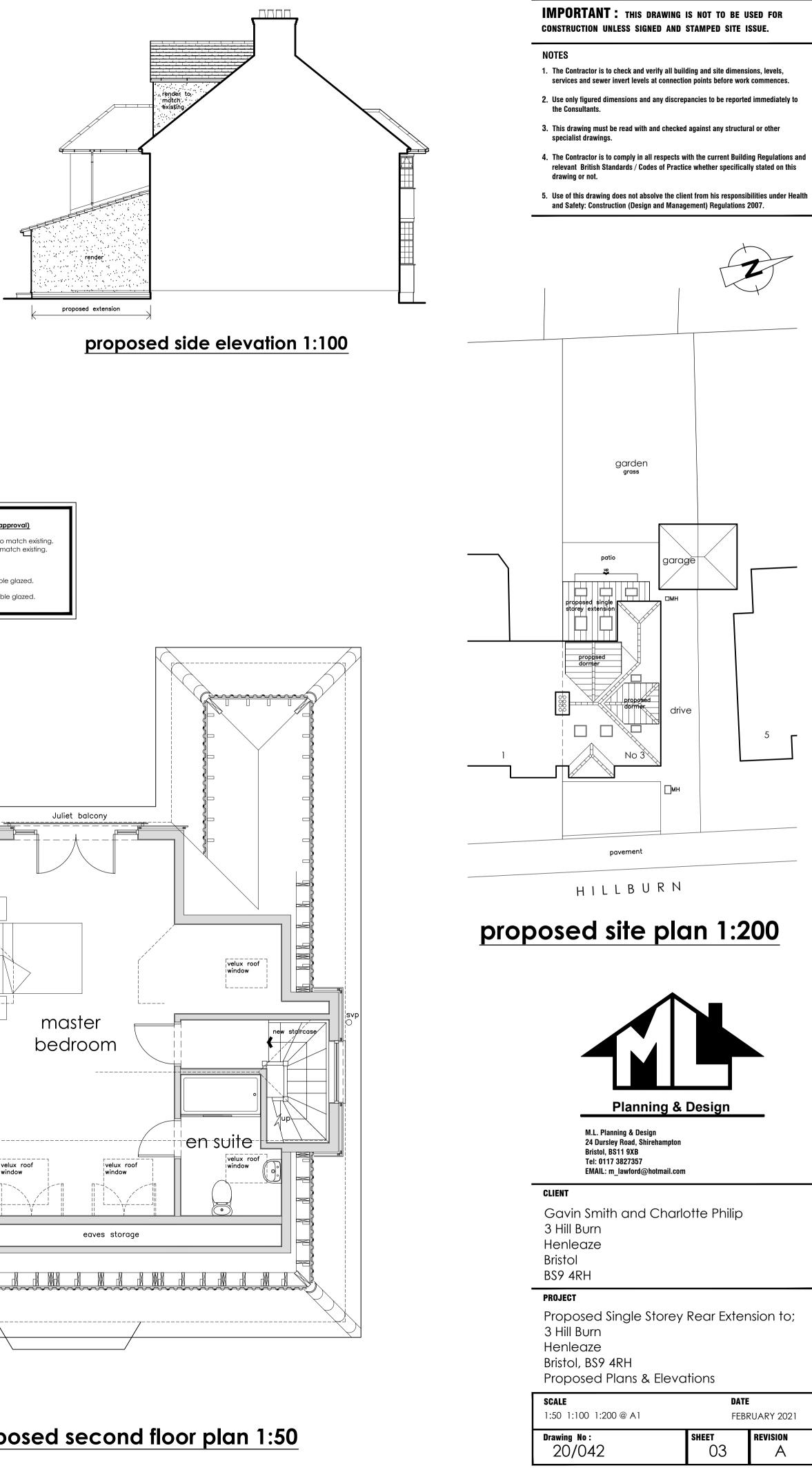


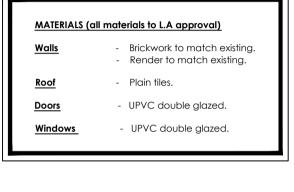
proposed side elevation 1:100

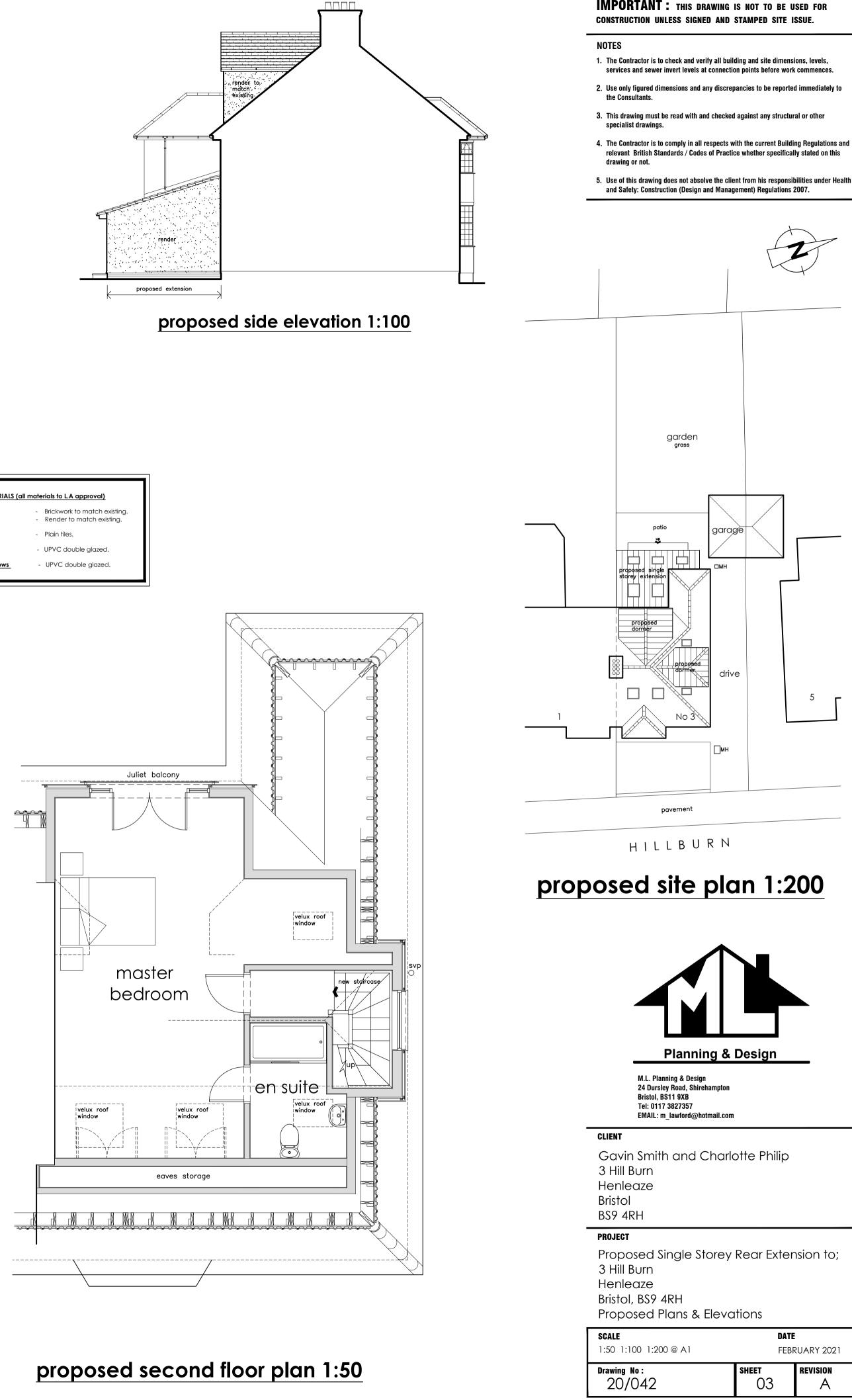




proposed rear elevation 1:100







This drawing is copyright © of M. L. Planning & Design and must not be reproduced in whole or in part without written permission.