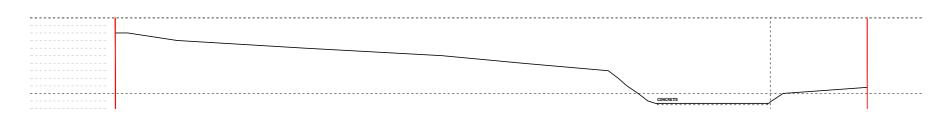
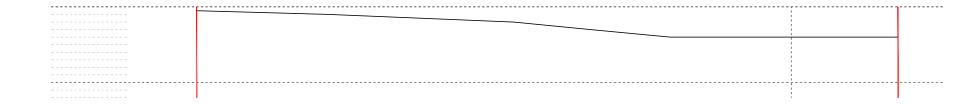


SECTION A-A 1:250



SECTION B-B 1:250



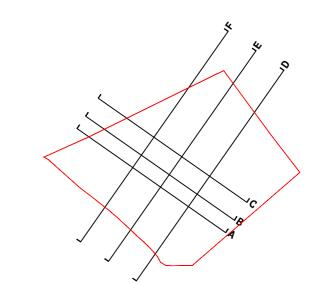


Μ В В Μ










TOPOGRAPHICAL SURVEY CARRIED OUT BY MALCOLM HUGHES CHARTERED SURVEYORS ISSUED 23/10/2020

ALL LEVELS NOTED SUBJECT TO VARIATION ON SITE

NOTE:



SECTION F-F 1:250

AR/MB Drawing N0. L[EX]250

Drawing Name SITE SECTIONS AS EXISTING