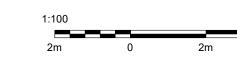
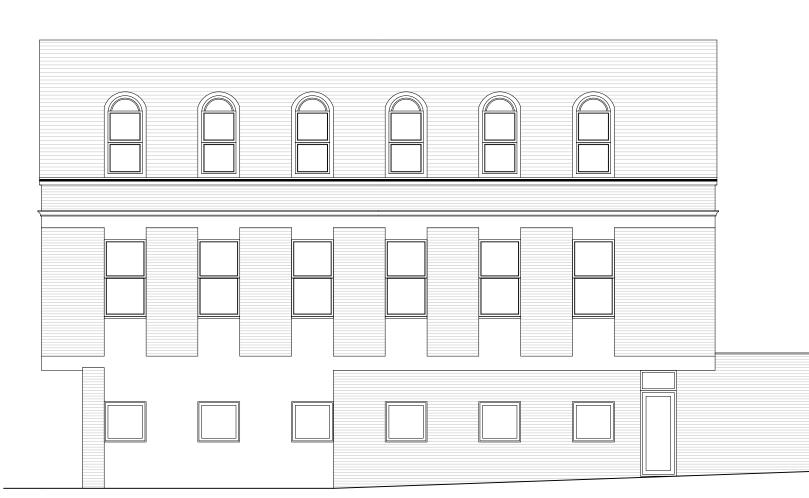
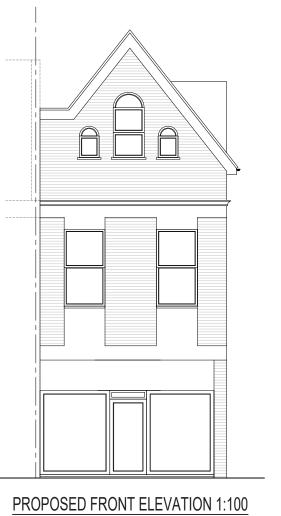
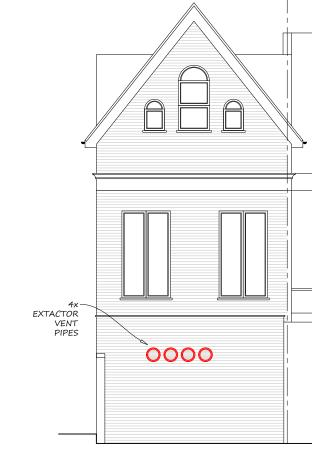
PROPOSED SIDE ELEVATION 1:100













PLANNING NO RESS LOSSEE ARISING, SPECIAL SPECIAL PULL CLENT USER (A. 1. ALL I AND LEVEL ONLY AND SITE BEFO ALL DESIGNER, ANY DISC DESIGNER, PARTAS, PARTAS, PARTAS, SIEVEN DESIGNER, SURV BEEN TAK MEASURER MURAT CE BUILD BUILD BUILD	SOLUTIO SOLUTIO SONSIBILIT S, CLAIMS FROM TH CATION INTS UNL CATION INTS UNL CATION AND ANY PPOINTEI THE FOLL BOUNDAR LS ARE F MUST B RE CONST CONSTRUCT JO NOT THE PUR TOTHE CONSTRUCT JO NOT THE PUR TOTA AND ANY AND ANY AND ANY AND ANY ANY ANY ANY ANY ANY ANY ANY	TY FOR C S HOWSOE DRA AND REL ESS THEI CS WITH AUTHOR OB BUILDEE S HOWSOE S ARE TO ESS, DIME S ARE TO PLANNEF SCALE. POSE OF CTION WEN DIME SCALE. POSE OF CR TON ND REPORT S INFORM THE DESS MATION IS S TO ND REPORT S INFORM FINFORM TI- FOR PLC FOR PLC FOR PLC FOR PLC	ACCEPT SOSTS, VER WINGS ATED STTHE SZED OF INSIONS ATED R) OF INSIONS ANCE ED ON I AND O BE 2 VINSIONS NT RT ANY SONS HAS ED ON I AND O BE SZED NT NT HAS ED TO ATION SOMET.
			DB NO PEG S117
÷	Ļ		9-

реолест 52 High	Rickmar	WD3 1A

DOCUMENT DATE 25 APRIL 2021

DOCUMENT PHASE PLANNING

SCALE AS NOTED AT A3 PAGE SIZE

Rev Date Remark A 24.04.21 As per Client Comment

Proposed Elevations



10m