

SITE LOCATION PLAN

SCALE: 1:1250

Ordnance Survey, (c) Crown Copyright 2021. All rights reserved. Licence number 100022432





206A RANDOLPH AVENUE, W9

COPYRIGHT AND LIABILITY NOTES:

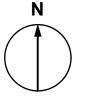
The design and drawings remain the property of Peek Architecture + Design. The client for this project will be licensed to use this design and documents on this site only upon full payment of architectural fees. This license is non-transferable. The design and drawings shall not be reproduced, up-loaded to the internet or traced without the permission of Peek Architecture + Design.

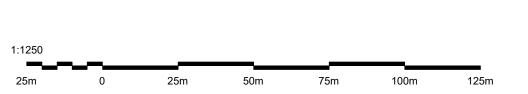
This drawing has been prepared from a survey drawing from Peek Architecture and Design Ltd commissioned by the client. It is VERY IMPORTANT that all dimensions are checked carefully before any vice commences or any materials are ordered. If any discrepencies are noticed between this drawing and any other contact document then please contact Peek Architecture + Design immediately.


DO NOT SCALE USE FIGURED DIMENSIONS ONLY All dimensions to be verified on site prior to the commencement of any work or the production of any shop drawing.

This drawing to be read in conjunction with all related Architect's and Engineer's drawings and any other relevant information.

GENERAL NOTES:







206A RANDOLPH AVENUE, W9

SITE LOCATION PLAN

P1003 EX00

MAR 2021 MS Architecture

+ Design Ltd Address: 12-13 Poland Street, London, W1F 8QB tecture.co.uk | Email:georgina@peekarchitecture.co.uk | Tel:0207 734 3094

SCALE @ SIZE:

1:1250 @ A3