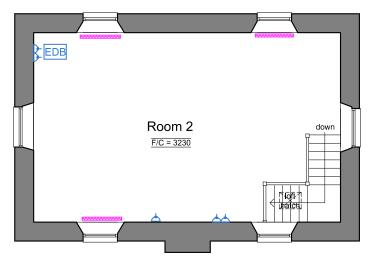
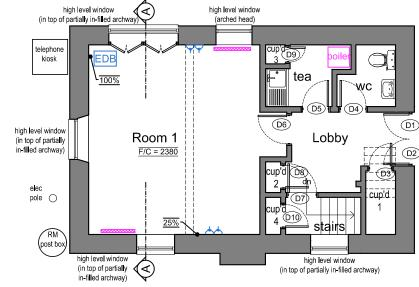


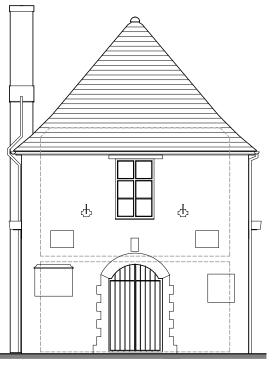
South Elevation - as Existing
Scale 1:100 at A3



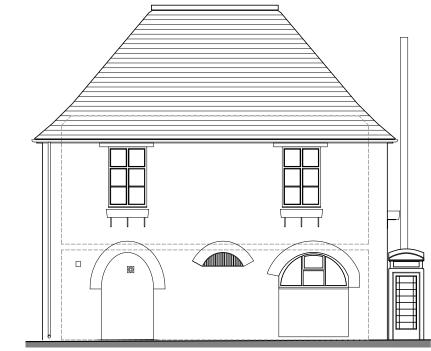
First Floor Plan - as Existing
Scale 1:100 at A3



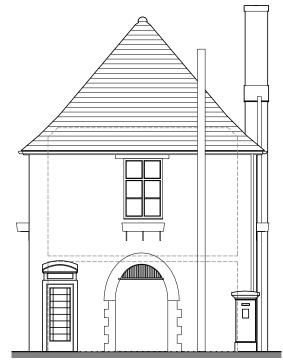
Ground Floor Plan - as Existing
Scale 1:100 at A3



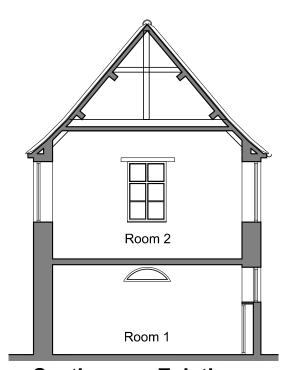
East Elevation - as Existing
Scale 1:100 at A3



North Elevation - as Existing
Scale 1:100 at A3



West Elevation - as Existing
Scale 1:100 at A3



Section - as Existing
Scale 1:100 at A3






		-
Site Address:		Description:
Nartholomew Building		SURVEY OF EXISTING
The Square		Floor Plans
Eynsham		Elevations
OX29 4HW		Section
Drawing Number: SURV-001		
Date:	01-07-2019	Scale: 1:100 @ A3
Status:	SUF	RVEY
AutoCAD R	Reference: 2019-07-01 PL	AN Eynsham The Square Barthol'w Bldg.dwg

PRIOR TO THE COMMENCEMENT OF ANY WORKS, THE BUILDER IS TO CHECK AND/OR DETERMINE ALL CONSTRUCTION DETAILS, INCLUDING CHECKING EXISTING SITE LEVELS AND DIMENSIONS. THE DRAWING IS TO BE READ IN CONJUNCTION WITH ALL OTHER PROJECT DRAWINGS, CONSTRUCTION NOTES AND/OR PROJECT SPECIFICATION. ALL DISCREPANCIES SHOULD BE REPORTED IMMEDIATELY.

Details

Rev. Date



THIS DRAWING IS THE COPYRIGHT OF LEYS LONGDEN & CO. AND MUST NOT BE USED IN CONJUNCTION WITH ANY OTHER PROJECT WITHOUT LEYS LONGDEN & CO. WRITTEN CONSENT