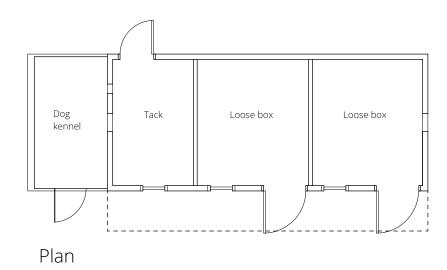
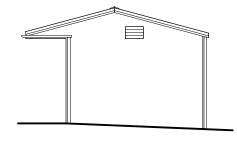


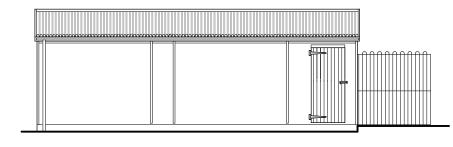
East (Front) Elevation



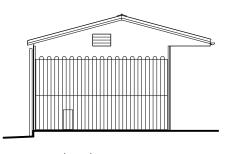
Stables Plan and Elevations as existing



North Elevation



West Elevation



South Elevation



Youngs Yard, Churchfields, Twyford, Winchester SO21 1NN

T: 01962 715770
E: info@southernplanning.co.uk
W: www.southernplanning.co.uk

CLIENT: Mr and Mrs Walters

PROJECT: Kennets Beech
Beauworth
Alresford SO24 0NZ

DRAWING: Stables
Plan and Elevations
as existing

ons DA

 SCALE:
 1:100 @ A3
 REV:

 DATE:
 Feb 2021

 DWG NO.:
 SDNP-WIN-AD-348.04
 REV: .

REV: DATE: AMENDMENTS:

© Crown copyright 2021 OS Licence No. 100028555

0 2 4 6 8 10

Scale in Metres. (1:100 @ A3)

The copyright of this drawing remains with Southern Planning Practice Ltd. and may not be reproduced in any form without prior written consent. This drawing is intended for planning burposes only, not for construction. Adjacent Properties and Boundaries are shown for illustrative purposes only and have not been surveyed unless otherwise stated. All areas shown are approximate and should be verified before forming the basis of a decision. Do not scale the drawings other than for planning application purposes. All dimensions must be checked by the contractor before commencing, sub-structures and all work below ground level is shown provisionally. Inspection of ground condition is essential prior to work commencing. Reassessment is essential when the ground conditions dictate, and re-design may be necessary in the light of soil conditions found. The responsibility for establishing the soil and sub-soil conditions rests with the contractor.