
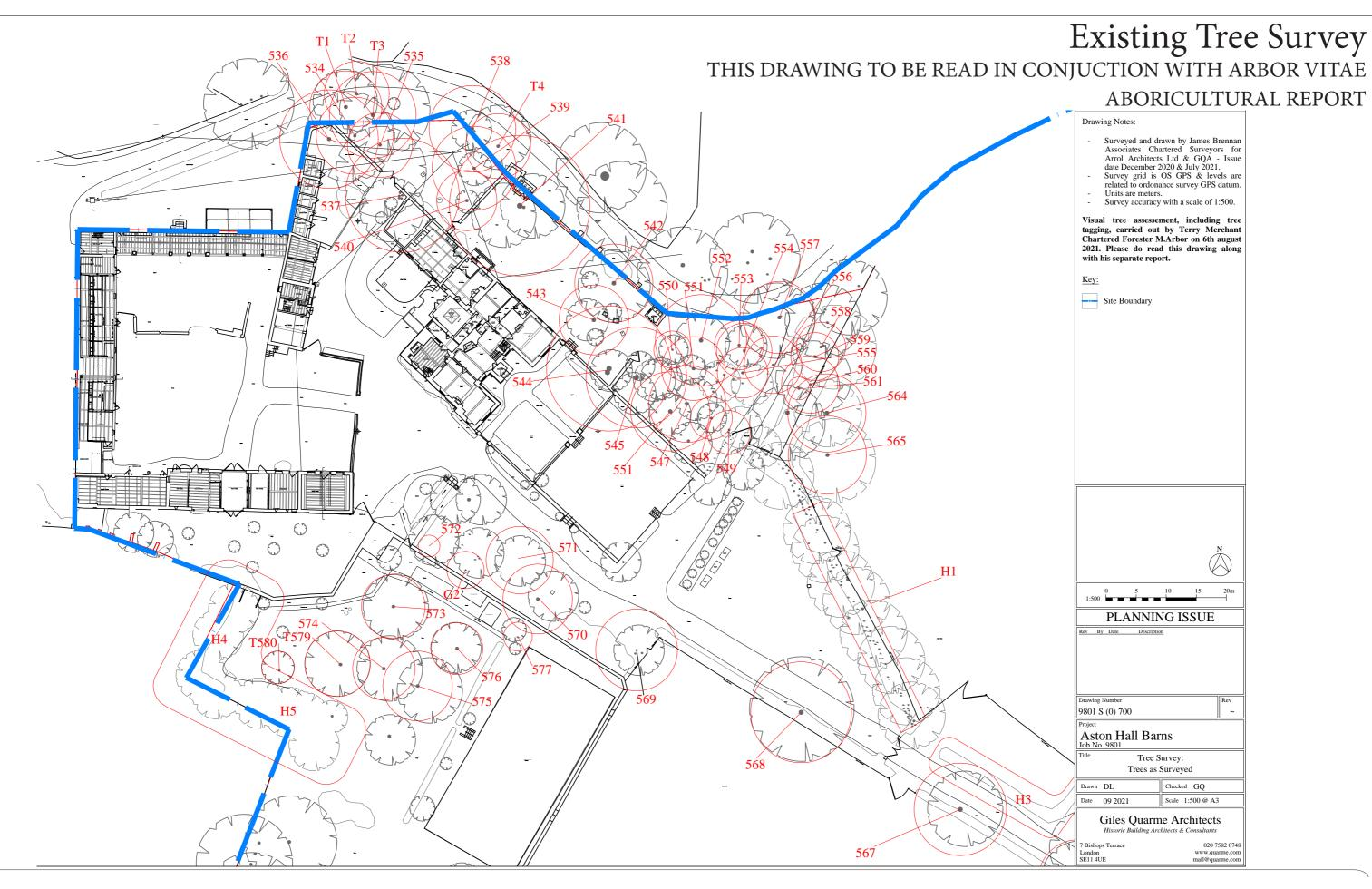
#### CHAPTER 03 - TREE IMPACT ASSESSMENT AND NEW ACCESS ROAD


Giles Quarme Architects

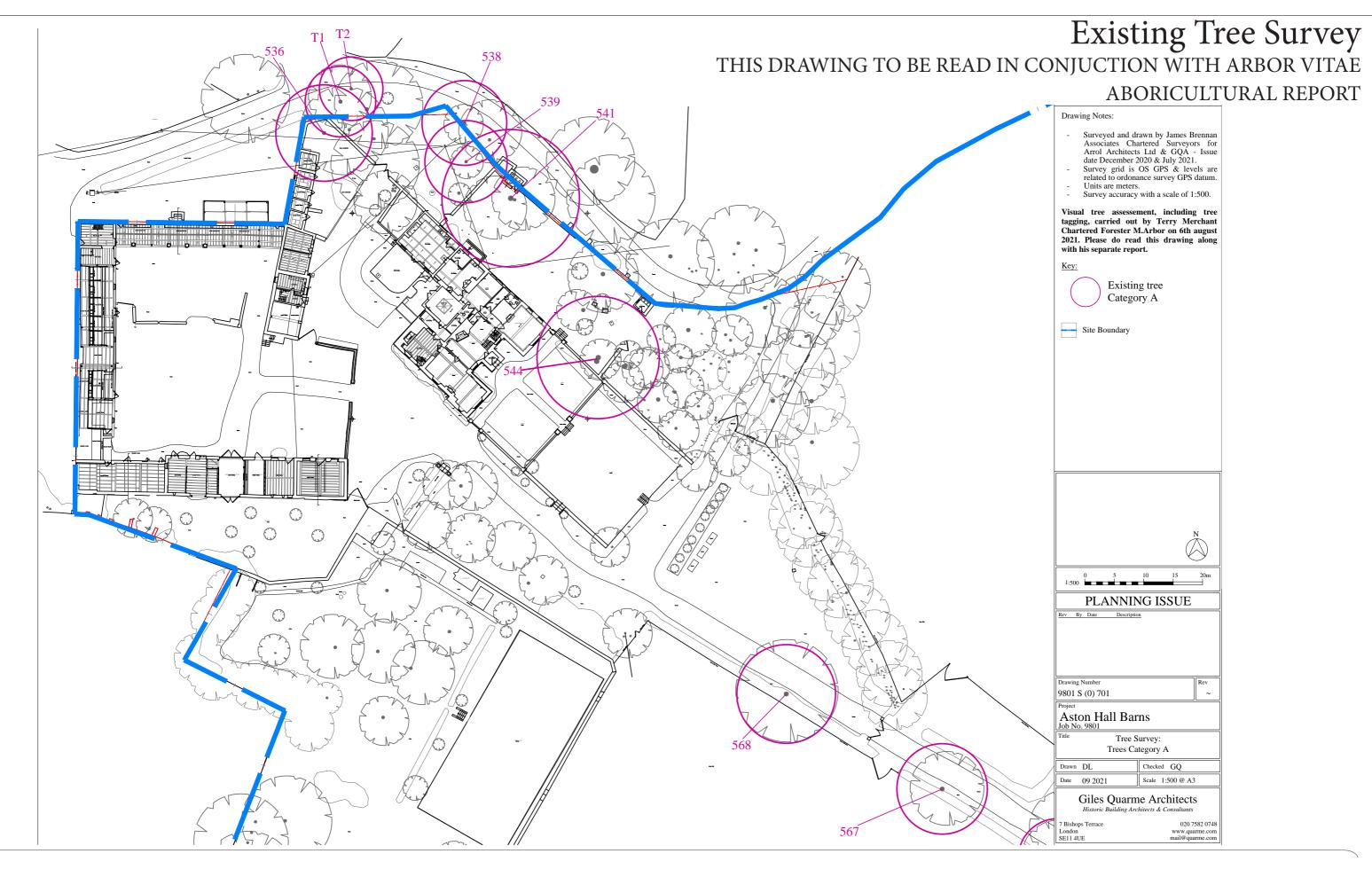
Giles Quarme Architects
7 Bishops Terrace
London
SE11 4UE


T: +44 (0) 20 7582 0748
E: mail@quarme.com
W: www.quarme.com

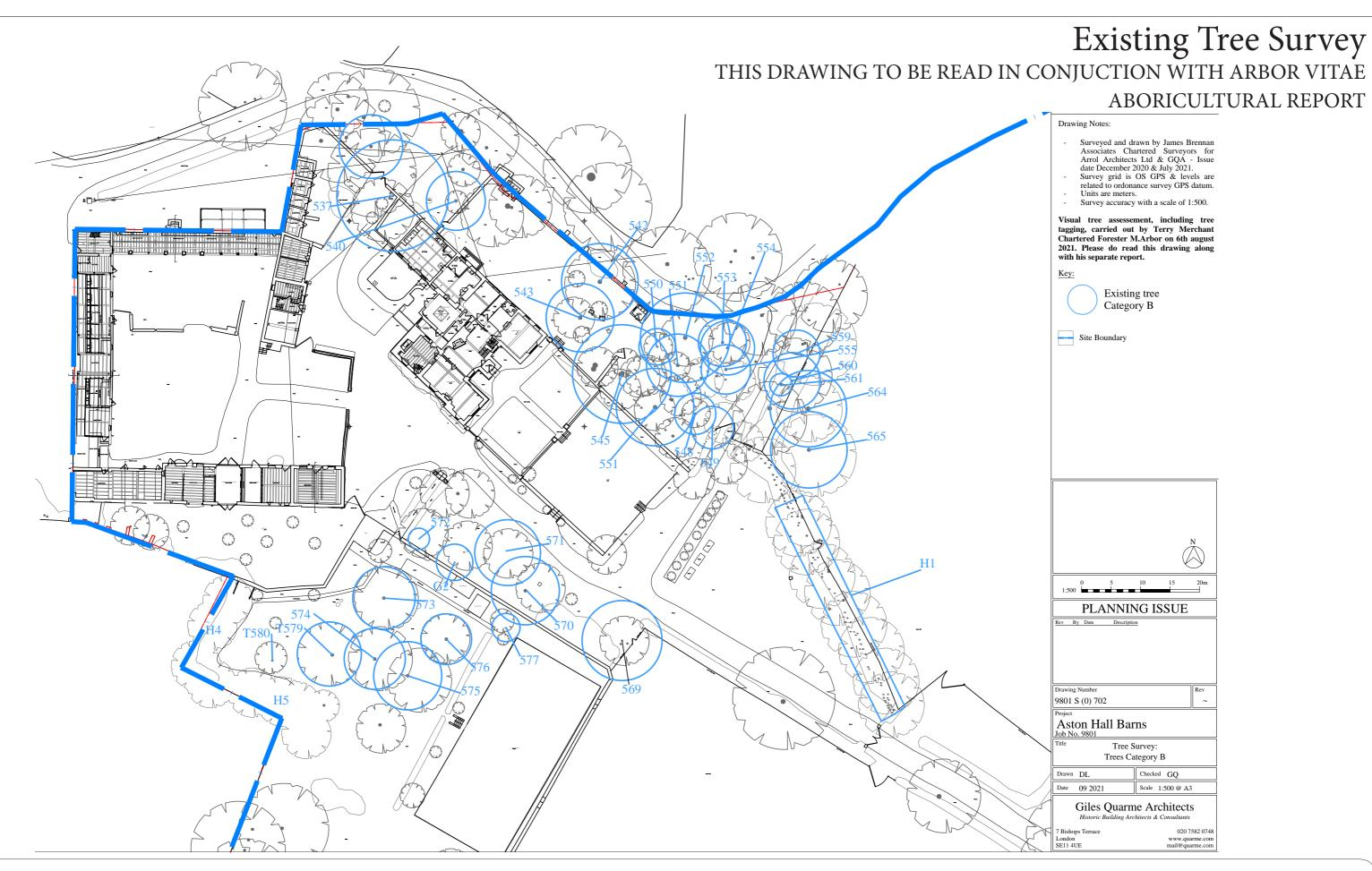





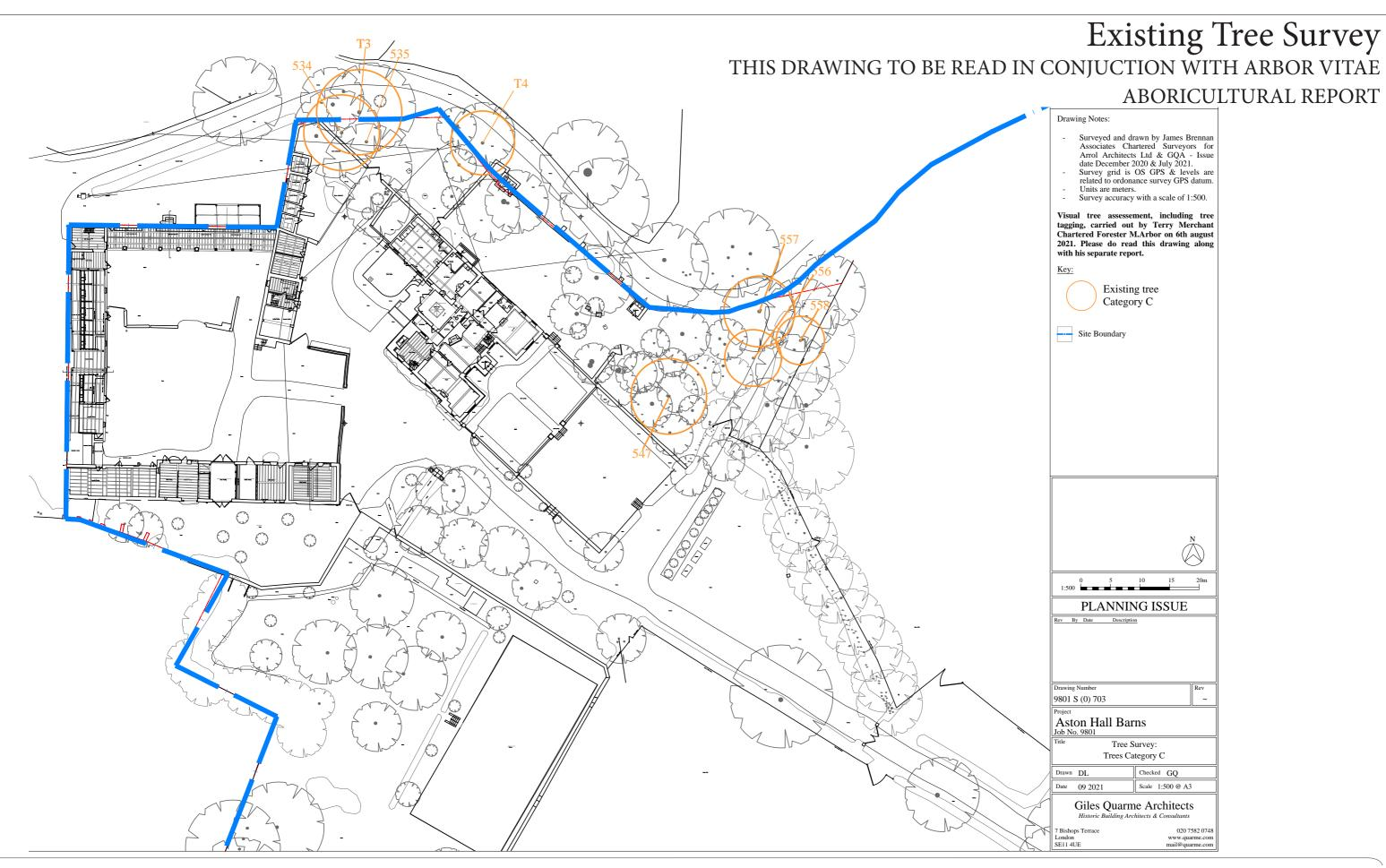


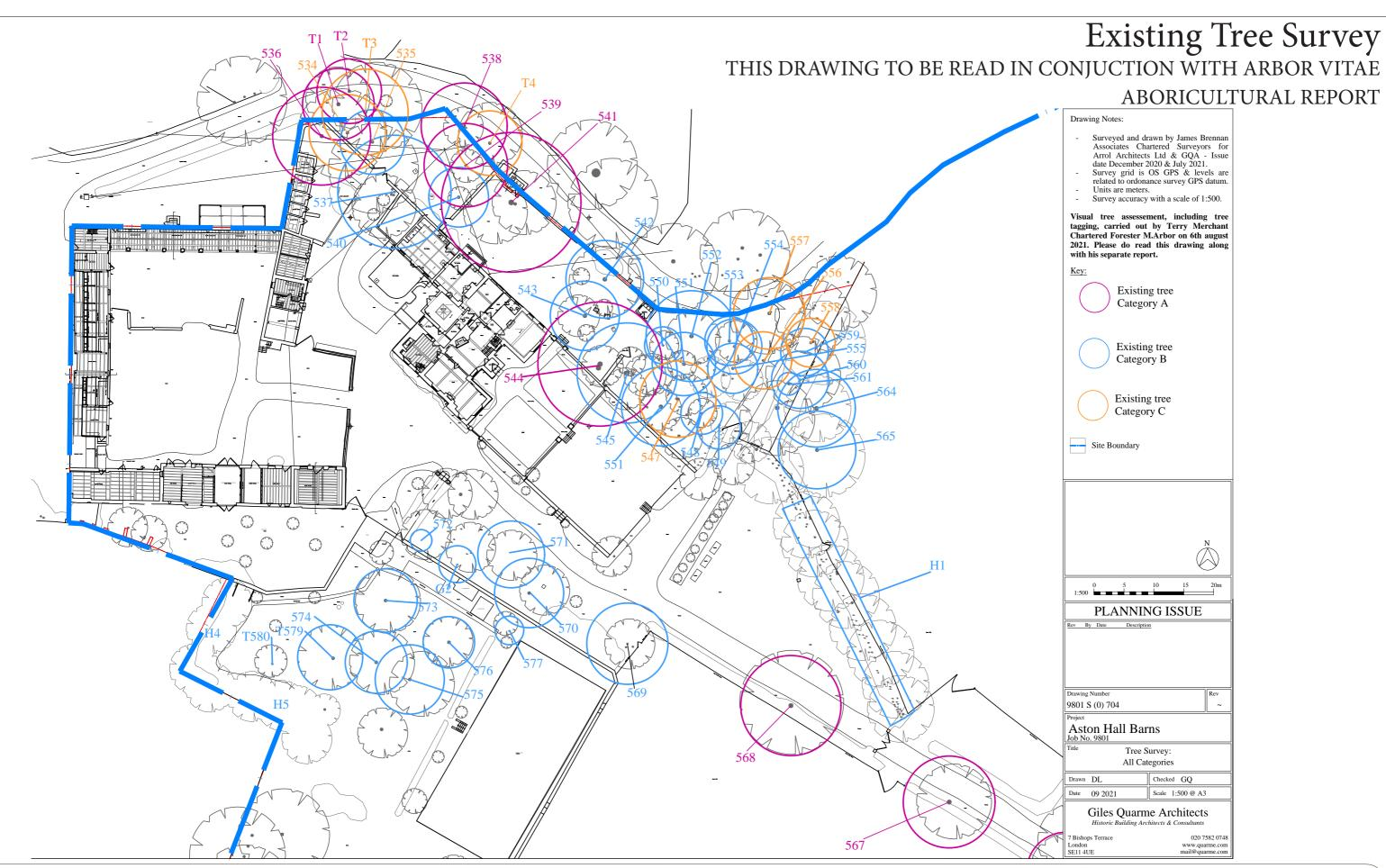





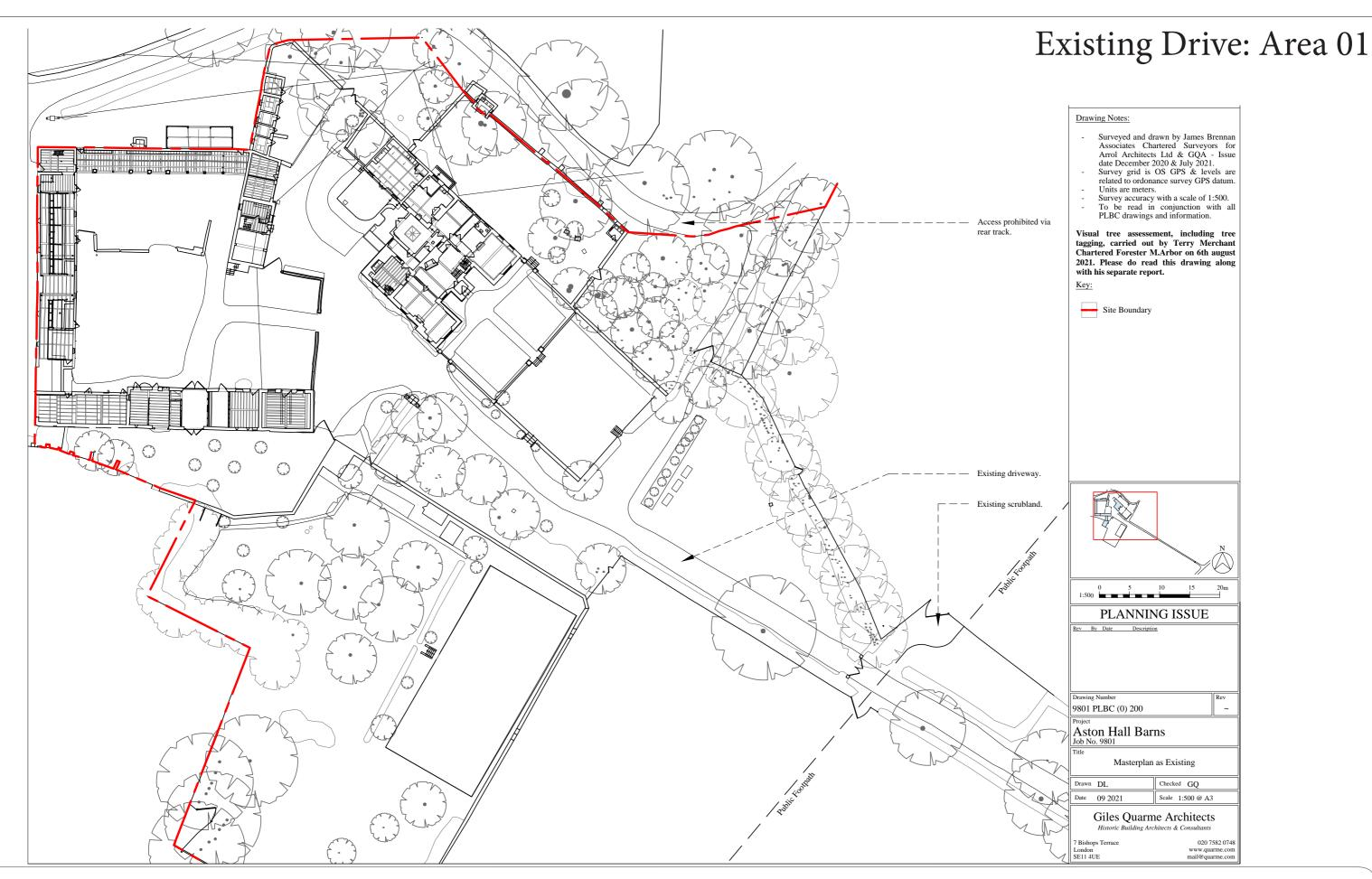







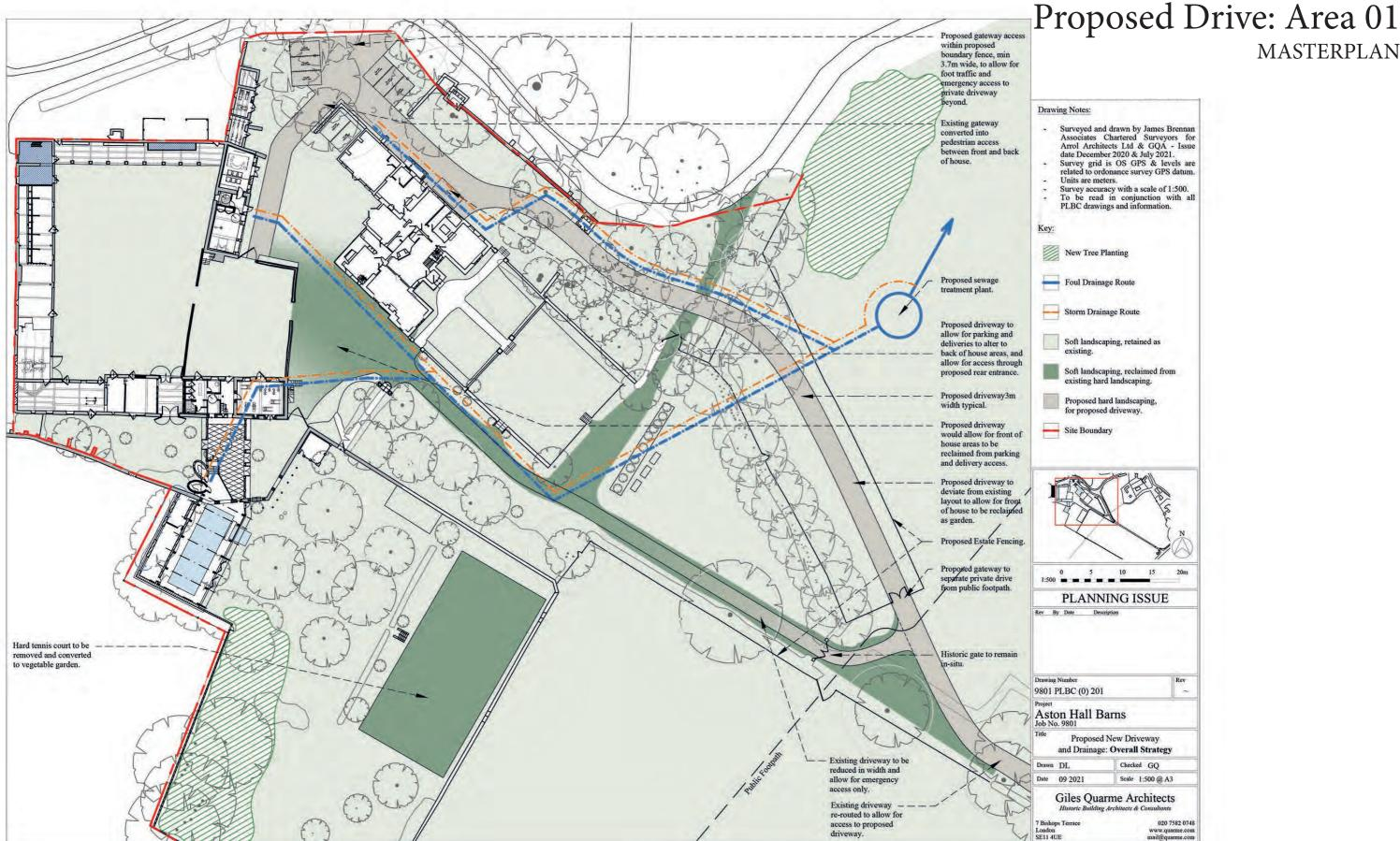




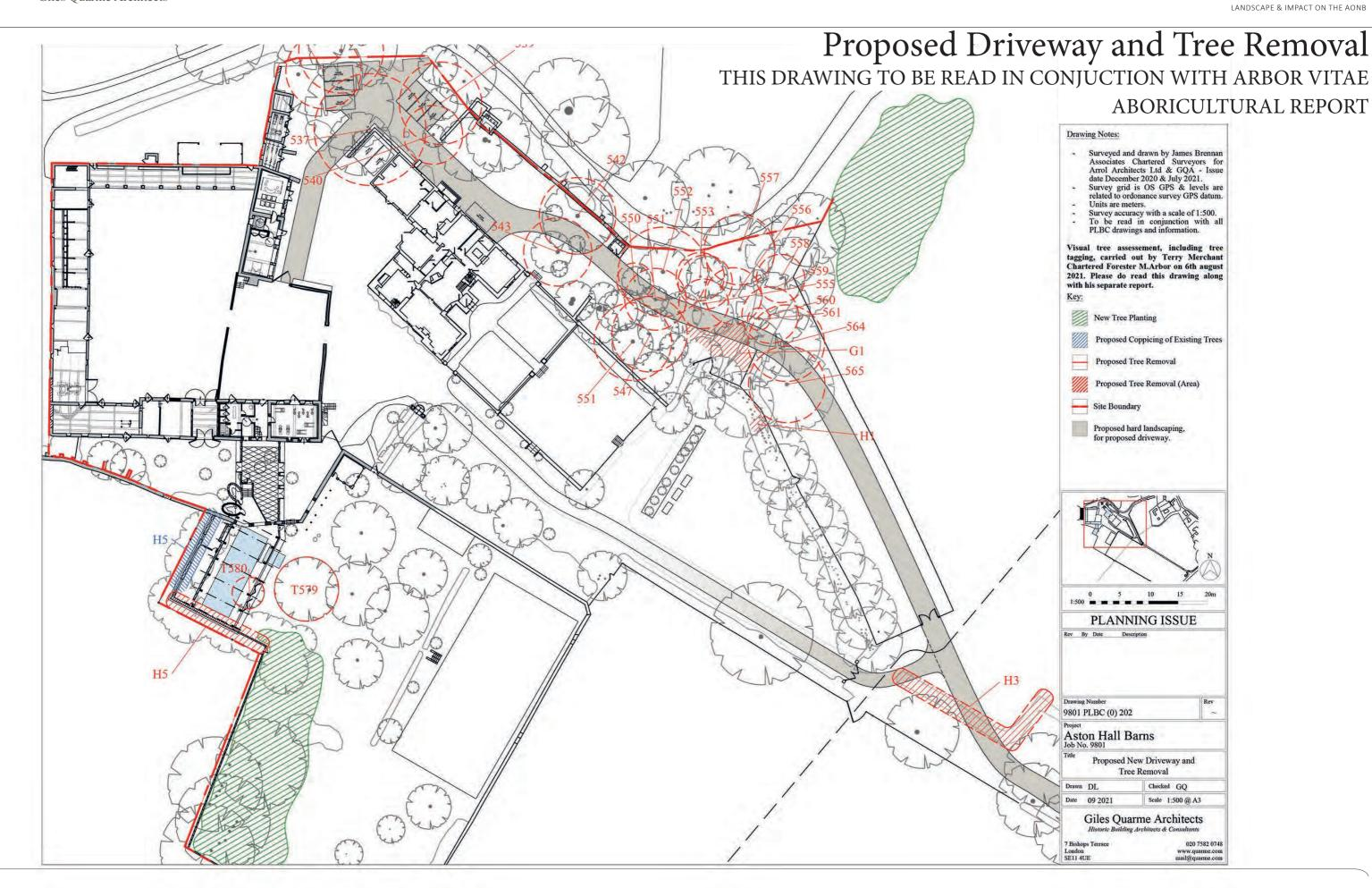





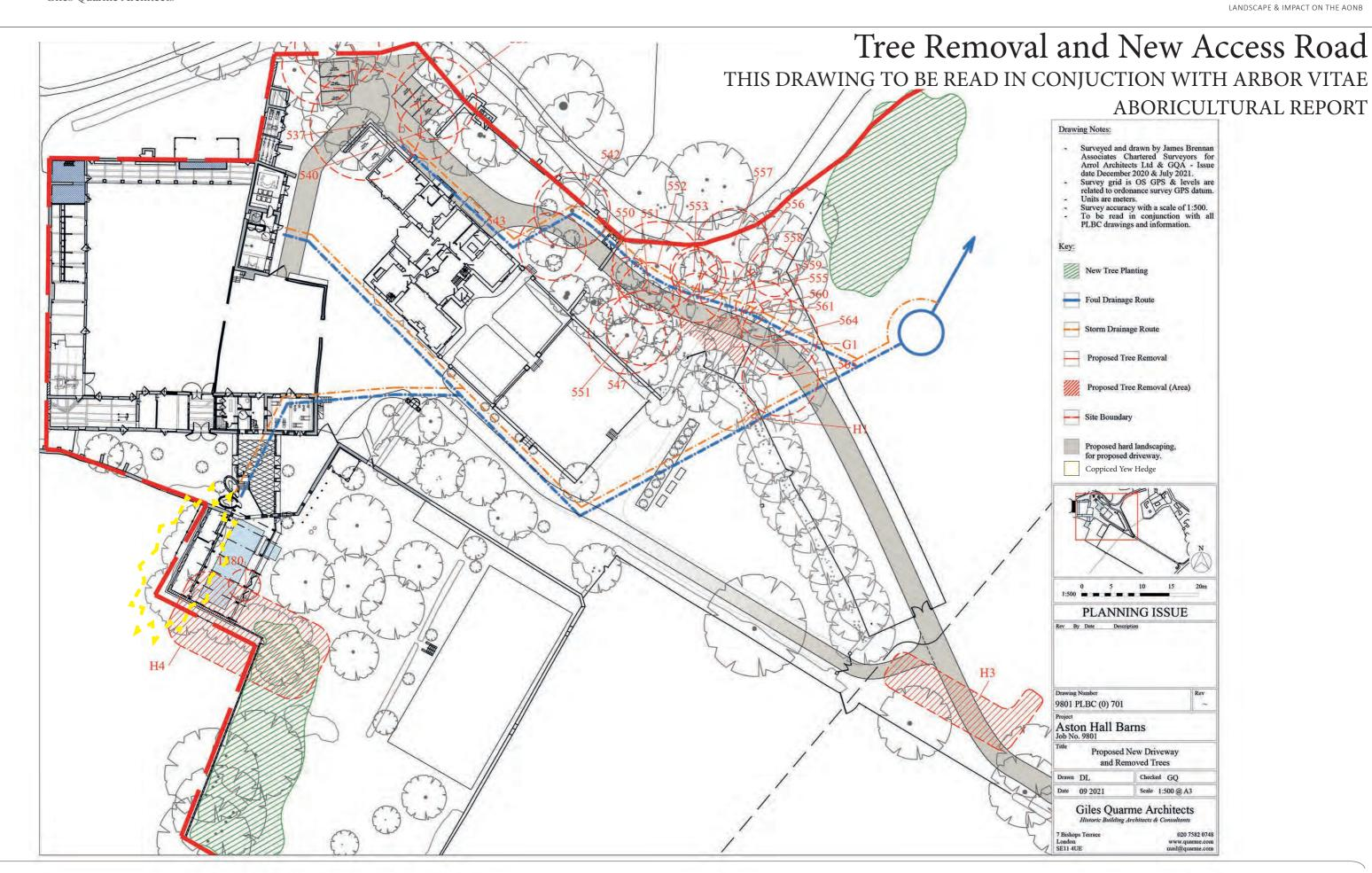
**MASTERPLAN** 



LANDSCAPE & IMPACT ON THE AONB







### Appendix A - PHOTOGRAPHIC SURVEY

#### Giles Quarme Architects

Giles Quarme Architect
7 Bishops Terrace
London
SF11 4UF

T: +44 (0) 20 7582 0748
E: mail@quarme.com
W: www.quarme.com

## Photographic Survey COURTYARD

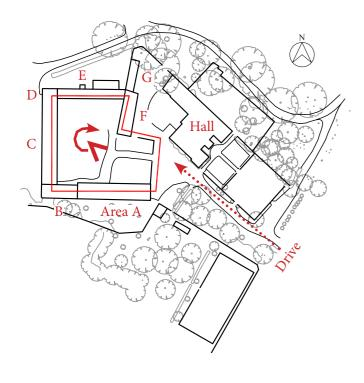




Photo 1. SOUTH: BARN 'A'



Photo 5. WEST: BARN 'C'



Photo 9. NORTH-EAST: OPEN BARN 'E' & COACH HOUSE 'F'



Photo 2. SOUTH: BARN 'A'



Photo 6. NORTH-WEST: BARN 'C' & 'D' & OPEN BARN 'E'



Photo 10. NORTH-EAST: OPEN BARN 'E', COACH HOUSE 'F' AND MAIN HALL ON THE EAST



Photo 3. SOUTH-WEST: BARN 'B' & 'C'



Photo 7. NORTH-WEST: BARN 'C' & 'D' & OPEN BARN 'E'



Photo 11. EAST: EAST WALL & ACCESS FACING MAIN HALL



Photo 4. WEST: BARN 'C'



Photo 8. NORTH: OPEN BARN 'E'



Photo 12. EAST: EAST SIDE OF COURTYARD FACING MAIN HALL



Photo 13. COURTYARD: NORTH ACCESS NEXT TO COACH HOUSE



Photo 14. COURTYARD: EAST ACCESS FACING MAIN DRIVE & HALL



Photo 15. COURTYARD: EAST ACCESS FACING MAIN DRIVE & HALL

### Photographic Survey SOUTH GARDEN

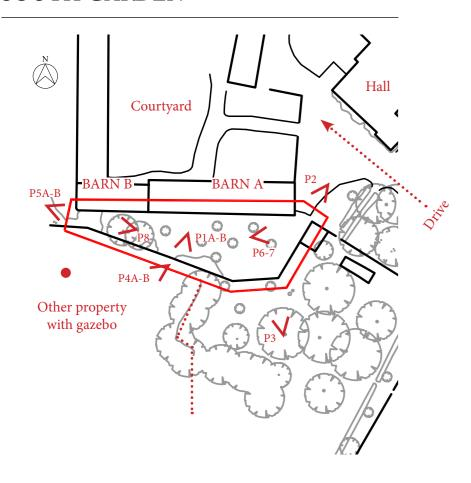




Photo 1A. GARDEN WALL TO THE SOUTH



Photo 4A. WALLED-GARDEN & GAZEBO (OTHER PROPERTY) VISIBLE THROUGH SOUTH WALL



Photo 1B. GARDEN WALL TO THE SOUTH



Photo 4B. WALLED-GARDEN & GAZEBO (OTHER PROPERTY) VISIBLE THROUGH SOUTH WALL



Photo 2. EAST ACCESS BETWEEN BARN 'A' & WALLED GARDEN



Photo 5A. BARN 'B' - SOUTH-WEST END



Photo 3. BARN 'A' & GARDEN WALL LOOKING FROM WALLED GARDEN



Photo 5B. GARDEN WALL TO WEST END PARTIALLY COLLAPSED (OTHER PROPERTY)



Photo 7. SOUTH GARDEN - EAST SIDE



Photo 8. SOUTH GARDEN - WEST SIDE



Photo 6. BARN 'A' - SOUTH-EAST END

# Photographic Survey WALLED GARDEN



Photo 1A. POTTING SHED



Photo 2. GREENGOUSES



Photo 1B. POTTING SHED - INTERIOR



WALLED GARDEN



Photo 3B. TENNIS LOOKING FROM WALLED GARDEN



Photo 4. TENNIS LOOKING FROM DRIVE AND EAST FIELD




Photo 5. VIEW TOWARDS THE HILLS ON THE EAST

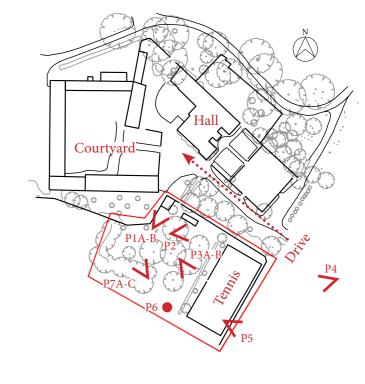






Photo 7A. NORTH-WEST SIDE OVERLOOKING BARN 'A'



Photo 7B. NORTH-WEST SIDE OVERLOOKING BARN 'A'

Photo 7C. NORTH-WEST SIDE OVERLOOKING BARN 'A'

LANDSCAPE & IMPACT ON THE AONB

### Photographic Survey

#### AREA BETWEEN HOUSE & OUTBUILDINGS

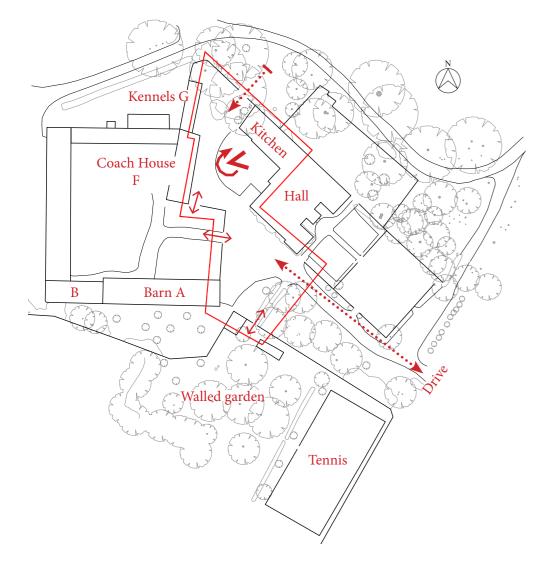




Photo 1. HOUSE KITCHEN & PATIO



Photo 2. HOUSE WEST SIDE



Photo 3. HOUSE WEST SIDE & COURTYARD TO THE WEST



Photo 4. AREA IN BETWEEN HALL, COURTYARD & COACH HOUSE



Photo 5. MAIN DRIVE LOOKING SOUTH-EAST



Photo 6. ACCESS TO WALLED-GARDEN ON THE SOUTH



Photo 7. AREA IN BETWEEN HALL, COURTYARD & WALLED-GARDEN CURRENTLY USED AS PARKING



Photo 8. AREA IN BETWEEN HALL & COURTYARD CURRENTLY USED AS PARKING



Photo 9. COACH HOUSE



Photo 10. COACH HOUSE & KENNELS



Photo 11. DOG KENNELS



Photo 12. BACK OF HOUSE GATE TO THE NORTH NEXT TO KENNELS



Photo 13. AREA IN BETWEEN NORTH GATE & KITCHEN

# Photographic Survey MAIN DRIVE & BACK OF HOUSE TO NORTH SIDE



Photo 1. NORTH-EAST FIELD



Photo 2. MAIN GATE



Photo 9. HOUSE KITCHEN & PATIO



Photo 10. HOUSE KITCHEN & PATIO



Photo 3. FORMAL GARDEN



Photo 4. AREA BETWEEN WALLED GARDEN & HOUSE ALONG DRIVE



Photo 11. HOUSE KITCHEN & PATIO



Photo 12. HOUSE KITCHEN & PATIO



Photo 5. SOUTH-EAST END OF Photo 5. SOUTH-EAST END OF FORMAL GARDEN FORMAL GARDEN



Photo 13. HOUSE KITCHEN & PATIO



Photo 14. HOUSE KITCHEN & PATIO



Photo 7. ACCESS TO BACK OF HOUSE AREA COMING FROM SOUTH-EAST



Photo 8. BACK OF HOUSE AREA



Photo 15. HOUSE KITCHEN & PATIO



Photo 16. HOUSE KITCHEN & PATIO

