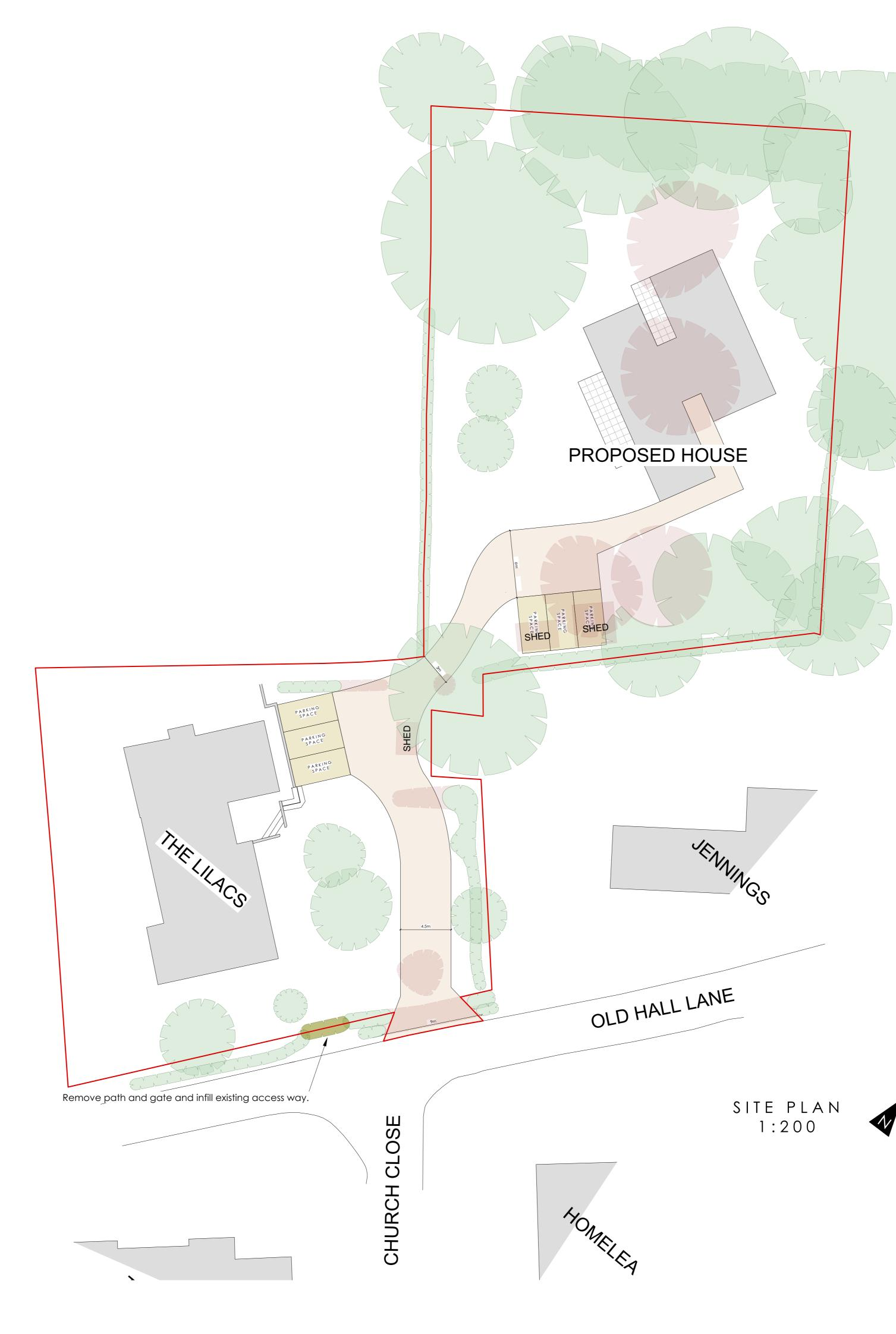

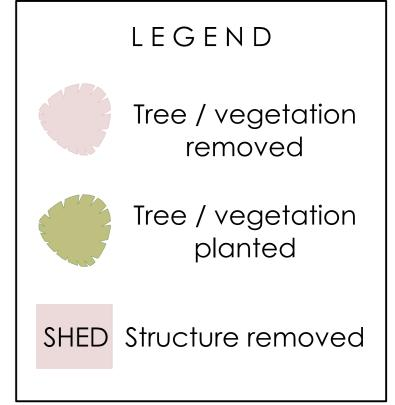


Produced on 28 May 2021 from the Ordnance Survey National Geographic Database and incorporating surveyed revision available at this date. This map shows the area bounded by 585026 266905,585226 266905,585226 267105,585026 267105,585026 266905. Reproduction in whole or part is prohibited without the prior permission of Ordnance Survey. Crown copyright 2021. Supplied by copla Itd trading as UKPlanningMaps.com a licensed Ordnance Survey partner (100054135). Data licence expires 28 May 2022. Unique plan reference: v4d/638244/864987







ThurlowArchitectsthe studio 61 hardwick lane bury st edmunds suffolk, ip33 2rbRIBA W Chartered Practicet: 01284 706805info@thurlowarchitects.co.uk www.thurlowarchitects.co.uk					
client: Dr and Mrs King					
project: The Lilacs Fornham St Martin, Bury St Edmunds IP31 1SS drawing title: Proposed Site and Location Plans					
project no: 7427	dwg no: 200	rev:	drawn: JPL	scale: As St	^{date:} May 21
drawing status: Planning					