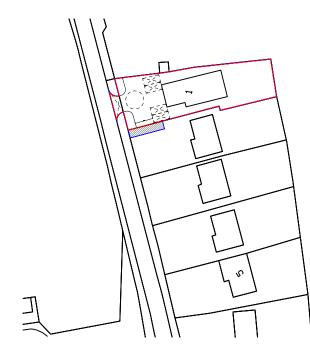



Roebuck

Bungalows



1:1250 Existing Site Plan

1:500 Existing Site Plan



SCALE 1:1250 (METRES) 20



This scheme is subject to Town Planning and all other necessary consents. Dimensions, areas and levels where given are only approximate and subje site survey. All dimensions are to be checked on site, do not scale.

This drawing is to be read in conjunction with all relevant consultants' and/or specialists' drawings / documents and any discrepancies or variations are to be notified to TAB Architecture before the affected work commences.


All queries relating to design of foundations, floor slabs and any structural elements are to be referred to the structural engineering consultant for resolution. All fassibility studies are subject to full site survey. The workmanship of all relevant trades and building operations shall comply the recommendations of British Standard (BS) 8000-1989 parts 1-15 inclusiv s shall comply

This drawing and all the information shown is the property of TAB Architecture Ltc and shall not be copied in whole, or in part, or used for any other purpose without written permission of the company.

All design and construction is to be in accordance with the Cons and Management Regulations 2007. tion, Desigr

All Existing buildings remain unsurveyed

Ordnance Survey, (c) Crown Copyright 2016. All rights reserved. Lice 100022432



Roebuck Bungalows

> TAB Architecture Ltd 41E Forehill, Ely, Cambridgeshire, CB7 4AA email: info@tabarchitecture.co.uk tel: 01638 505365

Rev	Date	Description
Client		

Mr Huang

Project Name

1 Roebuck, Eriswell

Drawing Title

Existing Site Plan

\Box
[7]