44 The Strand Flood Risk Assessment May 2022





Quality Management

Project 44 The Strand Flood Risk Assessment	
Location	44 The Strand, Ipswich, IP2 8NL
Reference	LE2022215FRA

Revision History

Rev	Date	Issue / Purpose/ Comment	Prepared
R01	May 2022	Final	ZY

Please note:

This report has been prepared for the exclusive use of the commissioning party and may not be reproduced without prior written permission from Liska Environmental Ltd. By making use of this document the original recipient acknowledges and accepts that Liska Environmental shall have no liability whatsoever in contract tort or otherwise to any party and shall indemnify and hold harmless Liska Environmental against any claims by any party in connection with this document. All intellectual property rights are reserved by Liska Environmental and any licence may be revoked at any time upon notice.

Contact Us:

Liska Environmental Ltd Tel: 07449 043037 Email: <u>info@liskaltd.co.uk</u> <u>www.liskaltd.co.uk</u>



Contents

Exe	ecutive Summary	4
1.2	Introduction Requirement Report Objectives Limitations	5 5 5 5
	Sources of Information	5
2.2	Policy and Guidance Flood and Water Management Act, 2010 National Planning Policy Framework (NPPF), July 2018	6 6 7
3. 3.1 3.2 3.3 3.4 3.5 3.6 3.7	Development Site Planning Considerations Location Proposed Development Local Geology Hydrogeology Flood Zone Vulnerability Classification Sequential Test and Exception Test Existing Flood Risk Management Infrastructure	8 8 8 8 9 9 10 11
4.3 4.4 4.5 4.6	Sources of Flooding – Actual Flood Risk Fluvial/Tidal Flood Risk Flood Risk from Land, Surface Water and Sewers Groundwater Flood Risk Flood Risk from Artificial Sources Residual Flood Risk Summary of flood risk	12 12 12 13 13 13
5.2 5.3 5.5	Flood Risk Management Principles of Flood Risk Management Flood Resilient Measures Finished Floor Level (FFL) Safe Access/Egress Arrangements	15 15 15 15 16
6	Conclusions & Recommendations	18

Appendices

Appendix A Existing Site and Proposed Plans Appendix B Environment Agency Flood Map for Planning



Executive Summary

Site Name	44 The Strand Flood Risk Assessment	
Location	44 The Strand, Ipswich, IP2 8NL	
Grid Reference	616424, 241526	
Area (ha)	Approximately 0.05ha	
EA Flood Zone Classification	Flood Zone 3	
Current Site Use	Residential	
Description of proposed development	Erection of a single storey side extension and construction of the first floor above the existing bungalow	
Vulnerability Classification	Residential – 'More Vulnerable'	
Summary of Pre-development Risks	 Fluvial/Tidal Flood Risk: Low Risk Flood Risk from Land, Surface Water and Sewers: Low Risk Groundwater Flood Risk: Low Risk Flood Risk from Artificial Sources: Low Risk Residual Flood Risk: High Risk 	



1. Introduction

1.1 Requirement

1.1.1 Liska Environmental has been commissioned by Sarah Ashbrook to undertake a desk based Flood Risk Assessment (FRA) for a development at 44 The Strand, Ipswich, IP2 8NL (Figure 3-1). It is understood by Liska Environmental that this report is to support a planning application for the erection of a single storey side extension and construction of the first floor above the existing bungalow.

1.2 Report Objectives

- 1.2.1 The contents of this FRA describe the assessment of the proposal and the implications of the proposed development on flood risk. The FRA has been prepared following guidance provided in the revised National Planning Policy Framework (July 2018) and the Planning Policy Guidance (November 2016).
- 1.2.2 The aim of this assessment is to provide the level of detail necessary to demonstrate that the potential effects of flood risk (to the proposal) have been addressed by:
 - Identifying the source and probability of flooding to the application site, including the possible effects of climate change;
 - Determining the consequences of flooding to and from the proposed development proposal and advising on the how this will be managed, if necessary; and
 - Demonstrating the flood risk issues described in this assessment are compliant with the relevant guidance.

1.3 Limitations

1.3.1 This report relies on publicly available information which Liska Environmental assumes to be correct: Liska Environmental cannot and does not verify accuracy of this data, and it is outside the scope of this commission to do so.

1.4 Sources of Information

- 1.4.1 Sources of information used during the compilation of this report include:
 - Environment Agency (EA) website 'Flood Map for Planning' [Accessed 14/05/2022];
 - British Geological Survey (BGS) website 'GeoIndex' and 'Lexicon of Named Rock Units' [Accessed 14/05/2022];
 - Department of Environment, Food, and Rural Affairs (DEFRA) website 'MAGIC Map Application' [Accessed 14/05/2022];
 - Environment Agency (EA) website 'Catchment Data Explorer' [Accessed 14/05/2022].



2. Policy and Guidance

2.1 Thames Catchment Flood Management Plan (CFMP), 2009

- 2.1.1 A Catchment Flood Management Plan (CFMP) is a high-level strategic plan prepared by the EA, which identifies long-term (50 to 100 year) policies for sustainable flood risk within a catchment.
- 2.1.2 The relevant key messages contained within the Thames Region CFMP (2009) are that:
 - Climate change will be the major cause of increased flood risk in the future; in urban
 areas and areas of narrow floodplain, flooding from heavy rainfall will be more regular
 and more severe. Surface water, sewer and fluvial flooding can occur within minutes of
 a severe rainfall event. Flooding can therefore occur at any time of the year, and there is
 very little time to provide flood warnings.
 - Development and urban regeneration provide a crucial opportunity to manage flood risk;
 the location, layout and design of development can all reduce flood risk. For example,
 the use of SuDS can help to control surface water runoff.

2.2 Flood and Water Management Act, 2010

- 2.2.1 Combined with the Flood Risk Regulations 2009 ('the Regulations'), (which enact the EU Floods Directive in the England and Wales) the Flood and Water Management Act 2010 ('the Act') places significantly greater responsibility on Local Authorities to manage and lead on local flooding issues. The Act and the Regulations together raise the requirements and targets Local Authorities need to meet, including:
 - Playing an active role leading Flood Risk Management;
 - Development of Local Flood Risk Management Strategies (LFRMS);
 - Implementing requirements of Flood and Water Management legislation;
 - Development and implementation of drainage and flooding management strategies; and
 - Responsibility for first approval, then adopting, management and maintenance of Sustainable Drainage Systems (SuDS) where they service more than one property.
- 2.2.2 The Act also clarifies three key areas that influence development:
 - Sustainable Drainage Systems (SuDS) the Act makes provision for a national standard
 to be prepared on SuDS, and developers will be required to obtain local authority approval
 for in accordance with the standards, likely with conditions. Supporting this, the Act requires
 local authorities to adopt and maintain SuDS, removing any ongoing responsibility for
 developers to maintain SuDS if they are designed and constructed robustly.
 - Flood risk management structures the Act enables the EA and local authorities to designate structures such as flood defences or embankments owned by third parties for protection if they affect flooding or coastal erosion. A developer or landowner will not be able to alter, remove or replace a designated structure or feature without first obtaining consent from the relevant authority.
 - 3. **Permitted flooding of third party land** The EA and local authorities have the power to carry out work, which may cause flooding to third party land where the works are deemed to be in the interest of nature conservation, the preservation of cultural heritage or people's enjoyment of the environment or of cultural heritage.



2.3 National Planning Policy Framework (NPPF), July 2018

- 2.3.1 In determining an approach for the assessment of flood risk for the proposal there is a need to review the policy context. The National Planning Policy Framework requires that consideration be given to flood risk in the planning process. The National Planning Policy Framework was revised and issued in July 2018 and outlines the national policy position on development and flood risk assessment.
- 2.3.2 The Framework states that the appropriate development in areas at risk of flooding should be avoided by directing development away from areas at highest risk. Where development is necessary in flood risk areas, it can be permitted provided it is made safe without increasing flood risk elsewhere.

2.3.3 The essence of NPPF is that:

- Local Plans should be supported by Strategic Flood Risk Assessment and develop policies
 to manage flood risk from all sources, taking advice from the Environment Agency and
 other relevant flood risk management bodies, such as lead local flood authorities and
 internal drainage boards;
- Polices in development plans should outline the consideration, which will be given to flooding issues, recognising the uncertainties that are inherent in the prediction of flooding and that flood risk is expected to increase as a result of climate change;
- Planning authorities should apply the precautionary principle to the issue of flood risk, using a risk-based search sequence to avoid such risk where possible and managing it elsewhere;
- The vulnerability of a proposed land use should be considered when assessing flood risk;
- Opportunities offered by new developments should be used to reduce the causes and impacts of flooding;
- Planning authorities should recognise the importance of functional floodplains, where water flows or is held at times of flood, and avoid inappropriate development on undeveloped and undefended floodplains; and
- Development is based on the concept of Flood Risk Reduction, particularly in circumstances where development has been sanctioned on the basis of the "Exception Test".



3. Development Site Planning Considerations

3.1 Location

3.1.1 The site, of approximately 0.05ha, is located at 44 The Strand, Ipswich, IP2 8NL at Ordinance Survey (OS) coordinates 616424, 241526.



Figure 3-1 Site Boundary. Source: Google Map

3.2 Proposed Development

3.2.1 The proposal consists of the erection of a single storey side extension and construction of the first floor above the existing bungalow. Further details about the proposals have been provided in Appendix A.

3.3 Local Geology

3.3.1 A review of the published geological information was carried out, including information from the BGS GeoIndex and Lexicon of Named Rock Units websites¹. The geological sequence underlying the Site is summarised in Table 3-1.

¹ http://mapapps.bgs.ac.uk/geologyofbritain/home.html



Table 3-1 Underlying Geological Sequence

Stratum	Name	Location	Description
Bedrock Geology	Culver Chalk Formation - Chalk	Onsite	Sedimentary Bedrock formed approximately 72 to 84 million years ago in the Cretaceous Period. Local environment previously dominated by warm chalk seas.
Superficial Deposits	River Terrace Deposits (undifferentiated) - Sand And Gravel	Onsite	Superficial Deposits formed up to 3 million years ago in the Quaternary Period. Local environment previously dominated by rivers (U).

- 3.3.2 The BGS geological mapping shows that the Site superficial comprises River Terrace Deposits (undifferentiated) Sand And Gravel. These sedimentary deposits are fluvial in origin. They are detrital, ranging from coarse- to fine-grained and form beds and lenses of deposits reflecting the channels, floodplains and levees of a river or estuary (if in a coastal setting).
- 3.3.3 The BGS geological mapping shows that the Site bedrock comprises Culver Chalk Formation Chalk. These sedimentary rocks are shallow-marine in origin. They are biogenic and detrital, generally comprising carbonate material (coccoliths), forming distinctive beds of chalk.

3.4 Hydrogeology

- 3.4.1 The bedrock geology is designated as Principal Aquifers. These are geological strata with high permeability and/or provide a high level of water storage.
- 3.4.2 The Superficial Deposits are designated as Secondary Aquifers. These are permeable strata capable of supporting water supplies at a local rather than strategic scale and in some cases forming an important source of base flow to rivers.
- 3.4.3 The nearest surface water feature is River Thames which is located at approximately 210 m to the north of the site.

3.5 Flood Zone

3.5.1 Flood Zones describe the extent of flooding that would occur on the assumption that no flood defences are in place. The definition of Flood Zones is provided in Table 1 of the PPG and in table 3.1 below:

Table 3-1: Flood zone terminology

Flood Zone	Definition	
Zone 1	Land having a less than 1 in 1,000 annual probability of river	
Low Probability	or sea flooding.	
	(Shown as 'clear' on the Flood Map – all land outside Zones 2	
	and 3)	
Zone 2	Land having between a 1 in 100 and 1 in 1,000 annual	
Medium Probability	probability of river flooding; or	



Flood Zone	Definition
	Land having between a 1 in 200 and 1 in 1,000 annual
	probability of sea flooding.
	(Land shown in light blue on the Flood Map)
Zone 3a	Land having a 1 in 100 or greater annual probability of river
High Probability	flooding; or
	Land having a 1 in 200 or greater annual probability of sea
	flooding.
	(Land shown in dark blue on the Flood Map)
Zone 3b	This zone comprises land where water has to flow or be
The Functional Floodplain	stored in times of flood.
	Local planning authorities should identify in their Strategic
	Flood Risk Assessments areas of functional floodplain and its
	boundaries accordingly, in agreement with the Environment
	Agency.
	(Not separately distinguished from Zone 3a on the Flood Map)

3.5.2 The site lies within the Environment Agency's Flood Zone 3 which is described within PPG Table 1 as having a 'High Probability' of flooding. The Environment Agency's flood zone map is shown in Appendix B.

3.6 Vulnerability Classification

3.6.1 The proposed development is considered to fall under the classification of 'More Vulnerable' land uses based on Table 2 of PPG Technical Guidance. Table 3: Flood Risk Vulnerability and Flood Zone Compatibility in PPG, states that these land uses are compatible in Flood Zone 3 (with the requirement to apply the Exception Test) (as in Table 3.2 below).

Table 3.2: Flood Zone Risk and Vulnerability

Flood Zones	Flood Risk Vulnerability				
	Essential	Highly	More	Less	Water
	infrastructure	vulnerable	vulnerable	vulnerable	compatible
Zone 1	✓	✓	✓	✓	✓
Zone 2		Exception			
	✓	Test	✓	✓	✓
		required			
Zone 3a	Exception Test		Exception		
	required	Х	Test	✓	✓
	required		required		
Zone 3b	Exception Test	Χ	Χ	Х	./
	required	^	^	^	V

Key: √Development is appropriate X Development should not be permitted



3.7 Sequential Test and Exception Test

- 3.7.1 Paragraph 101 of the NPPF sets out guidance on the application of the Sequential Test, the aim of which is to steer new development to areas with the lowest probability of flooding. Development should not be allocated or permitted if there are reasonably available sites appropriate for the proposed development in areas with a lower probability of flooding. Where areas of lower risk are not available, the Exception Test, as set out in paragraph 102 of the NPPF can be applied, to ensure that flood risk to people and property will be managed satisfactorily.
- 3.7.2 As the proposed development is classified as a 'Minor Development', and there would be no additional vulnerability to flood risk nor any worsening of flood risk elsewhere over that as a result of the proposal on this site. Therefore, a Sequential and Exception Test are considered as passed.

3.8 Existing Flood Risk Management Infrastructure

3.8.1 According to the Environment Agency's flood zone map the Site is in Flood Zone 3. The site benefits from flood defences.



4. Sources of Flooding – Actual Flood Risk

4.1.1 The NPPF describes potential sources of flooding. It is necessary to consider the risk of flooding from all sources within a FRA. This section provides a review of flooding from land, sewers, groundwater and artificial sources, in addition to that from rivers and the sea.

4.2 Fluvial/Tidal Flood Risk

4.2.1 The Environment Agency's Flood map for Planning, was used to identify risk of flooding at site (refer Appendix B). These confirm that the site is in Flood Zone 3. The site benefits from flood defences.

4.3 Flood Risk from Land, Surface Water and Sewers

- 4.3.1 Flooding from land can be caused by rainfall being unable to infiltrate into the natural ground or entering the drainage systems due to blockage, or flows being above design capacity. This can then result in (temporary) localised ponding and flooding. The natural topography and location of buildings/structures can influence the direction and depth of water flowing off impermeable and permeable surfaces.
- 4.3.2 Surface water flooding can be difficult to predict, much more so than river or sea flooding as it is hard to forecast exactly where or how much rain will fall in any storm. The Environment Agency classifies the site, as being within a low risk area of flooding (i.e. each year this area has a chance of flooding of between 0.1% and 1%).

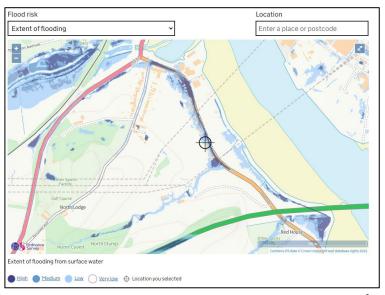


Figure 4-1: Surface Water Flood Map (Source Environment Agency²)

http://watermaps.environment-agency.gov.uk/wiyby/wiyby.aspx?&topic=ufmfsw#x=357683&y=355134&scale=2 [accessed 14/05/2022]



4.4 Groundwater Flood Risk

4.4.1 The Babergh and Mid Suffolk District Council SFRA Appendix G - JBA Groundwater Map confirms that the site is located in the areas that is in risk of flooding to subsurface assets but surface manifestation of groundwater is unlikely. As the proposed development is on ground floor and above, therefore there is a low risk of groundwater flooding to the site.

4.5 Flood Risk from Artificial Sources

- 4.5.1 Artificial sources of flooding include reservoirs, canals, ponds and mining abstraction.
- 4.5.2 A review of the Environment Agency Reservoir Maps indicates that the site is not located within an area at risk from reservoir flooding.

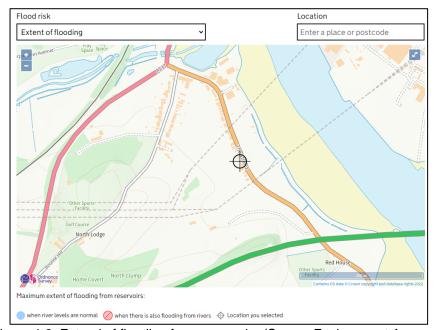


Figure 4-2: Extend of flooding from reservoirs (Source Environment Agency³)

4.6 Residual Flood Risk

- 4.6.1 Residual Risk is defined as 'the risk which remains after risk avoidance, reduction and mitigation measures have been implemented'. For the purpose of assessing flood risk, it is assumed that events greater than those assessed as Actual Risk are considered a 'Residual Risk'.
- 4.6.2 As proposed development is located in a high flood risk zone and does benefit from the presence of significant defences. As such, the residual risk to the site could be considered to be relatively high.

http://watermaps.environment-agency.gov.uk/wiyby/wiyby.aspx?&topic=ufmfsw#x=357683&y=355134&scale=2 [accessed 14/05/2022]



4.7 Summary of flood risk

4.7.1 Table 4.1 below summarises the types of flood risk at the Site:

Table 4-1: Summary of flood risk

Source of risk	Ongoing risk
Fluvial/Tidal Flood Risk	Low Risk
Flood Risk from Land, Surface Water and Sewers	Low Risk
Groundwater Flood Risk	Low Risk
Flood Risk from Artificial Sources	Low Risk
Residual Flood Risk	High Risk



5. Flood Risk Management

5.1 Principles of Flood Risk Management

- 5.1.1 NPPF requires a precautionary approach to be undertaken when making land use planning decisions regarding flood risk. This is partly due to the considerable uncertainty surrounding flooding mechanisms and how flooding may respond to climate change. It is also due to the potentially devastating consequences of flooding to the people and property affected.
- 5.1.2 Flood risk is a combination of the probability of flooding and the consequences of flooding. Hence 'managing flood risk' involves managing either, the probability of flooding or the consequences of flooding, or both.
- 5.1.3 NPPF requires flooding from tidal, fluvial, land, surface water & sewerage and from groundwater to be considered. The flood risk management measures discussed in this section are based on the sources of flooding identified in Section 4 that are considered to pose a risk to the development proposals.

5.2 Flood Resilient Measures

- 5.2.1 The flood risk management measures discussed in this section are based on the sources of flooding identified in section 4. The following flood resilient measures should be adopted to minimise the damage and to enable quick recovery and clean up after the flooding event:
 - Non-return valves will be used in the drainage system to prevent back-flow of diluted sewage in situations where there is an identified risk of the foul sewer surcharging.
 - Wiring for telephone, TV, Internet and other services will be protected by suitable insulation to minimise damage.
 - Wall sockets will be raised to as high as is feasible and practicable to avoid damage if flood waters inundate the property.

5.3 Finished Floor Level (FFL)

5.3.1 Finished floor levels within the proposed side extension will be set no lower than existing levels. The extension will not be used as sleeping accommodation. The construction of first floor will provide flood refuge area for the existing bungalow.

5.4 Sustainable Drainage Systems (SuDS)

- 5.4.1 A sustainable drainage system (SuDS) is recommended to help to reduce the surface water discharge rate based on the proposed development. The requirements for SuDS will ensure that any redevelopment or new development does not negatively contribute to the surface water flood risk off site and instead provides a positive benefit to the level of risk in the area. It will also ensure that appropriate measures are taken to increase the flood resilience of new properties and developments in surface water flood risk areas, such as those identified as being in an area with critical drainage problems.
- 5.4.2 The SuDS hierarchy and management train has been discussed in the SuDS Manual (C753) which aims to mimic the natural catchment processes as closely as possible. The general hierarchy of the SuDS measures is provided in Table 5-1 below.



Table 5-1 SuDS measures Hierarchy

Measures	Description
Prevention	The use of good site design and housekeeping measures to prevent runoff and pollution (e.g. rainwater harvesting/reuse, Water butt).
Source control	Control of runoff at or very near its source (e.g. soakaways, porous and pervious surfaces, green roofs).
Site control	Management of water in a local area on site (e.g. routing water to large soakaways, infiltration or detention basins)
Regional control	Management of runoff from a site or several sites (e.g. balancing ponds, wetlands).

5.4.3 Table 5-2 below presents the feasibility assessment of the SuDS measures for the site.

Table 5-2 Feasibility Assessment of SuDS measures for the site

SuDS Measures	Description	Feasibility for the		
		site		
Source control	Surface runoff can be improved by	Yes		
	implementing rainwater harvesting			
	using water butt			

5.4.4 Based on the general assessment of the potential SuDS measures above, it is recommended that a water butt can be proposed to help to improve the surface runoff from the site.

5.5 Safe Access/Egress Arrangements

- 5.5.1 Demonstrating safe access and egress is available for the site for the development lifetime is a key factor in demonstrating compliance with the NPPF. This requires site occupants to be able to safely access and exit their dwellings in design flood conditions. Vehicular access to allow the emergency services to safely reach the development during design flood conditions is also normally required.
- 5.5.2 In order for the development to be classified as safe users should be able evacuate the site building before an extreme flood. Key points to note are:
 - Occupiers would have more than 24 hours' notice of severe weather warning service.
 - The Environment Agency and Emergency Services would evacuate the area should a breach be detected or expected. This is likely to occur if a breach were spotted well in advance of inundation. An evacuation route is proposed and the occupants will be able to leave the property safely in the event of extreme flooding. Prior to the onset of flooding occupants should head North up The Strand and then turn West on to Bourne Hill and carry on until dry ground is reached.





Figure 5-1: Evacuation Route (Background map: Environment Agency)

- Following the receipt of flood warning it is recommended that the site is evacuated and closed and is only re-opened when it is safe to do so taking advice from the Environment Agency and the Local Authority. In the event that users cannot reach an evacuation area, it is suggested that safe refuge is sought in locations such as the upper storeys of the main building.
- 5.5.3 As a further precaution, the Environment Agency provides a warning system, which is free to all users, including their flood warning feeds, flood warning widget, live flood warning map and three day flood risk forecast.



6. Conclusions & Recommendations

- 6.1.1 An assessment of areas potentially at risk from flooding has been undertaken and the development proposals have been examined in relation to their potential to increase flood risk both on and off site. This desk based FRA accompanies the full planning application for the erection of a single storey side extension and construction of the first floor above the existing bungalow at 44 The Strand, to demonstrate that flood risk has been given material consideration throughout the development planning process and development should not be restricted at this Site due to flood risk.
- 6.1.2 The site is located within Flood Zone 3 according to the Environment Agency Flood Zones Maps. The current and proposed development Site use is classified as a 'More Vulnerable' land use and 'Minor Development' according to NPPF. Therefore, the site is compatible with the Environment Agency's vulnerability tests.
- 6.1.3 In line with the NPPF, all sources of flooding have been considered and assessed, using readily available sources of information. It should be noted that at this stage no detailed modelling has been undertaken. The site is located in the area with high risk from residual risk and low risk from all other sources including rivers, surface water, tidal risk, groundwater, sewer and reservoir.
- 6.1.4 The development proposal has considered flood risk at all stages throughout the development of the final layout and reflects the flood risk constraints and the need to manage, and where possible reduce, flood risk in compliance with the guidance in NPPF. The proposal will not increase the risk of flooding to others and as a result, proposed development at this site should not be restricted as a result of flood risk.



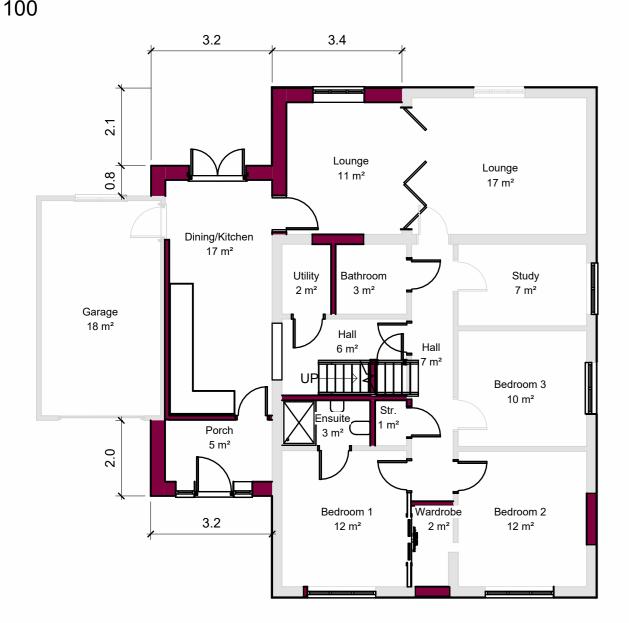
Appendix A Existing Site and Proposed Plans



Front Elevation - Proposed 1:100



Left Elevation - Proposed 1: 100



Ground Floor Plan - Proposed 1:100



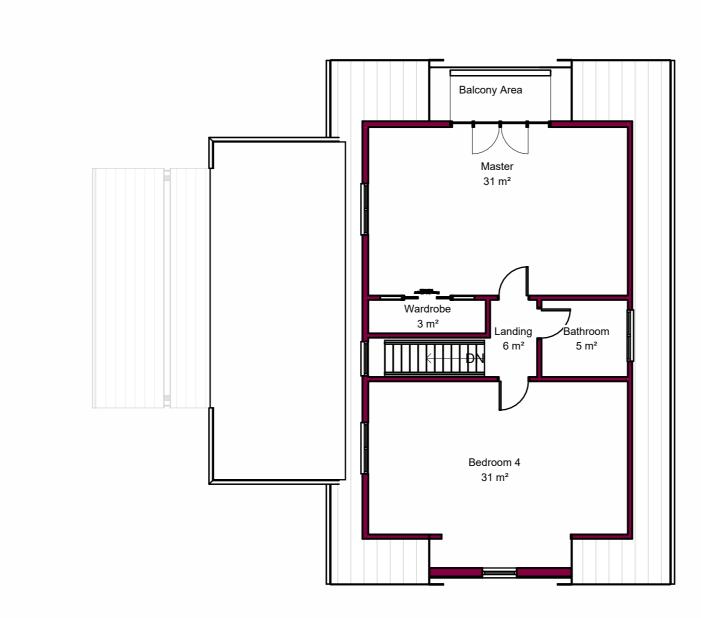
3D View Front



Right Elevation - Proposed



Rear Elevation - Proposed



First Floor Plan - Proposed



3D View Back



Front Elevation - Existing



Left Elevation - Existing 1:100



Produced on 05 May 2022 from the Ordnance Survey National Geographic Database and incorporating surveyed revision available at this date. This map shows the area bounded by 616352 241457,616494 241457,616494 241599,616352 241599,616352 241457 Reproduction in whole or part is prohibited without the prior permission of Ordnance Survey. Crown copyright 2022. Supplied by copia ltd trading as UKPlanningMaps.com a licensed Ordnance Survey partner (100054135). Data licence expires 05 May 2023. Unique plan reference: v2c//793275/1072650

Location Plan

1:1250



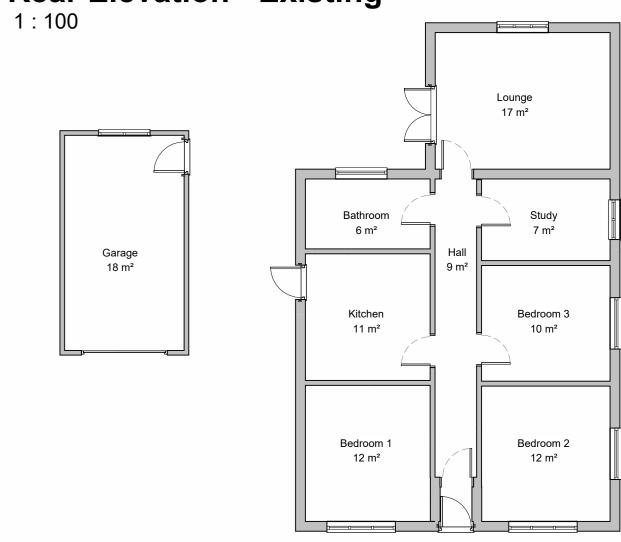
Block Plan 1:500



Right Elevation - Existing



Rear Elevation - Existing



Ground Floor Plan - Existing



Drawn:

Project: 44 The Strand, Ipswich, IP2

Client:

Sarah Ashbrook

Drawing Title:

PP001

Plans and Elevations

Project Ref / Drawing No:

As indicated @A1 25.04.2022

DESIGNS 12 Trinty Close , Kesgrave, IP5 1JB Tel: 07887423988 www.facebook.com/Ragdesigns1/





Appendix B Environment Agency Flood Map for Planning



Flood map for planning

Your reference Location (easting/northing) Created IP2 8NL 616424/241526 0 May 2022 9:11

Your selected location is in flood zone 3 – an area with a high probability of flooding that benefits from flood defences.

This means:

- · you may need to complete a flood risk assessment for development in this area
- you should ask the Environment Agency about the level of flood protection at your location and request a Flood Defence Breach Hazard Map (You can email the Environment Agency at: enquiries@environment-agency.gov.uk)
- you should follow the Environment Agency's standing advice for carrying out a flood risk assessment (find out more at www.gov.uk/guidance/flood-risk-assessmentstanding-advice)

Notes

The flood map for planning shows river and sea flooding data only. It doesn't include other sources of flooding. It is for use in development planning and flood risk assessments.

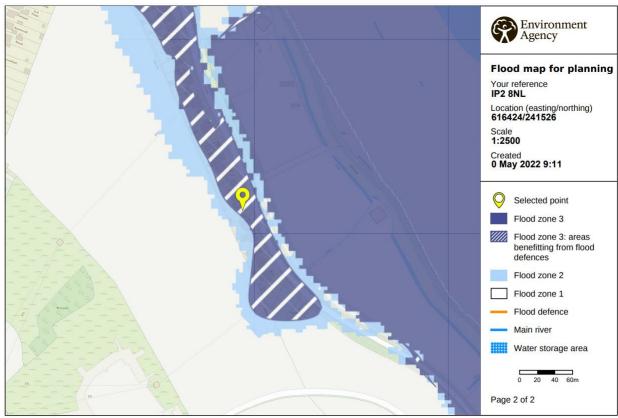
This information relates to the selected location and is not specific to any property within it. The map is updated regularly and is correct at the time of printing.

Flood risk data is covered by the Open Government Licence which sets out the terms and conditions for using government data. https://www.nationalarchives.gov.uk/doc/open-government-licence/version/3/

Use of the address and mapping data is subject to Ordnance Survey public viewing terms under Crown copyright and database rights 2021 OS 100024198. https://flood-map-forplanning.service.gov.uk/os-terms

Page 1 of 2





© Environment Agency copyright and / or database rights 2021. All rights reserved. © Crown Copyright and database right 2021. Ordnance Survey licence number 100024198.