



Date Requested: 29/06/2022 Job Reference: 26108380 Site Location: 555459 316118 Requested by: Mrs Lesley Raby

Your Scheme/Reference: 22/00862/F

View extent: 100m, 100m



IMPORTANT NOTICES

This plan shows these pipes owned by Cadent Gas Limited in its role as a Licensed Gas Transporter (GT). Gas pipes owned by other GT's or otherwise privately owned may be present in this area. Information with regards to such pipes should be obtained from the relevant owners. The information shown on this plan is given without warranty, the accuracy thereof cannot be guaranteed. Service pipes, valves, syphons, stub connections etc. are not shown but their presence should be anticipated. No liability of any kind whatsoever is accepted by Cadent Gas Limited or their agents, servants or contractors for any errors or omission. Safe digging practices, in accordance with HS(G)47, must be used to verify and establish the actual position of mains, pipes, services and other apparatus on site before any mechanical plant is used. It is your responsibility to ensure that this information is provided to all persons (either direct labour or contractors) working for you on or near gas apparatus. The information included on this plan should not be referred to beyond a period of 28 days from the date of issue.

Diameter Change


Material Change

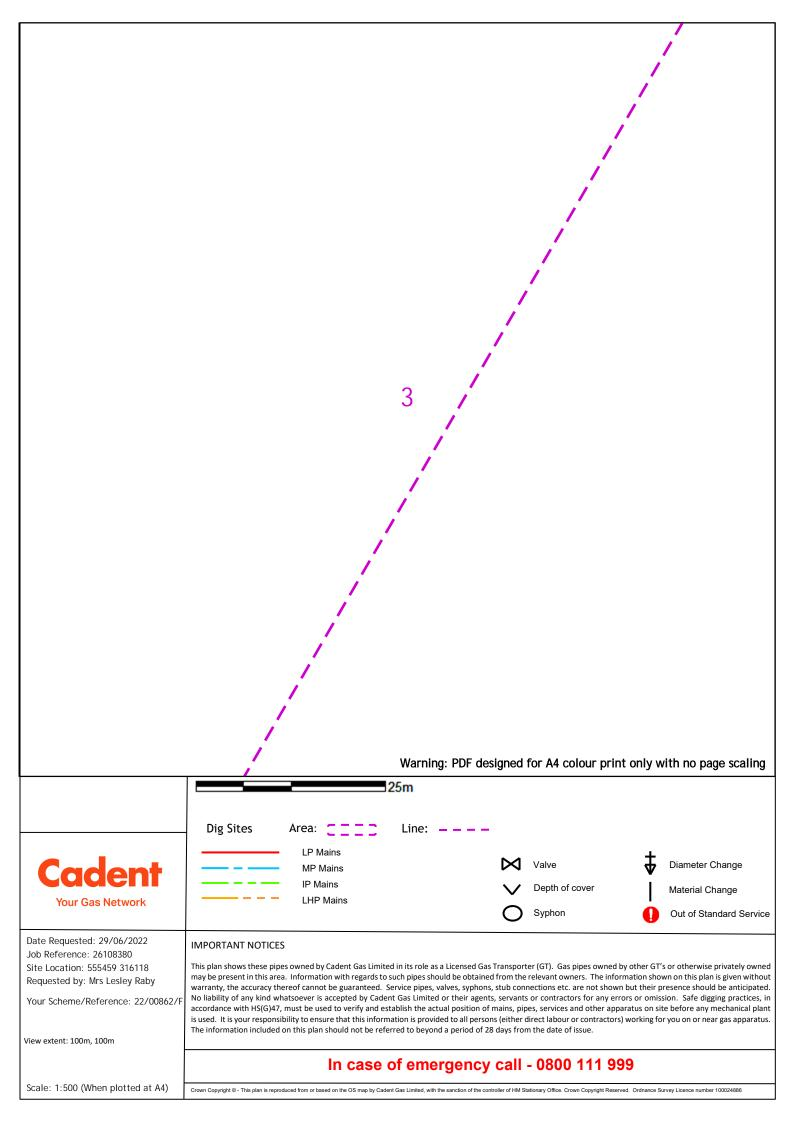
Out of Standard Service


In case of emergency call - 0800 111 999

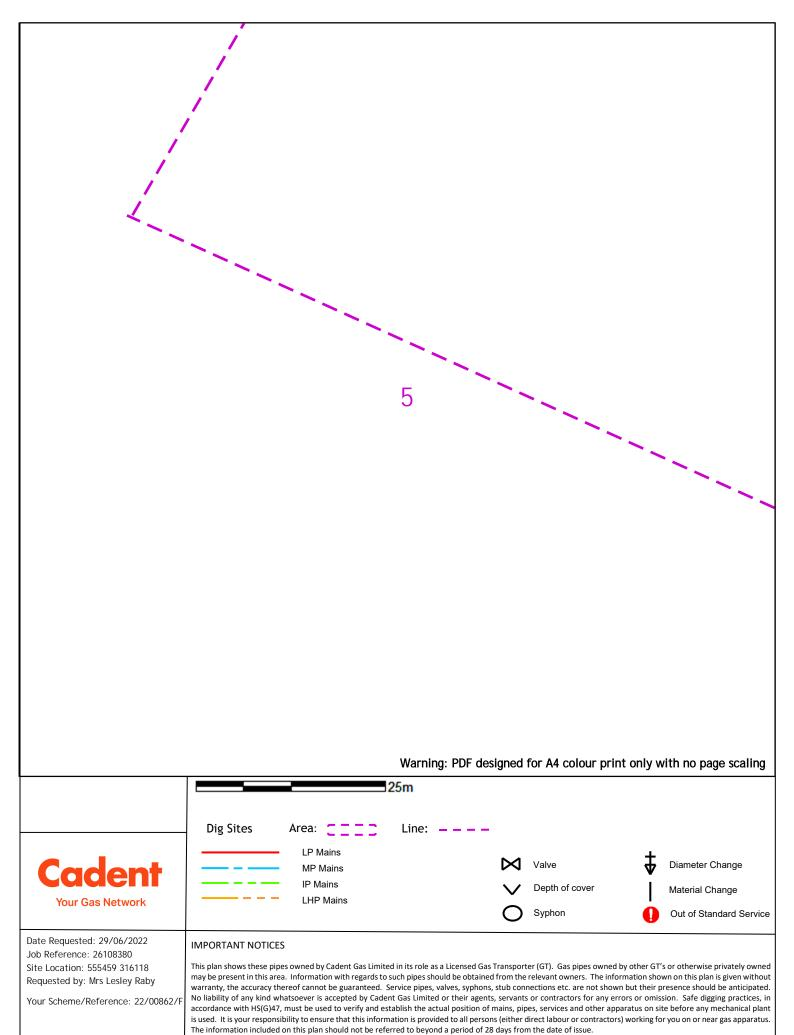
Scale: 1:1537 (When plotted at A4) Crown Copyright ©-This plan is reproduced from or based on the OS map by Cadent Gas Limited, with the sanction of the controller of HM Stationary Office. Crown Copyright Reserved. Ordnance Survey Licence number 10002488

Warning: PDF designed for A4 colour print only with no page scaling 25m Dig Sites Line: _ _ _ _ Area: LP Mains Diameter Change MP Mains IP Mains Depth of cover Material Change LHP Mains Your Gas Network Syphon Out of Standard Service Date Requested: 29/06/2022 **IMPORTANT NOTICES** Job Reference: 26108380 This plan shows these pipes owned by Cadent Gas Limited in its role as a Licensed Gas Transporter (GT). Gas pipes owned by other GT's or otherwise privately owned Site Location: 555459 316118 may be present in this area. Information with regards to such pipes should be obtained from the relevant owners. The information shown on this plan is given without Requested by: Mrs Lesley Raby warranty, the accuracy thereof cannot be guaranteed. Service pipes, valves, syphons, stub connections etc. are not shown but their presence should be anticipated. No liability of any kind whatsoever is accepted by Cadent Gas Limited or their agents, servants or contractors for any errors or omission. Safe digging practices, in Your Scheme/Reference: 22/00862/F accordance with HS(G)47, must be used to verify and establish the actual position of mains, pipes, services and other apparatus on site before any mechanical plant is used. It is your responsibility to ensure that this information is provided to all persons (either direct labour or contractors) working for you on or near gas apparatus. The information included on this plan should not be referred to beyond a period of 28 days from the date of issue. View extent: 100m, 100m In case of emergency call - 0800 111 999 Scale: 1:500 (When plotted at A4) Crown Copyright © - This plan is reproduced from or based on the OS map by Cadent Gas Limited, with the sanction of the controller of HM Stationary Office. Crown Copyright Reserved. Ordnance Survey Licence number 100024886









In case of emergency call - 0800 111 999

View extent: 100m, 100m

Scale: 1:500 (When plotted at A4)

