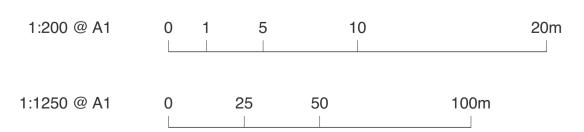
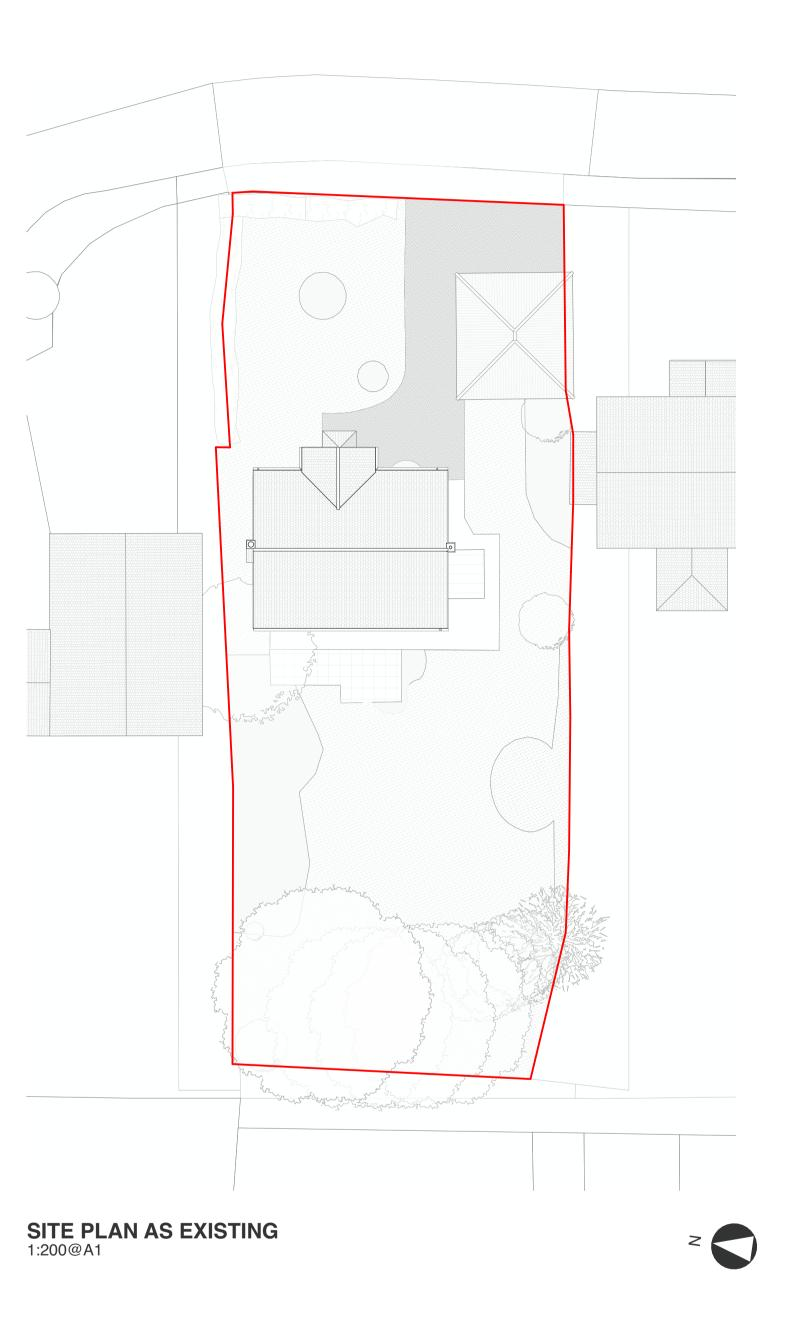


SITE LOCATION PLAN AS EXISTING 1:1250@A1

N





NOTES:

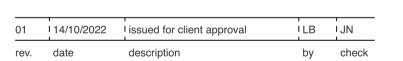
The site location plan has been produced from an Ordnance Survey Map and should be used for illustration purposes only.

The site plan has been drawn from survey information produced by Survey Solutions, received 04.07.2022.

This drawing should be used for planning purposes only.

BOUNDARY KEY:

Assumed site boundary





1st Floor I 8a Guildhall Hill I Norwich I NR2 1JG +44 (0)1603 570075 www.redheadarchitects.com

www.rearreadarchitects.com

Old Rectory Close

4 Old Rectory Close, Mulbarton, Norwich, NR14 8LX

project address

Site Location Plan and Block Plan as Existing

1:1250, 1:200 @ A1

drawing name

scale

14/11/2022 base date

ORC- **E001** -01

PLANNING

drawing status

This document and its design content is copyright ©. It shall be read in conjunction with all other associated project information including models, specifications, schedules and related consultants documents. Do not scale from documents. All dimensions to be checked on site. Immediately report any discrepancies, errors or omissions on this