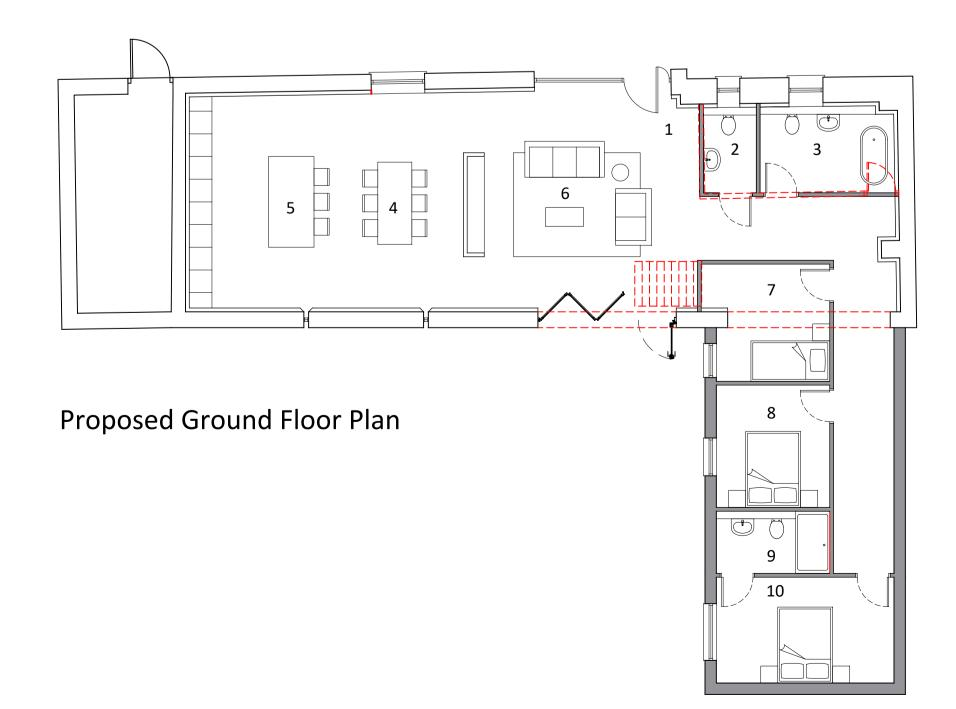
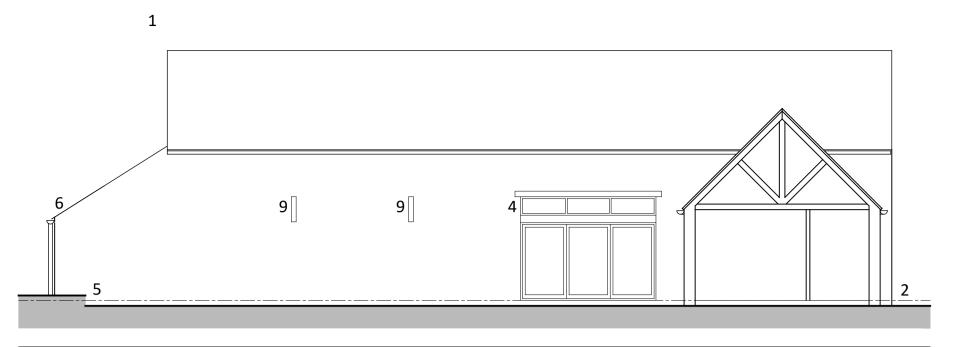


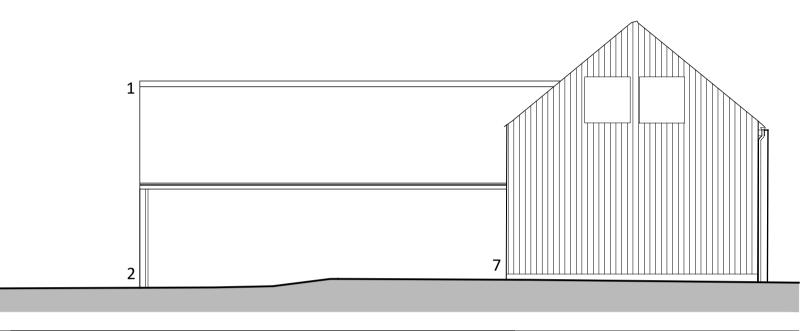
Schedule of Accommodation

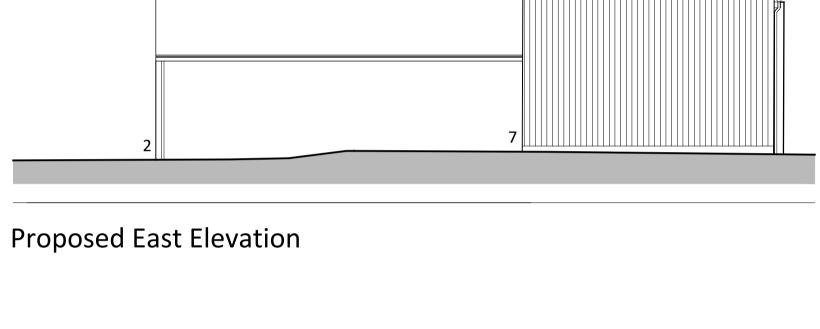
- Entrance Lobby
- WC/Cloaks
- Bathroom
- Dining
- Kitchen
- Lounge Bedroom
- Bedroom
- En-suite
- 10. Bedroom





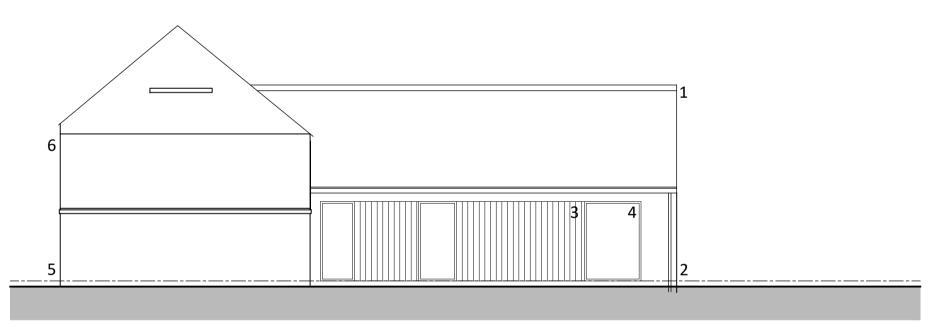
Proposed South Elevation





Schedule of Materials

- Clay pantile roofs
- Natural Stone walls
- Vertical Larch cladding
- Aluminium PPC windows and doors
- Natural stone walls retained, repaired and repointed
- Half Round Profiled fire cement roof sheeting
- Vertical larch cladding to existing blockwork walls
- Existing brickwork walls to be retained, repaired and repointed
- 9. Historic Vents retained and glazed



Proposed West Elevation



Proposed North Elevation

B Drawing update following comments from Heritage Consultant. 21.02.23 A Extent of demolition added. Description

Copyright
© Robert Doughty Consultancy Limited.
All rights described in the Copyright, Designs and Patents Act 1988 have been asserted.

© Crown Copyright. OS Licence No: AR 100010613.

This drawing is for illustrative purposes and/or obtaining the relevant planning permission only. It should not be used for construction and accordingly, risk identification under the Construction (Design & Management) Regulations 2015 has not been

All dimensions shown are for the purposes of obtaining the relevant planning permission only.

Ordnance Survey Map

Robert Doughty Consultancy 32 High Street, Helpringham Sleaford, Lincolnshire, NG34 0RA

Email:admin@rdc-landplan.co.uk Web: www.rdc-landplan.co.uk

Blankney Estates Ltd Project

Drury Street, Blankney Drawing

Village Farm

Plot 3 - Proposed Plans and Elevations 1: 100 10/11/22

Elements to be demolished

Drawing No. 1290-6_PL_GA07