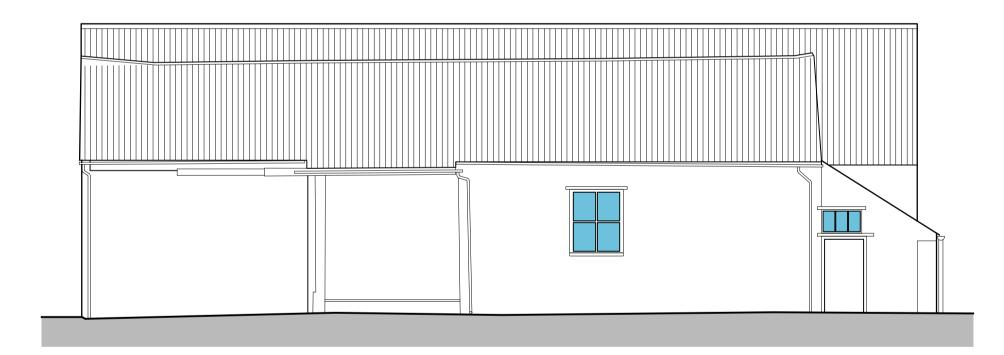
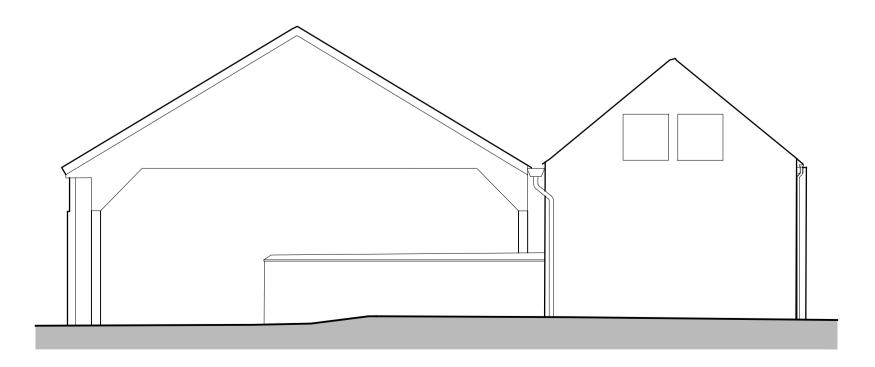


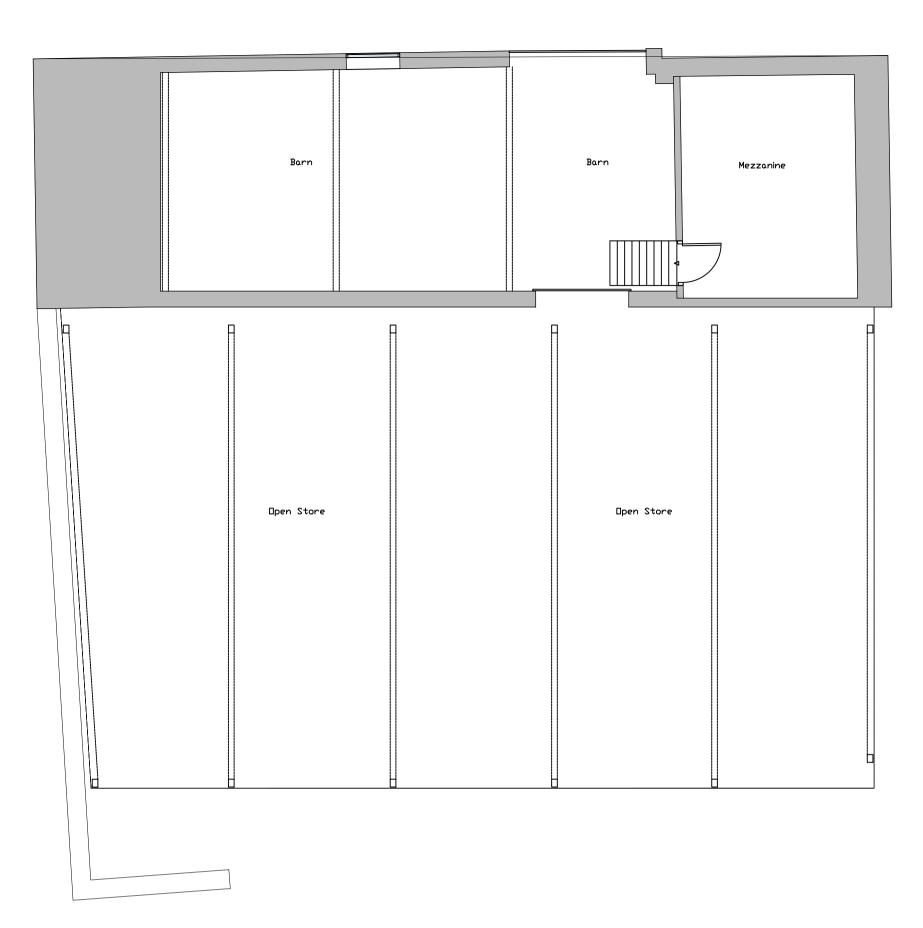
Ground Floor Plan Building A



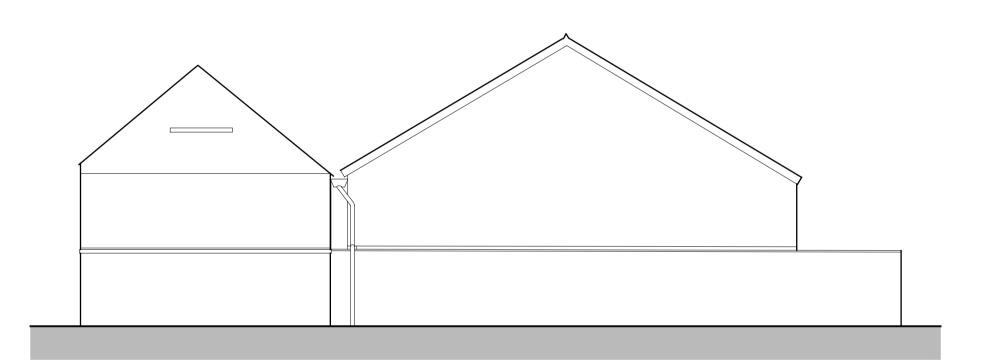
North West Elevation Building A



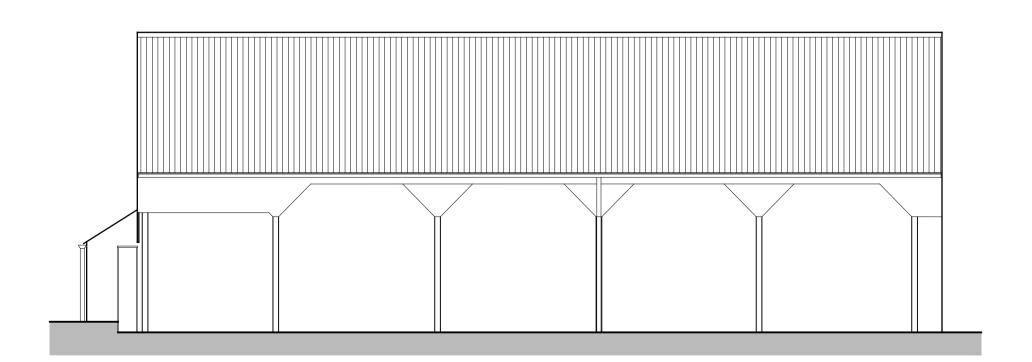
South East Elevation Building A



First Floor Plan Building A



South West Elevation Building A



South East Elevation Building A

Copyright

© Robert Doughty Consultancy Limited.

All rights described in the Copyright, Designs and Patents Act 1988 have been asserted.

Building Survey
The existing survey information and drawing has being carried out by others. Its accuracy cannot be guaranteed by The Robert Doughty Consultancy and as such, the practice cannot be held responsible for any discrepancies which may exist between the survey and the as-built information.

Description

Robert Doughty Consultancy

32 High Street, Helpringham Sleaford, Lincolnshire, NG34 0RA

Tel: 01529 421646 Email: admin@rdc-landplan.co.uk Web: www.rdc-landplan.co.uk

Client

Blankney Estates Ltd Project

Village Farm Development Drury Street, Blankney

Drawing Building A, Existing Plans and Elevations

Scale @ A1 1:100 02/02/23 Checked By Drawn By PSS Job Number Status Purpose of Issue 1290-6 Planning

Drawing No. 1290-6_PL_GA01