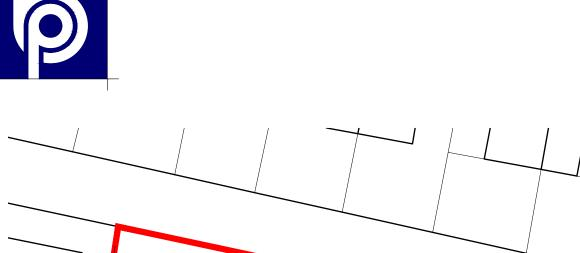
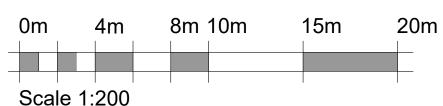
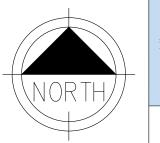
REV. DETAILS INIT. DATE



LAWSON STREET Proposed . Development 4

Existing Block Plan Scale 1:200







Proposed Site Location Plan

Scale 1:1250

0m 20m 100m 125m 50m 75m Scale 1:1250

PLANNING ISSUE

PLEASE NOTE
THESE DRAWINGS ARE FOR THE PURPOSE OF PLANNING ONLY
THESE ARE NOT CONSTRUCTION DRAWINGS



5 BLOTTS BARN, BROOKS ROAD, RAUNDS, NORTHANTS, NN9 6NS 01933 551389 :: info@blueprintdesign.org.uk

	TITLE	Development for Darren Snell at			
		14 Lawson Street, Raunds, NN9 6NG			
	DETAIL	Proposed Location and Block Plan			

SCALE	as noted	SHEET:	A3	
DRAWN	AB	CHECKED	KG	23-035-06
DATE	Aug 23	ISSUE	PLANNING	

CONTRACTORS MUST CHECK ALL DIMENSIONS ON SITE, ONLY FIGURED DIMENSIONS ARE TO BE WORKED FROM DISCREPANCIES MUST BE REPORTED TO BLUEPRINT BEFORE PROCEEDING. © THIS DRAWING IS COPYRIGHT.