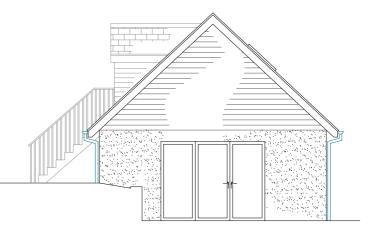
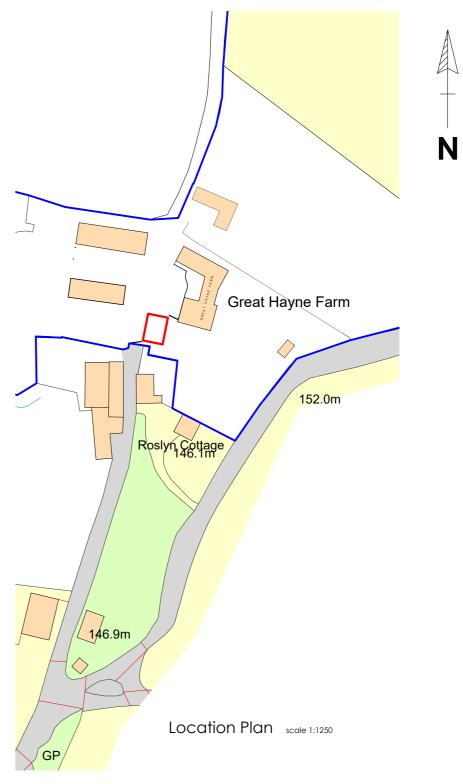
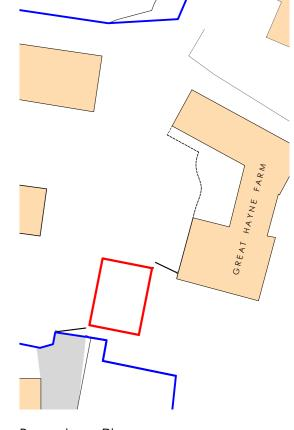


All dimensions, angles and objects are approximate and not based on a topographical survey. Tree and hedge positions are indicative only. Due to safety concerns, at the time it was not possible to fully survey the building. This drawing is subject to copyright & must not be copied or reproduced without permission from Architectural Services (known herein as A.S.). These drawings have been prepared for planning or building regulation purposes only. These are not working drawings. A.S. assumes the client has already made full searches to the ground under the building plot plus a further 4 metres around the plot, and the plot is free from all Utility company gas, sewerage, drains, pipes, electrical power cables, potable water etc, unless emailed in writing to A.S. prior to the drawings having been commenced. Anything below ground is not the responsibility of A.S. This drawing does not include for such costs & items as; Structural Engineers calculations, electrical, heating or plumbing installations, reice of information will be accepted by A.S. or for changes made by the client or contractor either prior to or during construction. No responsibility or inability for non-conpliance or lack of information will be accepted by A.S. or for changes made by the client or contractor either prior to or during construction.



North scale 1:100





Boundary Plan scale 1:500

CLIENT Beddard Mr Mrs

ADDRESS Great Hayne Farm Cheriton Fitzpaine EX17 4HR

DRAWING Proposed Workshop

DATE May 2022

SCALE as stated

DRAWING # 10 This line printed on A2 paper Represents 1000mm AT:

1:1250 1:100 1:50

JOB #

NOTES "a" 06.09.23 amendments

