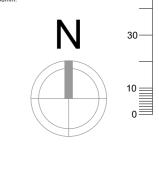


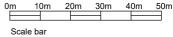
Onotes:


This document should not be relied on or used in circumstances other than those for which it was originally prepared. Scale the drawing for planning only, use dimensions only, all components to be site measured unless otherwise agreed in writing, the contractor is to cross check the architects drawings with those of other consultants and sub-contractors and to report any discrepancies prior to proceeding, for the purposes of planning drawings only all floor levels are ±300mm.



 $Ordnance\ Survey,\ (c)\ Crown\ Copyright\ 2022.\ All\ rights\ reserved.\ Licence\ number\ 100022432$







Ckd:

EIL

1:100@A3

NOV 22

Scale