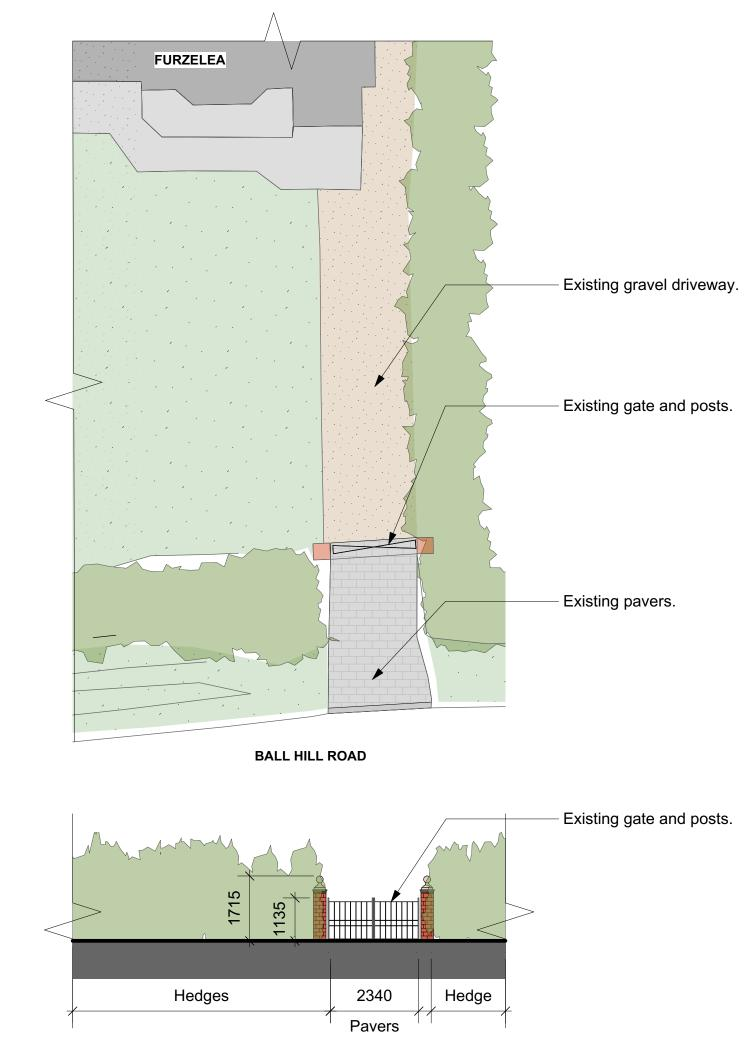
© The copyright of this drawing remains with Pro Vision and may not be reproduced in any form without prior written

The plan shown here is for the purpose of supporting a planning application only. Only scale from this draw

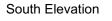
purposes of determining a planning application. Do not scale from this drawing for construction purposes.

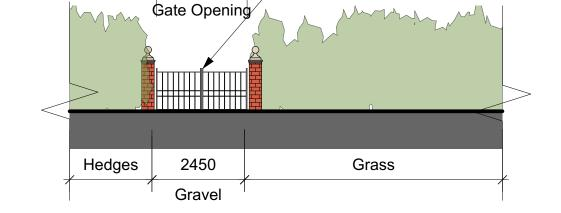
The proposal presented here is subject to review by specialist consultants, and is to be read in conjunction with all relevant specialist's drawings and information where available. Any discrepancies between this and any other consultant's drawings and information should be reported to PrO Vision immediately.











2405

## North Elevation

ISSUE	DATE	DESCRIPTION	DRAWN	CHECKED
v1	08.09.23	First Issue.	LL	RD
v2	03.10.23	Amendments	MH	RD

CLIENT:	Mr S Buxcey	
PROJECT:	Furzelea, Ball Hill	
DRAWING:	<b>Existing Layout and Elevations</b>	1:100
NUMBER:	50128-XX-E3-01	A3
ISSUE:	v2	03.10.23



Existing gate and posts.

www.pro-vision.co.uk