





PLANNING & HERITAGE STATEMENT

Cladding of existing western wing with changes to fenestration, replacement glazed link and alterations to boundary walling including provision of steps and timber access gate

Earnley Place Clappers Lane Earnley PO20 7JL

AUGUST 2023







This Planning & Heritage Statement accompanies a joint householder planning and listed building application for the cladding of an existing linked brick outbuilding in zinc; fenestration changes; demolition and replacement of the covered link between the outbuilding and the host dwelling; stepped access to the garden, new access gate and alterations to boundary walling at Earnley Place.

THE SITE & SURROUNDINGS

The application site is situated outside of any designated Settlement Boundary Area within a countryside location, however, is located within close proximity to Bracklesham Bay and its services and facilities. Earnley Place, the host dwelling, is designated as a Grade II listed building located within the Earnley Conservation Area. The appeal site area is shown outlined in red below at Figure 1.

Earnley Place is situated to the eastern side of the plot and features a vehicular access to the northeast corner of the site onto Drove Lane. The access features brick piers and railings to a gravel driveway, lined with grass verge and tree planting. The property has an established flint and brick walls associated with the listed house and has been previously extended with single storey extensions to the east and west.

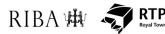
Earnley Place is set well back from the highway behind mature tree planting, however, can be viewed above the boundary wall and tree planting, and particularly through the opening to the highway. A large pavilion building occupies a central position further west within the site and is used in connection with the private residential dwelling at Earnley Place and has been since the use of the building ceased as an educational facility in 2019. The remainder of the site is laid to grass and features dense tree coverage to the southern and western site boundaries, and within the south-eastern corner of the site.

The site is located within Flood Zone 1, being identified as having the lowest level of flood risk. The area to the west of the site and a small area to the northwest corner of the site, away from any habitable buildings, is situated within Flood Zones 2 & 3. There are no other site-specific constraints.



Figure 1. Site outlined in red

Planning, Architecture & Land Promotion



Smith Simmons & Partners 32 North St, Chichester West Sussex PO19 1LX



PLANNING & HERITAGE STATEMENT

Planning History

Earnley Place has been historically part of the wider Earnley Concourse and used in connection with the adult education centre use of the site and its wider complex of buildings. The adult education centre ceased its use and as of 2019 Earnley Place has been occupied independently from Earnley Concourse as a residential dwelling. Planning permission LA Ref: E/20/01610/FUL granted consent in November 2020 for the change of use of Earnley Place from adult education centre (Use Class C2) to residential dwelling (Use Class C3) along with the reinstatement of the separate driveway to serve the dwelling.

Outline planning permission was allowed on appeal under LA Ref: E/19/02493/OUT and PINs Ref: APP/L3815/W/20/3255383 for the demolition of Earnley Concourse buildings, Elm Lodge and Gate Lodge and replacement with residential development of up to 32 no. dwellings with associated access and footway works, landscaping, open space and drainage infrastructure at Earnley Concourse. The Inspector in their decision states that whilst the proposals would be at odds with the development plan as a whole the benefits would outweigh the harm.

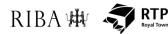
A recent application for alterations and extensions at Earnley Place comprising single storey additions, fenestration changes and landscaping was refused by the Local Planning Authority and is now the subject of a written representation appeal, (LA Ref: 22/02539/DOM). The reason for refusal stated:

Earnley Place is listed as being of special architectural or historic interest and the Local Planning Authority is statutorily required to have special regard to the desirability of preserving the building or its setting or any features of special architectural or historic interest it possesses. The property also lies within the Earnley Conservation Area, wherein the Local Planning Authority is statutorily obliged to pay special attention to the desirability of preserving or enhancing the character or appearance of the locality.

The proposal includes the construction of a single storey extension, two lean-to single storey extensions, works to the boundary wall and internal alterations. Furthermore, insufficient information has been provided regarding the basement floor, to enable the Council to assess the impact of the works on the special interest of the listed building. It is therefore considered that the proposed works, by virtue of the heavy weight design of the extension would appear visually incongruous, furthermore the length of a lean-to extension, the reduction of height to the boundary wall and internal subdivision of the second floor would result in the loss of historic fabric, obstruction of important features and would fail to preserve the special interest of the building or the character and appearance of the conservation area. The harm would be less-than-substantial, but not be outweighed by any resultant public benefits.

This application relates to an existing brick built extension to the west of the main house, which is to be clad in zinc. The modern addition is of a traditional design. It is proposed to upgrade this part of the dwelling and provide a contemporary and contrasting finish to the previously extended part of the dwelling so that it reads as visually and distinctly separate from the host house.

Planning, Architecture & Land Promotion



Smith Simmons & Partners 32 North St, Chichester West Sussex PO19 1LX



RELEVANT PLANNING POLICY

Relevant national planning policy is contained within the National Planning Policy Framework (NPPF), the South Downs Local Plan and Neighbourhood Plan.

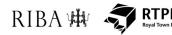
National Planning Policy Framework (NPPF)

The National Planning Policy Framework (NPPF) was revised in July 2021. Paragraph 130 requires that planning policies and decisions should ensure that developments:

- o will function well and add to the overall quality of the area, not just for the short term but over the lifetime of the development;
- o are visually attractive as a result of good architecture, layout and appropriate and effective landscaping;
- are sympathetic to local character and history, including the surrounding built environment and landscape setting, while not preventing or discouraging appropriate innovation or change (such as increased densities);
- establish or maintain a strong sense of place, using the arrangement of streets, spaces, building types and materials to create attractive, welcoming and distinctive places to live, work and visit;
- optimise the potential of the site to accommodate and sustain an appropriate amount and mix of development (including green and other public space) and support local facilities and transport networks; and
- create places that are safe, inclusive and accessible and which promote health and well-being, with a high standard of amenity for existing and future users46; and where crime and disorder, and the fear of crime, do not undermine the quality of life or community cohesion and resilience.

Section 12 concerns design and informs that achieving well-designed places is one of the key components of achieving sustainable development. Paragraph 126 states that; 'Good design is a key aspect of sustainable development, creates better places in which to live and work and helps make development acceptable to communities'. Section 12 also requires planning policies and decisions to ensure that development is designed to function well and add to the overall quality of the area for the lifetime of the development. Including quality of architecture, layout and effective landscaping, a sympathetic to local character and history. The section also supports innovation and change and encourages that design should achieve a strong sense of place through an appropriate amount and mix of development through arrangement of streets, spaces, building types and materials. Design should also achieve places that are accessible, and which promote health and well-being with a high standard of amenity for existing and future users are also encouraged.

Planning, Architecture & Land Promotion



 \mathbb{R}

PLANNING & HERITAGE STATEMENT

The application site is located within Earnley Conservation Area and is a designated Grade II listed building and as such the site lies within and forms designated heritage assets. Section 16 of the NPPF is therefore relevant to this application. Within this section paragraph 194 of the National Planning Policy Framework advises that "in determining applications, local planning authorities should require an applicant to describe the significance of any heritage assets affected, including any contribution made by their setting. The level of detail should be proportionate to the assets' importance and no more than is sufficient to understand the potential impact of the proposal on their significance. As a minimum the relevant historic environment record should have been consulted and the heritage assets assessed using appropriate expertise where necessary." An assessment of the impacts of the development on the heritage assets is included within the Heritage Assessment submitted alongside this report.

Paragraphs 206 and 207 relate to Conservation Areas and World Heritage Sites. Para. 206 states: Local planning authorities should look for opportunities for new development within Conservation Areas and World Heritage Sites, and within the setting of heritage assets, to enhance or better reveal their significance. Proposals that preserve those elements of the setting that make a positive contribution to the asset (or which better reveal its significance) should be treated favourably.

Paragraph 207 states: Not all elements of a Conservation Area or World Heritage Site will necessarily contribute to its significance. Loss of a building (or other element) which makes a positive contribution to the significance of the Conservation Area or World Heritage Site should be treated either as substantial harm under paragraph 201 or less than substantial harm under paragraph 202, as appropriate, taking into account the relative significance of the element affected and its contribution to the significance of the Conservation Area or World Heritage Site should be treated either as substantial harm under paragraph 202, as appropriate, taking into account the relative significance of the element affected and its contribution to the significance of the Conservation Area or World Heritage Site as a whole.

Local Plan Policy

The Chichester Local Plan (CLP): Key Policies was adopted in July 2015 and the policies relevant to the application proposal are Policy 1 (Sustainable Development), Policy 2 (Development and Settlement Hierarchy) and Policy 47 (Heritage & Design).

Policies 1 and 2 set out the strategic approach to sustainable development with the district and provides the hierarchy of the settlements for the District. Establishing the locations and role of the settlements to support sustainable development. The application site is located outside of any designated settlement but forms an existing established residential dwelling and as such alterations and extension are considered acceptable where they meet other development management criteria.

Policy 45 relating to Development in the Countryside is also relevant and states: Within the countryside, outside Settlement Boundaries, development will be granted where it requires a countryside location and meets the essential, small scale, and local need which cannot be met within or immediately adjacent to existing settlements. The application proposal relates to residential development involving an existing dwelling within the countryside and as such is compliant with Policy 45.

Policy 47 states that proposals affecting designated and undesignated heritage assets and their settings should demonstrate that they meet the following (extracted) guidance:

Planning, Architecture & Land Promotion



Smith Simmons & Partners 32 North St, Chichester West Sussex PO19 1LX



PLANNING & HERITAGE STATEMENT

- a) The use of traditional, local materials and adherence to local building techniques and details, where appropriate;
- b) The conservation of features and elements that contribute to the special interest of a heritage asset, including structures forming part of the curtilage, in particular the structural integrity and historic plan form of listed buildings and historic building groups;
- c) Appropriate use of the heritage asset that is compatible with the conservation of its significance;
- d) The location, form, scale, massing, density, height, layout, roofscape, landscaping, use and external appearance of developments within conservation areas should conserve and enhance the special historic and architectural interest of the conservation area;

Planning, Architecture & Land Promotion





PLANNING & HERITAGE STATEMENT

CONSIDERATIONS FOR THE DEVELOPMENT PROPOSAL

The Proposals

Earnley Place has previously been extended in its capacity as an adult education centre with a number of less than sympathetic modern additions and alterations. Use of the building as a family home was considered appropriate by way of the granted of change of use to residential in 2020. In order to be suitable for modern family living the property requires updating, which would be undertaken in a sympathetic manner to restore the character of the listed house.

The proposal relates to the cladding of an existing, linked, single storey brick extension to the west of the dwelling comprising an outbuilding of traditional design with a clay tiled roof (see photos below at Figure 3). This is orientated north-south with gable ends and a modillion eaves cornice with sash windows in the east and west elevations and connected to the main house via a brick and clay tiled roof link. The proposal would clad the existing brickwork whilst removing the existing clay tiles from the roof and replacing them with zinc. The existing timber sash windows would be replaced with simple aluminium frames including a new glazed opening added to the north elevation. The existing link would be demolished and replaced with a seamless glass structure. The garden wall Immediately north of the newly clad addition would be removed and steps added to allow easy access to the garden.

Design and Appearance

The cladding has been considered as it provides a clean and simple form, identifying a clear contrast and appreciation of the modern extension against the listed host house. It allows the existing original listed building to be better understood in terms of its original design and plan form. Zinc is often used on listed buildings due to its complimentary natural appearance. Further the use of zinc has eco-friendly benefits requiring much less energy to produce compared to other traditional roofing metals. The use of zinc means that the extension would be viewed as a distinctly separate contrasting structure adding visual interest to the dwelling and highlighting Its evolution, whilst assimilating with the traditional appearance of the listed dwelling.

The proposal utilises modern materials in the cladding of an existing modern extension. The roof profile would remain unaltered and the solid link to the host house would be replaced with a lightweight glazed structure which offers an opportunity to improve the visual relationship between the host property and the later addition. The size of the structure remains unaltered, and the cladding does not visually compete with the listed building. The





Planning, Architecture & Land Promotion

RIBA 🗰 🔊 RTPI Royal Town Plann Smith Simmons & Partners 32 North St, Chichester West Sussex PO19 1LX



PLANNING & HERITAGE STATEMENT

use of zinc enhances the appearance of the building by positively reinforcing the proportions of the existing listed building. The changes to the walling, associated timber gates external and steps are proposed to better use and appreciate the listed building from its setting.

The recently refused application for extensions and alterations at Earnley Place included alterations to the garden walls. The host property benefits from walled gardens which contribute to the character and setting of the listed house. The flint, brick and stone garden walls are in a good condition to the north and west. Part of the garden wall to the east has been eroded by the existing extensions which have resulted in the walls being raised in height. The removal of raised modern sections of wall is being considered at appeal. The changes sought in this proposal are relatively minor and do not adversely impact on the heritage asset.

Layout & Scale

The application relates to cladding and aesthetic changes to an existing structure and as such the layout remains altered by the proposal. The site at Earnley Place is extensive with large grounds and walled gardens which have a more intimate relationship to the host house than the wider site. The proposal is considered of a scale suitable to the property and its setting. Consequently, it is considered that the scale of the works is such that the proposals would not be detrimental to the setting of the listed building or the character and appearance of the wider Conservation Area.

HERITAGE CONSIDERATIONS

The list description for Earnley Place reads:

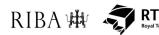
C18. Two parallel ranges. Two storeys and attic. Three windows. Two dormers. Red brick and grey headers. Modillion eaves cornice. Tiled roof. Glazing bars intact.

The proposals relate to development within the curtilage of a Grade II listed building which is situated within the Earnley Conservation Area. The works have been fully considered taking into account the character of the listed building and its setting.

Historic Context

Documents suggest that Earnley Place was built by John Drew Senior, prior to his death in 1808. We know that the property descended to Lucy Ann Drew as in 1845 the house and associated lands were under the control of 'the executors of the late Lucy Anne Drew' as mentioned in the apportionment which accompanies the Tithe map. At this time the house was occupied by a tenant, Richard Seymour. The 'Drew estate' included Earnley Place which was shown on the Tithe map for the first time, but also agricultural land and associated farm buildings to the south and south-west, all the way down to the coast. Marsh Farm was part of these holdings and today is known as Marsh Farm Cottage and Marsh Farm Barn. These were no doubt the lands known to have been purchased in the late 18th century by John Drew Senior.

Planning, Architecture & Land Promotion



Smith Simmons & Partners 32 North St, Chichester West Sussex PO19 1LX



 \mathbb{R}

PLANNING & HERITAGE STATEMENT

At the time of the Earnley tithe map in 1845, the house and domestic curtilage are contained to the area north and west of the house and a small 'square' of garden on which the front of the house opens on to. A gatehouse to the north-east of the house is located on land described in the Tithe apportionment as 'house meadow' and was used as pasture. This arrangement would certainly have corresponded with the notion of the picturesque and the concept of the landscape opening up beyond the garden, that was prevalent in the 18th century.

At the time of the First Edition OS map of 1875, Earnley Place had not altered, and it is clear from historic mapping, did not experience any significant changes until the mid-20th century. In the 1950s the Earnley Concourse was built to the east on land that was formerly 'house meadow'. This was purchased by John Bett, founder of the Earnley Trust, and in 1962 a boarding school created within the grounds of Earnley Place. This closed in 1972 and was then used an Adult Education Centre. The resulting development of the educational facilities have clearly had a long-term impact on Earnley Place and its setting with multiple, large buildings, now derelict soon to be replaced with a small housing development.

Conservation Area

Earnley Conservation Area was designated on 4th February 1976. In September 2006 a Conservation Area Character Appraisal was published. This was later updated in 2012 and adopted in May 2013. Section 69 of the Planning (Listed Buildings and Conservation Areas) Act 1990 stipulates that local planning authorities have a duty to 'determine which parts of their area are areas of special architectural or historic interest the character or appearance of which it is desirable to preserve or enhance.'

Earnley Place is one of only four listed buildings within Earnley Conservation Area. The others being the 13th century church which is Grade II*, the Manor House, the earliest parts of which also date from the 13th century and a red K6 telephone box which is situated on the northern boundary of Earnley Place.

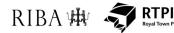
The Character Appraisal identified other significant surviving historic features which includes the medieval street plan with a small central green; 18th and 19th century barns associated with Earnley Manor; 19th century labourer's cottages on the north side of the green and the Old Rectory which is an 18th century or earlier building with a large addition built c.1900.

Earnley Place is noted in the character appraisal as being 'typically Georgian', highlighting its modillion eaves cornice and sash windows. Some of the key characteristics of the Conservation Area include the 'spacious and informal layout of buildings'; 'large gardens with trees' and the range of barns. Its character is also informed by a range of building materials that include flint with red brick, including pebbled flint; clay tiles; stucco and stone. Significant tree groups are located to the south of Earnley Place, north of the church between it and the Manor House and to the east of the barns.

Significance

Within Heritage protection, 'significance' is a term that describes a structure or feature's special interest. It is an interest that is understood in terms of values – evidential, historical, aesthetic and communal. These can be applied to Earnley Place as follows:

Planning, Architecture & Land Promotion



Smith Simmons & Partners012432 North St, ChichesterofficWest Sussex PO19 1LXwww



PLANNING & HERITAGE STATEMENT

- Evidential value: As a building with fabric dating back to the late 18th century Earnley Place has limited potential to reveal special interest with great time depth. Its evidential value is therefore low. Stonework within the garden wall may be of archaeological interest if connected to an older building, such as the church.
- Historic value: Earnley Place has historic value as a late 18th century house in an historic village setting. Its origins and association with an important local person also add interest. Its historic value is therefore considered high.
- Aesthetic value: Earnley Place has some aesthetic value in its contribution to the scene though it is not readily visible from the public realm. It is also not somewhere that has been explored artistically, so its aesthetic value is considered low-medium.
- Communal value: Earnley Place formerly had some communal value as an educational establishment however this was short-lived. Its value is more as a private property and therefore its communal value is low.

Listed Heritage Asset

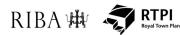
Earnley Place is a Grade II listed building and therefore a designated heritage asset. Designated assets are of national importance and an 'irreplaceable resource' that should be conserved in a manner appropriate to their significance. Local planning authorities must give 'great weight' to the conservation of heritage assets with any proposals that might affect their significance in a harmful manner requiring 'clear and convincing justification'.

Local authorities should look for and support proposals that enhance or better reveal the significance of the listed building and its setting. The building's primary significance is as a polite dwelling from the late 18th century, constructed from red brick and built by a locally important man. The Georgian design reflects the national taste for the classical which was also instrumental in the development of 18th century society and prevalent in Chichester.

Description of the building and its setting

Earnley Place is approached from the north-east via a metal gate and gravel drive which terminates immediately to the east of the house. The building is two-storeys and of brick construction in Flemish bond with a large single-storey addition linked to the west and smaller single-storey additions to the east. The building has gardens to the north and south which are enclosed by masonry walls. The house consists of two parallel ranges of similar size and proportions which are oriented east to west. Both have gable ends with a valley running in-between. The south range contains the façade which overlooks a small garden laid to lawn and is enclosed by a brick wall also laid in Flemish bond. The entrance to the front of the house is via a small gateway from the drive. The front elevation has a central door in the Georgian style, set within a Doric porch. This has columns supporting an open pediment with stone steps up to the door. Either side are 4x4 sash windows of traditional timber construction with single glazing. Above these are three sash windows aligned with the openings on the ground floor.

Planning, Architecture & Land Promotion



Smith Simmons & Partners 32 North St, Chichester West Sussex PO19 1LX

 \mathbb{R}

PLANNING & HERITAGE STATEMENT

A modillion eaves cornice terminates the elevation, though has an enclosed eave in white painted timber, above which is a simple sloping roof pitch in clay tile with two flat-roofed dormers. These both contain casement windows. There are chimney stacks at either end, which tie into the gables The north elevation has a very similar arrangement though is more understated and has undergone some alterations. This looks out onto a kitchen garden which is enclosed by a relatively large wall of flint, stone rubble and brick construction. The windows and doors of the north elevation sit below more modest segmental arches with the main door multi-paned with a light above. To the right the window has been replaced with multipaned French doors with a light over. The elevation also terminates with a modillion eaves cornice, though is not enclosed. The roof contains two dormer windows with pitched roofs. The gable ends also have corresponding chimney stacks set within the gable ends. The east and west elevations have an assortment of sash and casement windows, with the sashes predominantly on the ground or first floor. All the windows are white, painted timber and single glazed.

The addition to the west (the subject of this application) is single-storey and of brick construction in Flemish bond with a clay tiled roof, see photos at Figure 3 below. This is orientated north to south with gable ends and a modillion eaves cornice with sash windows in the east and west elevations. This is connected to the main house via a link of brick construction with a clay pitch roof. The extensions to the east side of Earnley Place are of brick and timber construction with flat roofs laid to felt. These additions incorporate the garden walls of the front and rear gardens which are flint and brick. An opening with a brick arch over leads to a side entrance.

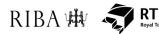
The dwelling is extensive, and the proposed alterations would provide a visual contrast with the original listed building and provide improved accommodation within the extended family



Figure 3. Photographs showing additiona as existing

home. The external appearance of the building would not be compromised, and the cladding and new glazed link would allow the original dwelling to be easily read and appreciated, visually contrasted with the later addition, making the historic evolution of the site more apparent. Within Earnley Place the greatest variation in building materials is seen within the large wall surrounding the garden to the north which is a mixture of stone, flint and brick. The house itself remains strictly brick. The proposal makes a positive contribution to the appearance of the Conservation Area given that zinc is a durable and attractive material and it is used to create a contemporary design and rationale. It is considered that the use of non-traditional materials is acceptable given the design justification as set out above and as such the proposals would not be detrimental to the setting of the listed building or the character and appearance of the wider Conservation Area.

Planning, Architecture & Land Promotion



Smith Simmons & Partners 32 North St, Chichester West Sussex PO19 1LX



 \mathbb{R}

PLANNING & HERITAGE STATEMENT

The proposal would accord with para. 197 of the NPPF in that the heritage assets are sustained, and their significance enhanced. It is considered that the proposal would result in less than substantial harm to the designated heritage assets which when weighed against public benefit is acceptable as works to a listed private dwelling which secure its future as a designated heritage asset can be considered a public benefit.

The proposal enhances the significance of the heritage asset and the contribution of its setting assisting in its continued residential occupation and continued viable use consistent with its conservation. The proposal enhances and better reveals the significance of the listed building and its setting and as such should be capable of support. The building's primary significance as a polite dwelling from the late 18th century, constructed from red brick and built by a locally important man is supported and highlighted by this proposal which provides clearly contrasting materials setting the original brick dwelling apart from the later out building.

CONCLUSION

The proposal at Earnley Place seeking cladding and alterations to an existing brick extension and replacement link have been fully considered in terms of the impact on the listed building. The proposals would enhance the house without detracting from the character of the listed property, its setting within the Conservation Area or the wider rural setting. The works are considered necessary in order to upgrade the dwelling and keep the listed building as a functioning family home.

The scheme has been designed to have special regard to the desirability of preserving the building, its setting, and any features of special architectural or historic interest. Overall, the scale and nature of the proposal are such that the design quality and setting of the heritage assets would be preserved and enhanced. The proposal would be respectful to the character and appearance of the listed building, conservation area and their historic setting.

Based on the above assessment, it is considered the proposals comply with the Council's Development Plan and the considerations material to the case, and there are no material considerations that indicate otherwise therefore, subject to conditions, permissions should be granted at the earliest opportunity.

Planning, Architecture & Land Promotion

