

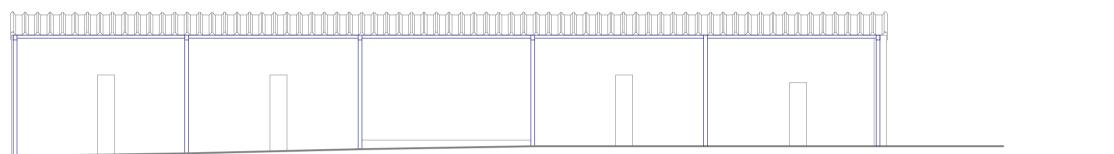
VIEW FROM THE SOUTH WEST

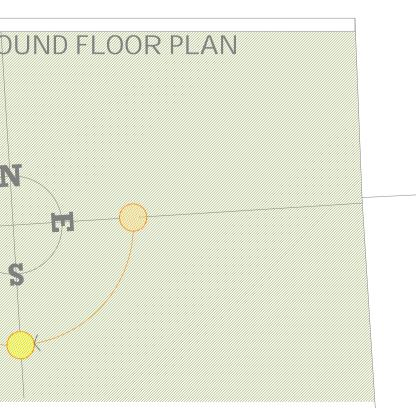


	GROUND FLOO)R PI AN			
	N				
)			
	S				
0m 5m 10m 15m 20m					

SOUTH ELEVATION

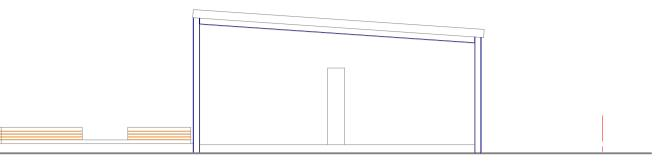
NORTH ELEVATION







EAST ELEVATION



SECTION A

