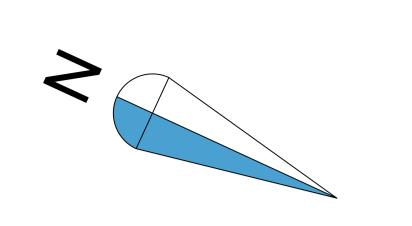
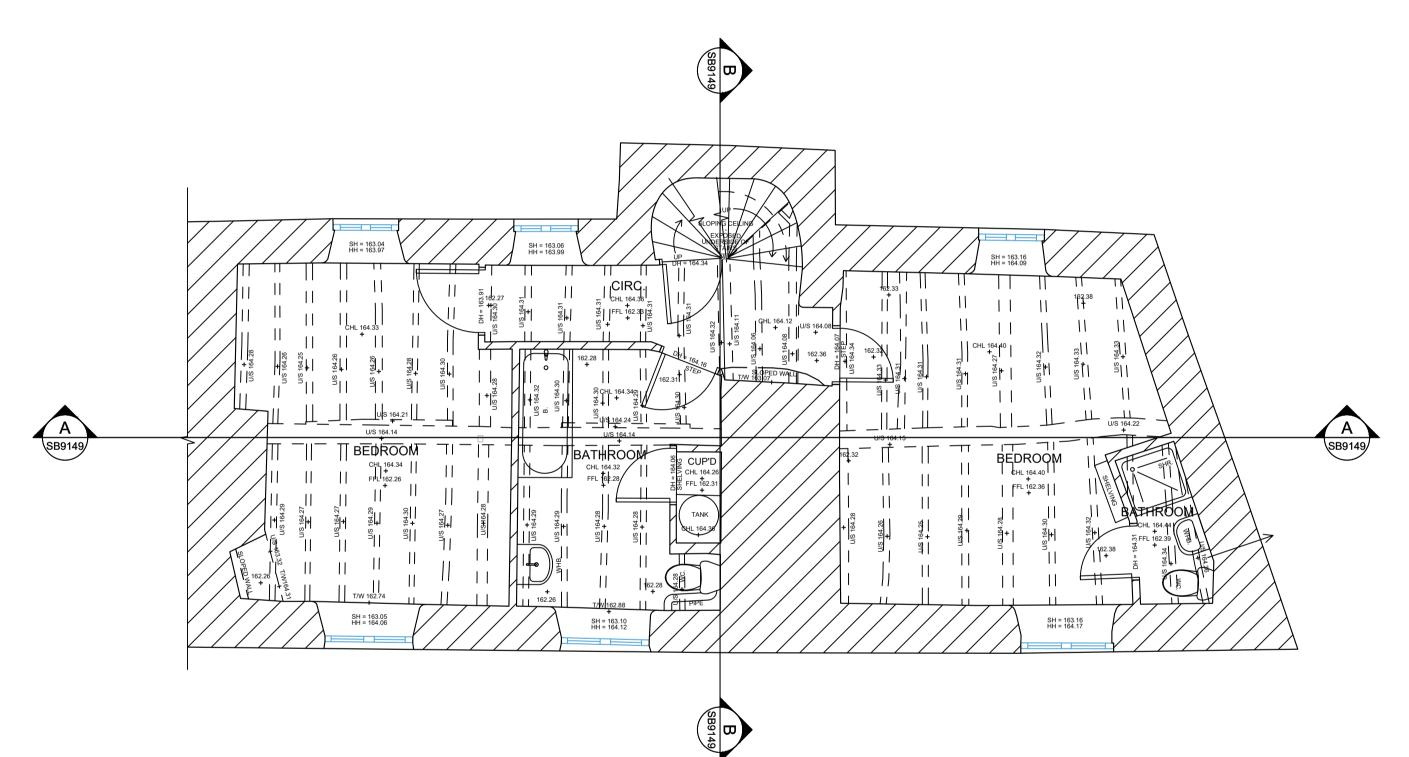


GROUND FLOOR PLAN

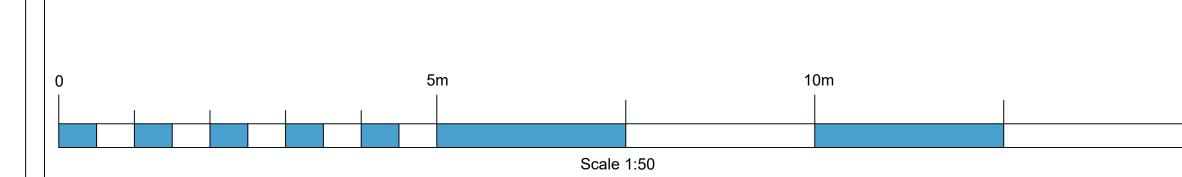


OPOGRAPHICAL		UTILITIES	LASER SCAN		
Notes:					
			NORTH	NEST	7.
		\wedge	SOUTHMES	Gables cottage	NORTHEAST
Ż		×	MES		UTHEAST .
4	Oubuilding			5	
Rev	C	Comments		By Chk	d Date
					-
					-
S	UR	VE	YE	BAS	SE
PRE	CISIOI WWW	N DIGI Surve	TAL S ybase	URVEN	ORS
Project Gables		, Churchi	ll, Oxfor	rdshire O	X7 6NL
	awing Nam 9 - MBS	e			
	g Title ND FLOO	R PLAN			
Client	5	tv		Date	
Ivianto	n Proper	<i>с</i>		30/08/202 Scale	
Drawn E SB - DT	3y Cł	necked By B - HA	SB Cc SB914	Scale A1@1:50 ode R	
Drawn E SB - DT	By Cr SE entation	necked By 3 - HA		Scale A1 @ 1:50 ode 49 -)



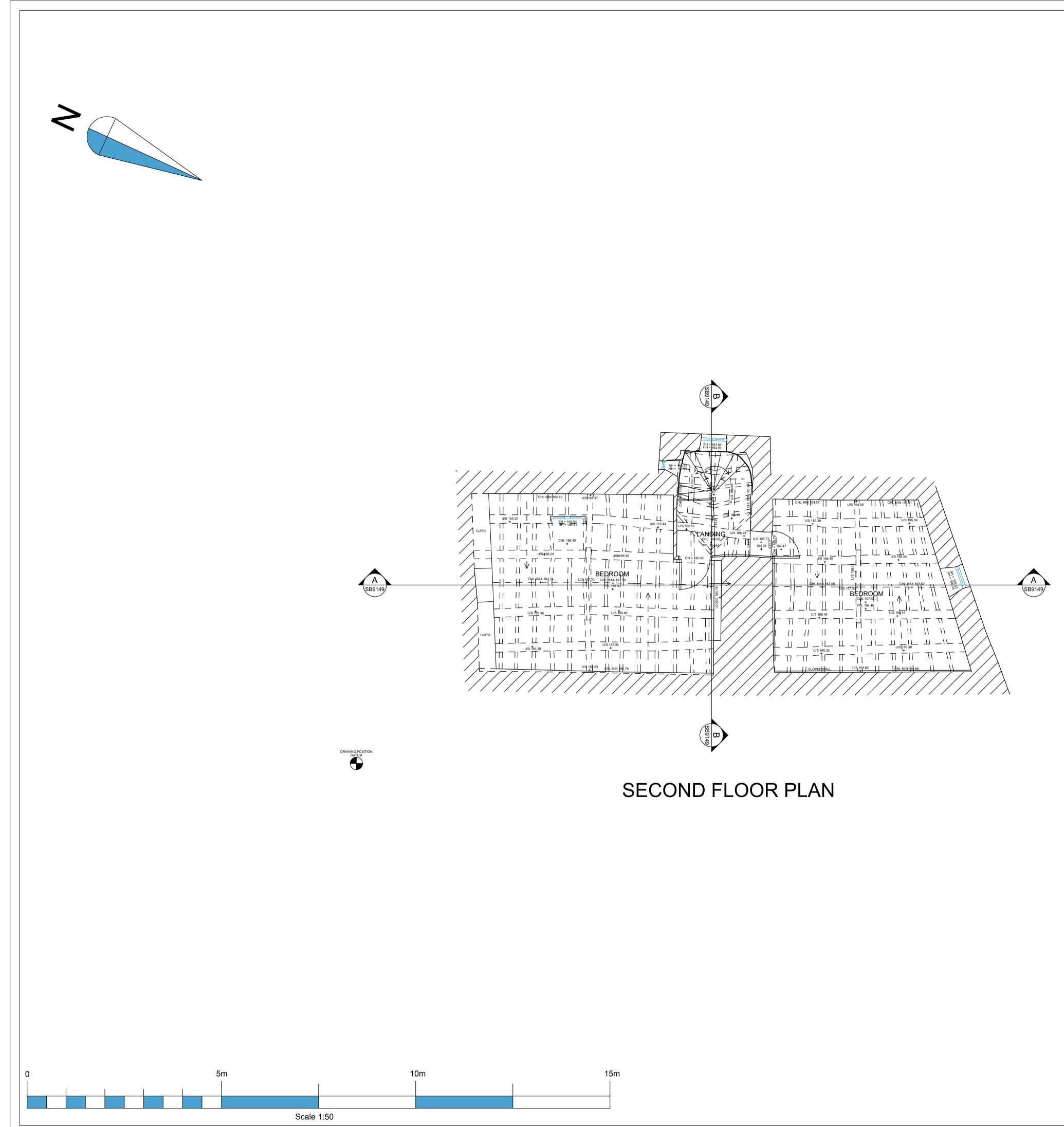






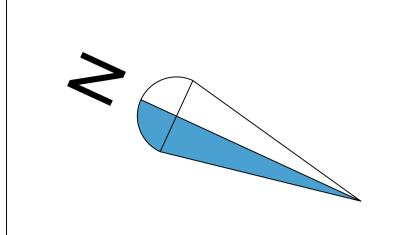
FIRST FLOOR PLAN

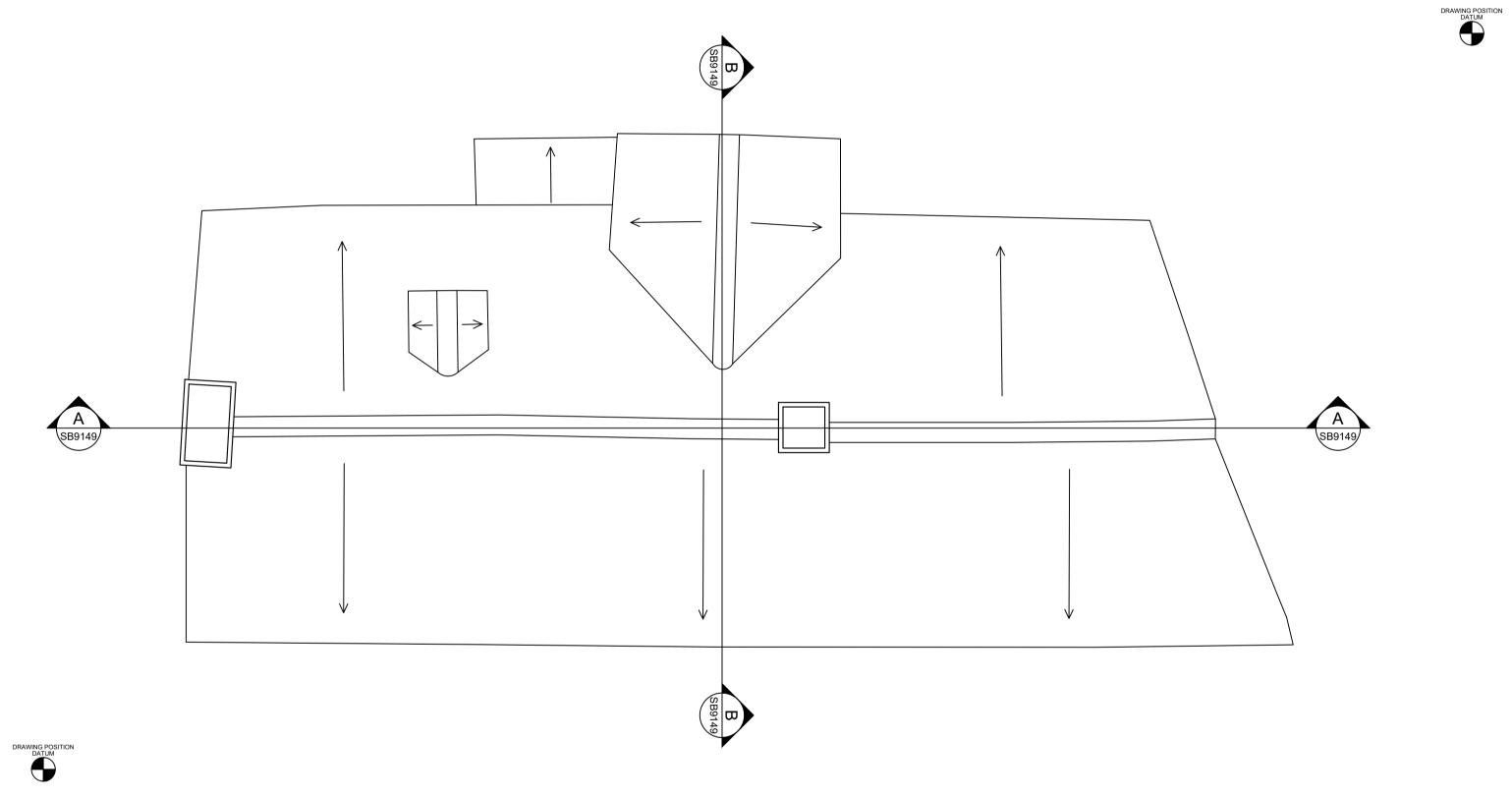
OPOGRAPHICAL		UTILITIES	LASER SCAN		
Notes:					
			, where the second s	VEST	
			NORTHW	$ \setminus \setminus $	NORTHEAST
	•		SOUTHMES	Gables cottage	to IFIEST
Ż	Subuliding 2		-		THEAST
4	•	9			
Rev	C	omments		By Chk	d Date
					-
SI	ID.			BAS	SF
PRE	CISIO WWW	N DIGI .surve	<mark>TAL S</mark> ybase.	URVEY	ORS
Project	Name			dshire O	
	awing Nam 9 - MBS	e			
Drawing FIRST I	g Title FLOOR PL	AN			
Client		+1/		Date	
Manto	n Proper	Ly		30/08/202	.5
Manto Drawn I		necked By	SB Co	Scale A1 @ 1:50	
Drawn B SB - DT	By Ch SB centation	ecked By - HA	SB Co SB914 Level Dat GPS	Scale A1 @ 1:50 de R 49 -)
Drawn B SB - DT Grid Ori	By Ch SB centation	ecked By - HA	SB914	Scale A1 @ 1:50 de R 49 -)

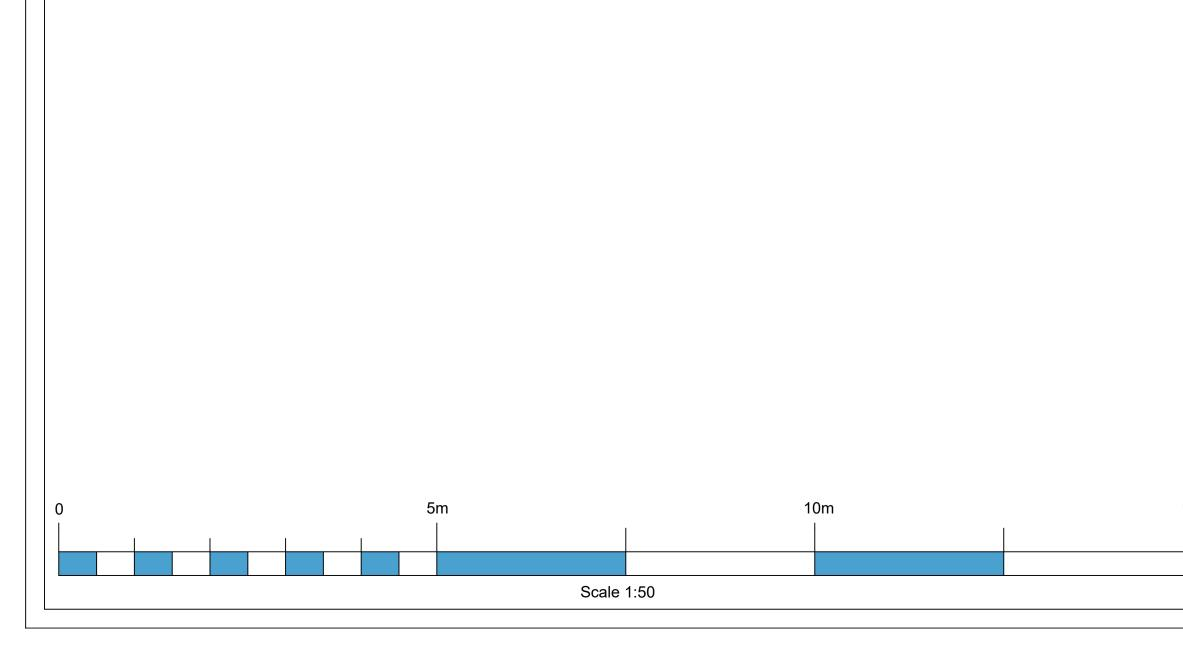


OPOGRAPHICAL		UTILITIES	LASER SCAN		
Notes:					
			NORTH	VEST	
		٨	5 5	$ \setminus $	NORTHEAST
Ł		×	SOUTHINES		
4	Oubuilding 1			50	JTHEAST .
Rev	• • C	omments		By Chl	d Date
					-
					-
C					
21	JR			5A3)E
PRE	WWW	.surve	ybase.		
Bath Project	WWW : 01225 3 Name	.survey 14370 - I	ybase. London:	co.uk : 02039 0	66892
Bath Project Gables CAD Dra	WWW 01225 3 Name Cottage, awing Nam	.survey 14370 - I	ybase. London:	co.uk : 02039 0	66892
Bath Project Gables CAD Dra SB914	WWW 01225 3 Name Cottage, awing Nam 9 - MBS	2.SUIVey 14370 - 1 , Churchi e	ybase. London:	co.uk : 02039 0	66892
Bath Project Gables CAD Dra SB914 Drawing SECON Client	WWW 01225 3 Name Cottage, awing Nam 9 - MBS g Title	Churchi e PLAN	ybase. London:	co.uk : 02039 0	66892 X7 6NL
Bath Project Gables CAD Dra SB914 Drawing SECON Client	WWW 01225 3 Name Cottage, awing Nam 9 - MBS g Title ID FLOOR n Proper By Ch	Churchi e PLAN	ybase. London:	CO.UK 02039 0 dshire O2 dshire O2 Date 30/08/202 Scale A1 @ 1:50 de R	66892 X7 6NL
Bath Project Gables CAD Dra SB914 Drawing SECON Client Manto Drawn E SB - DT	WWW 01225 3 Name Cottage, awing Nam 9 - MBS g Title 1D FLOOR n Proper By Ch SB entation	Churchi c Churchi e PLAN ty ecked By s - HA	/base. _ondon: II, Oxfor	CO.UK 02039 0 dshire O dshire O Date 30/08/202 Scale A1 @ 1:50 de 19 R	66892 X7 6NL

DRAWING POSITION DATUM





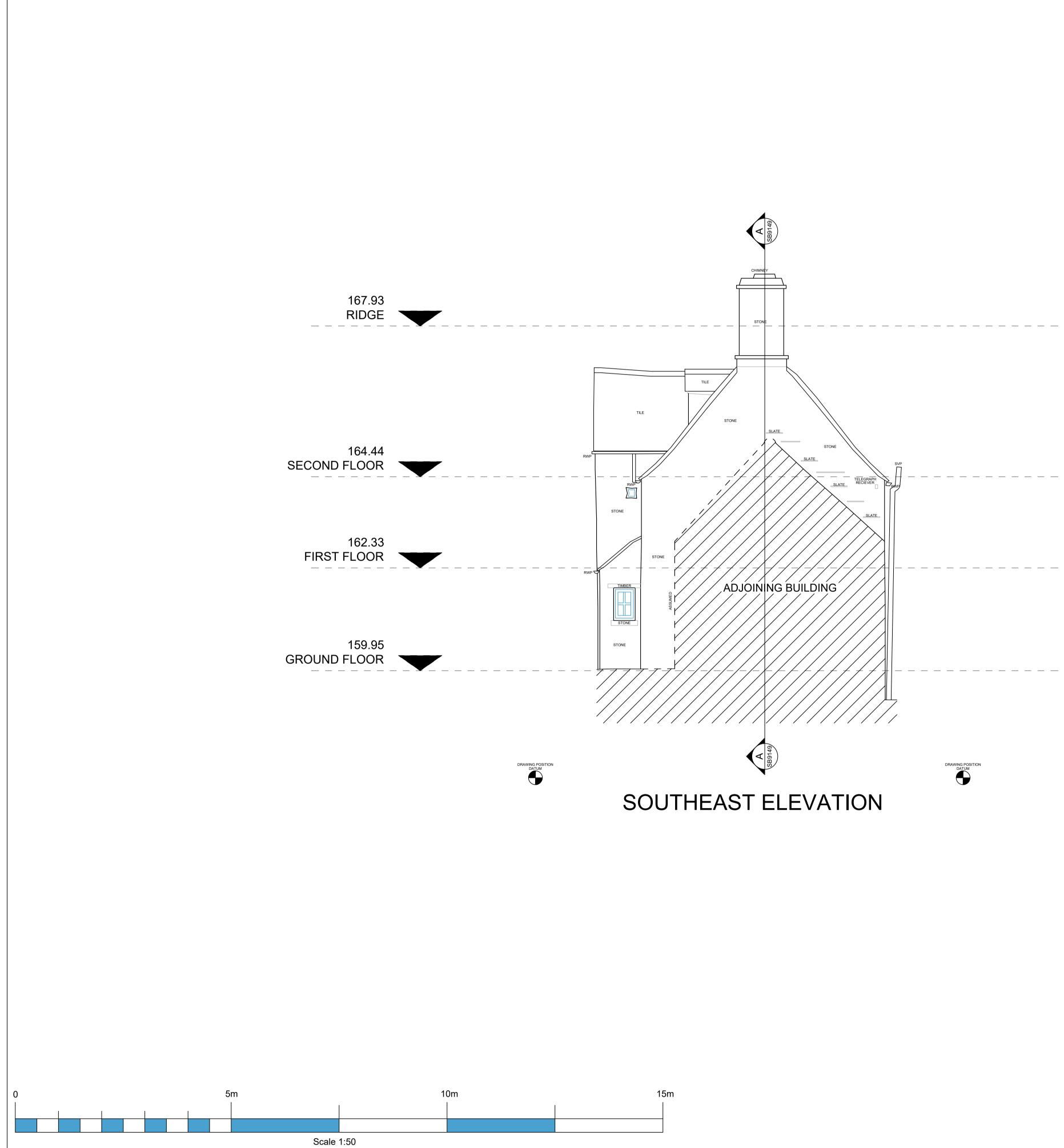




тородгарнісац		UTILITIES	LASER SCAN		Q D O D UAV
Notes:					
			NORTH	NEST	
		٨	5		MORTHEAST
ž	The second secon	N N	SOUTHMES	$\left\{ \begin{array}{c} \\ \\ \\ \end{array} \right\}$	
4	S Oubuilding 1			501	THEAST
Rev	•	omments		By Chk	d Date
					-
					-
	CISIOI		TAL S	BAS URVEY .co.uk	
Project	: 01225 3 Name	14370 - I	ondon	: 02039 00	
	awing Nam			rdshire O>	
SB914 Drawing ROOF					
Client	on Proper	ty		Date 30/08/202	3
Drawn		ecked By	SB Co		evision
SB - DT Grid Or ARBITR	ientation	S - HA	Level Da GPS		
	ions are to be cheo se scaled, and only			is drawing must no	t A
Tree species and s		e not guaranteed, and	l if critical should b	e verified by an arboricu	llturist. Tree spreads



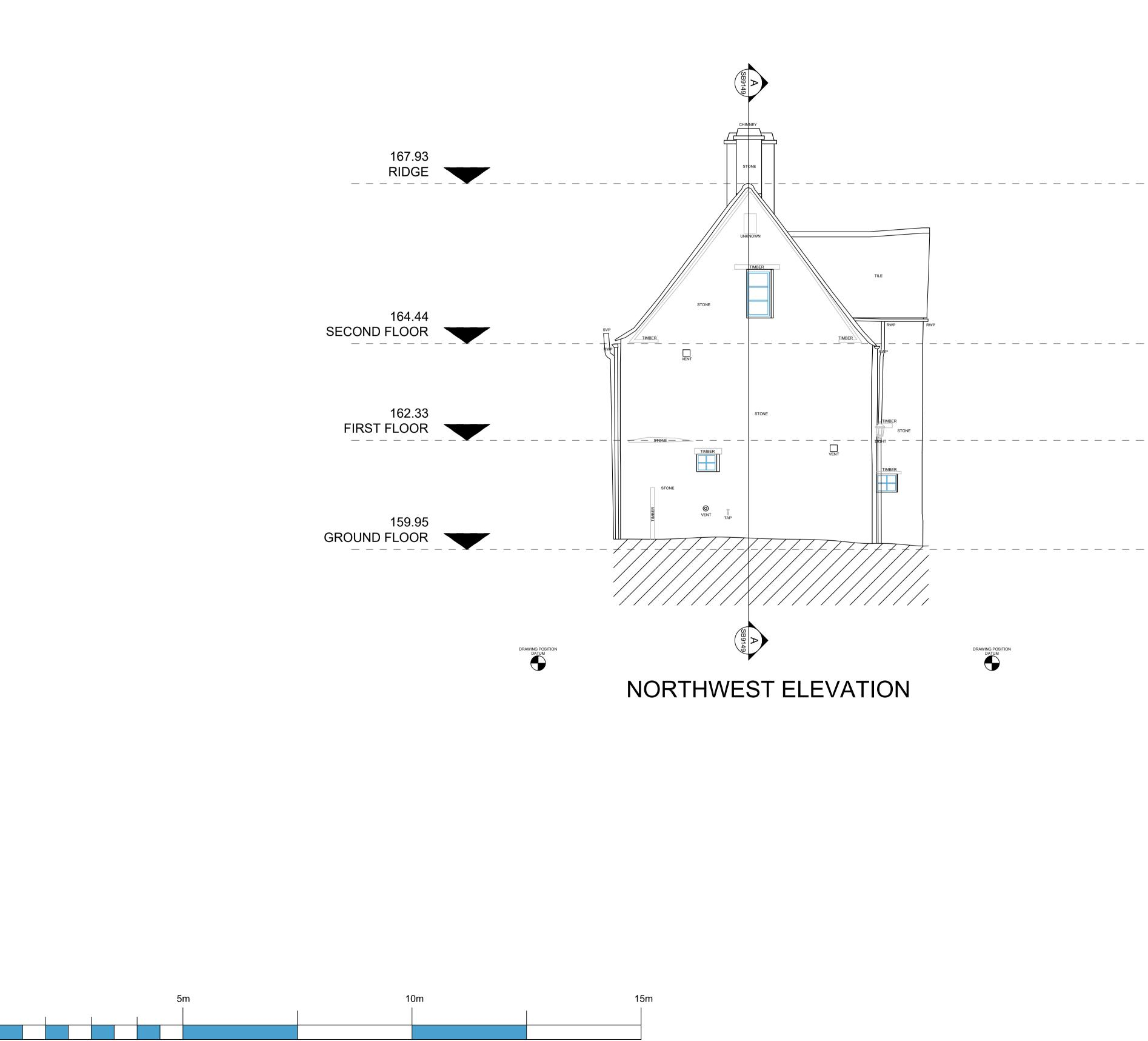
		UTILITIES	LASER SCAN		Q P O LAV
Notes:					
			NORTHV		NORTHEAST
	•		SOUTHMES	Gables ottage	e linst
ž	Subuilding 2			500	THEAST
	•				
Rev	С	omments		By Chk	d Date
					-
CI					
PRE	CISION WWW	surve	<mark>TAL S</mark> /base.	CO.UK	ORS
Project	Name			dshire OX	
	awing Nam 9 - MBS	e			
Drawing NORTH	; Title IEAST ELE	EVATION	r		
Client Manto	n Proper	ty		Date 30/08/202 Scale A1 @ 1:50	
Drawn E SB - DT		ecked By - HA	SB Co SB914	de Re	evision
Grid Ori ARBITR	entation ARY	Site OS (Level Dat GPS	tum	
	ons are to be chec e scaled, and only	written dimensio	ons should be re	s drawing must no spected. : verified by an arboricu	



OPOGRAPHICAL		UTILITIES			
Notes:					
			NORTHV	VES	NORT
	،		SOUTHMES	Gables tota	NORTHERST
Ż	Oubuilding 2 Oubuilding 1		-		DUTHEAST
~	•	7			
Rev	С	omments		By Ch	nkd Date
				-	
S	UR	VE	YE	BA	SE
	CISION	surve	TAL S	URVE	
Bath	: 01225 3	-			066892
Project	: 01225 3	14370 - 1	London	: 02039	
Project Gables CAD Dra	: 01225 3 Name	14370 - İ	London	: 02039	
Project Gables CAD Dra SB914	x 01225 3 Name Cottage, awing Nam 9 - MBS	14370 - İ , Churchi e	ll, Oxfor	: 02039	
Project Gables CAD Dra SB914 Drawing SOUTH Client	3 01225 3 Name 5 Cottage, awing Nam 9 - MBS 5 Title	14370 - I , Churchi e	ll, Oxfor	: 02039 dshire (Date 30/08/20 Scale	DX7 6NL
Project Gables CAD Dra SB914 Drawing SOUTH Client Manto	s 01225 3 Name Cottage, awing Nam 9 - MBS g Title IEAST ELE n Proper	14370 - I , Churchi e EVATION ty	London	: 02039 dshire C Date 30/08/20 Scale A1 @ 1:5 de	DX7 6NL
Project Gables CAD Dra SB914 Drawing SOUTH Client Manto	s 01225 3 Name Cottage, awing Nam 9 - MBS g Title IEAST ELE n Proper By Ch SB entation	14370 - I , Churchi e EVATION ty becked By s - HA	London	: 02039 dshire (Date 30/08/20 Scale A1 @ 1:: 49	DX7 6NL

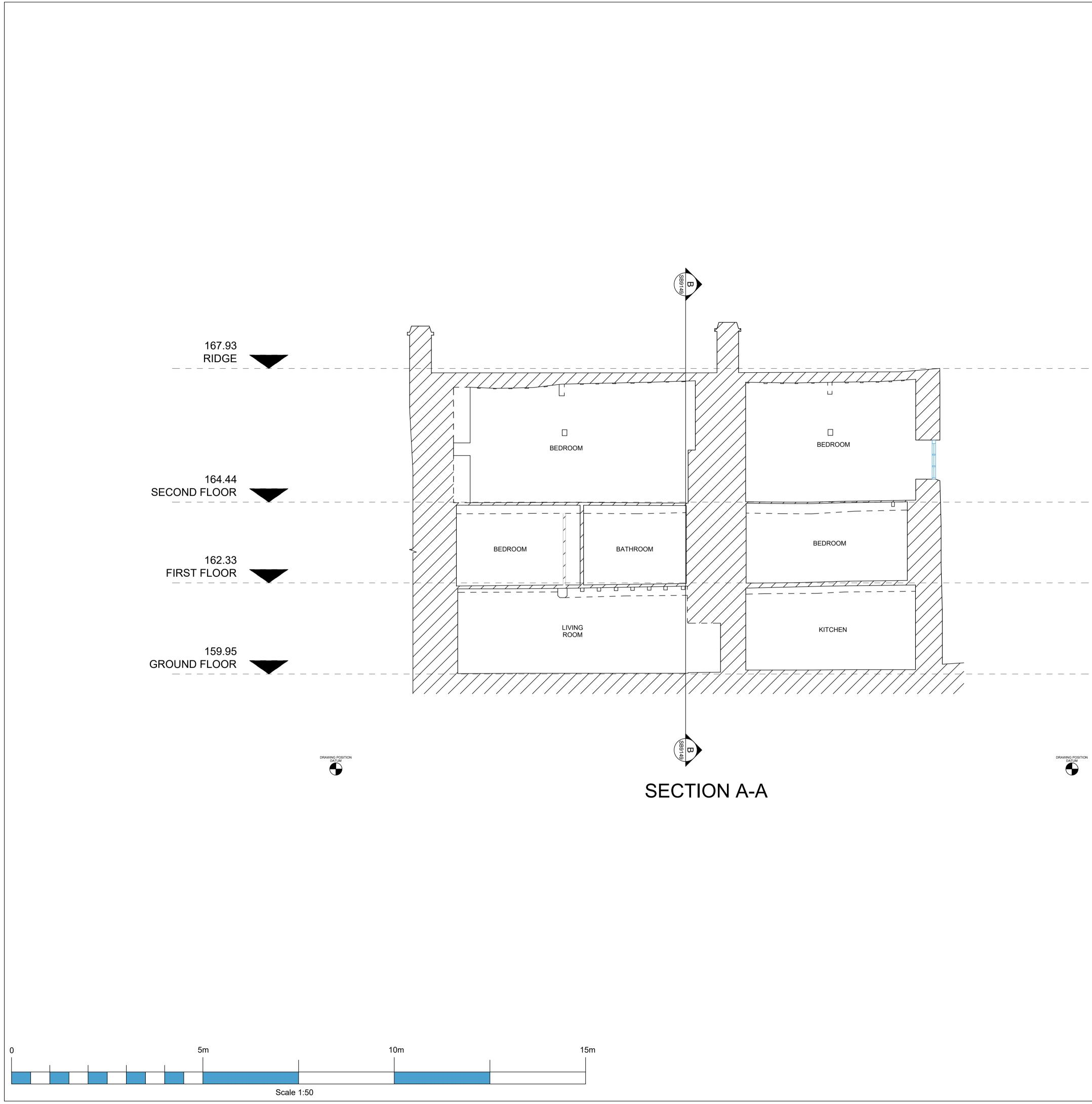


OPOGRAPHICAL		UTILITIES	LASER SCAN			
Notes:						
			~H	NEST		
			• NOBTH			ORTHEAST
2	The station of the state of the	N	SOUTHMES	Gables		
2	Coubuilding 1				SOUT	TEAST
Rev	•	ammonto		Dv. (Chkd	Date
	(omments		By (- - -	- - -
				-	-	-
SI	UR [°]			2 A	S	F
PRE	CISIO	surve	TAL S ybase	.co.uk	EYC	D R S
Project Gables	Name Cottage	, Churchi	ill, Oxfo	rdshire	OX7	6NL
	awing Nam 9 - MBS	e				
	; Title IWEST EL	EVATIO	N	Data		
Client Manto	n Proper	ty		Date 30/08/2 Scale A1 @ 1		
Drawn E SB - DT		ecked By - HA	SB Cc SB91	ode		ision
Grid Ori ARBITR	entation ARY		e Level Da GPS	tum		
	ons are to be chee					

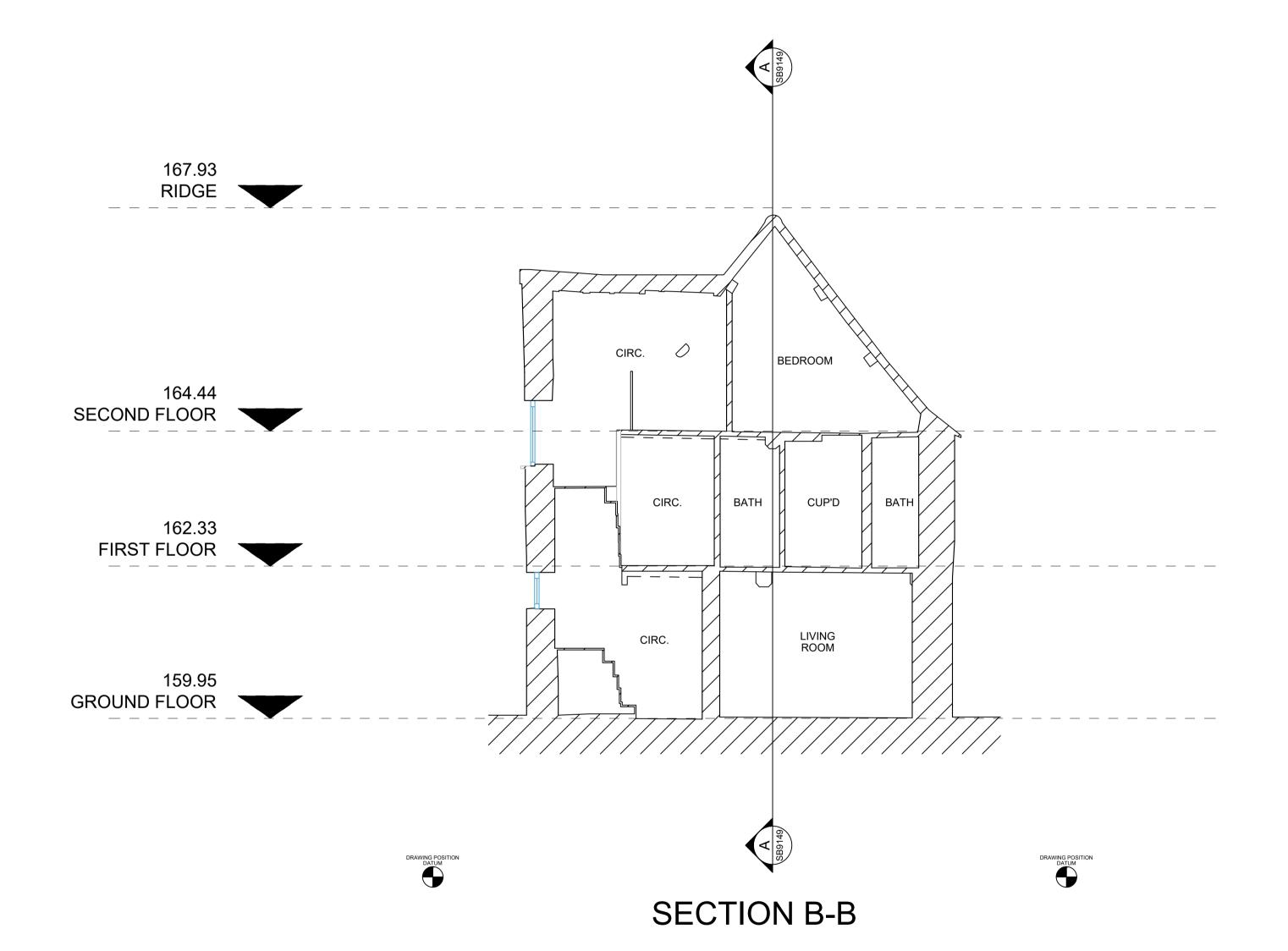


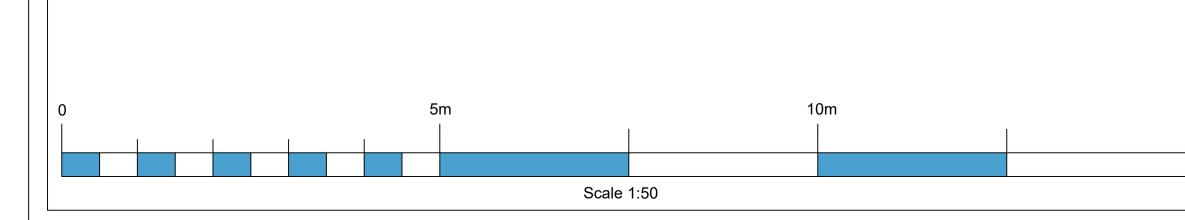


COPOGRAPHICAL		UTILITIES	LASER SCAN		
Notes:					
				-51	
			NORTHY		NORTHEAST
	•		SOUTHMES	Gables ottage	of the second
Ľ	Oubuilding 2 Oubuilding 1			500	THEAST
	•				
Rev	C	omments		By Chk	d Date
					-
C					
PRE	CISION WWW	surve	<mark>TAL S</mark> ybase.		ORS
Project	Name			dshire OX	
	wing Nam 9 - MBS	e			
Drawing NORTH	; Title IWEST EL	EVATIO	N		
Client Manto	n Proper	ty		Date 30/08/202 Scale	
Drawn E SB - DT		ecked By - HA	SB Co SB914		evision
Grid Ori ARBITR	entation ARY	Site OS	Level Dat GPS	um	
	ons are to be chec e scaled, and only			s drawing must no spected.	t 🚹

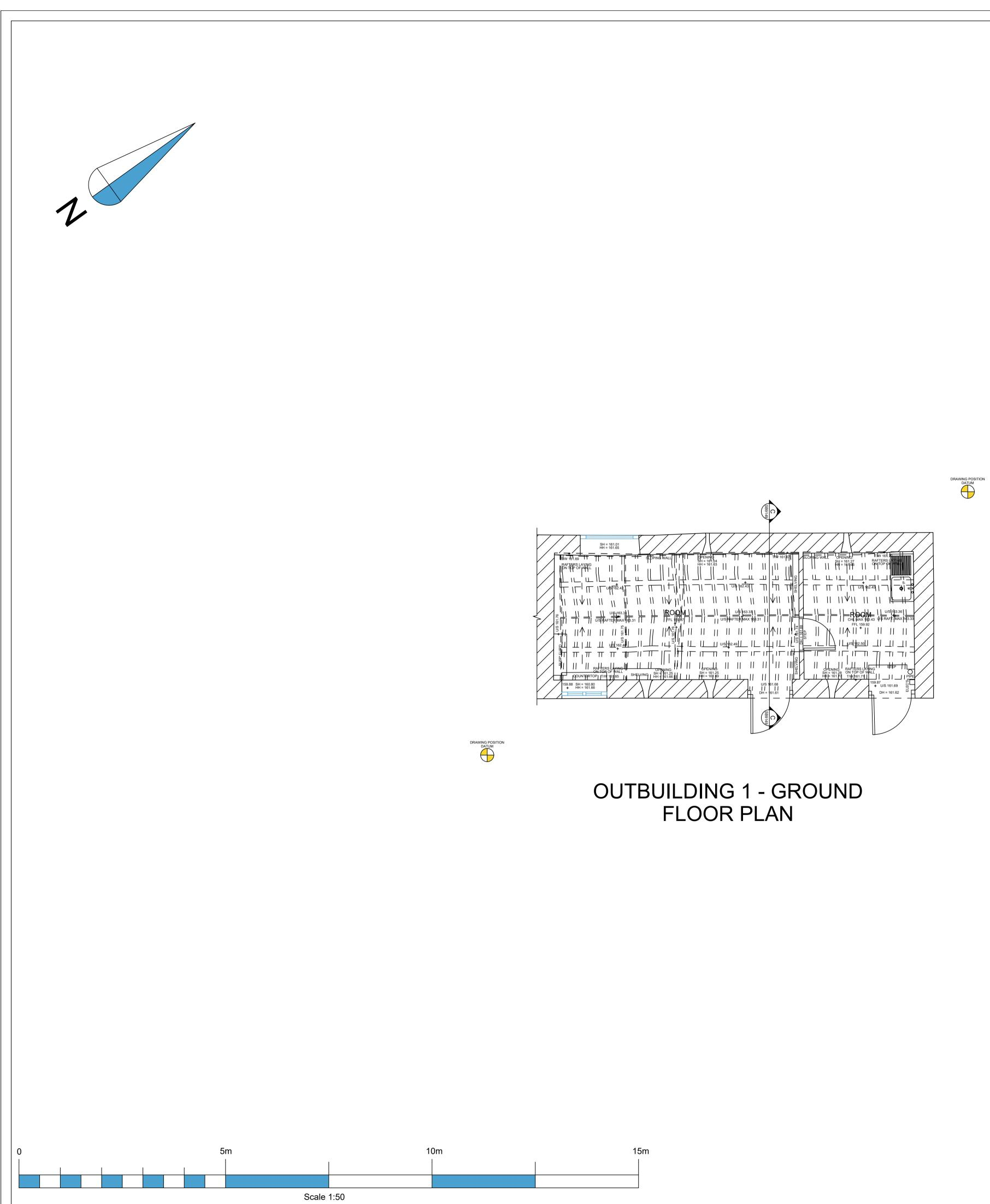


ородгарнісац		UTILITIES			
Notes:					
			· NOBTHW	VEST	K
	5	\bigwedge	SOUTHWES	Gables Gottage	NORTHEAST
ž		×	ES	501	THEAST
4					
Rev	C	omments		By Chk	d Date
				· · ·	-
			D		
				BAS	
		.surve	ybase.	URVEY co.uk : 02039 0	
Project Gables		, Churchi	ill, Oxfor	dshire O>	(7 6NL
	awing Nam 9 - MBS	e			
	g Title DN A-A		r		
Client Mantc	on Proper	ty		Date 30/08/202 Scale A1 @ 1:50	
Drawn I SB - DT	-	ecked By 8 - HA	SB Co SB914	de Re	evision
Grid Or ARBITR	ientation ARY		e Level Dat GPS	tum	
		11			11

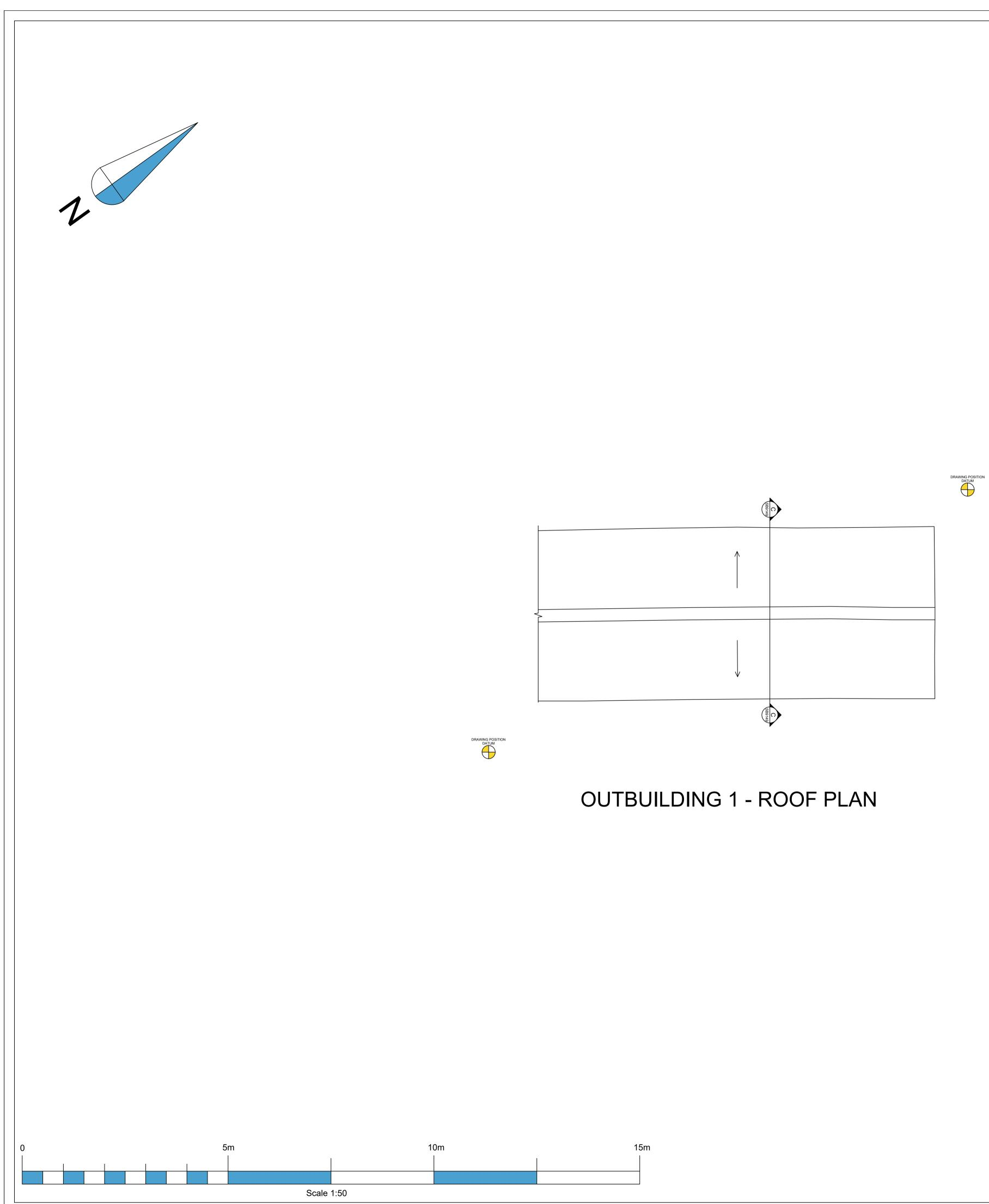




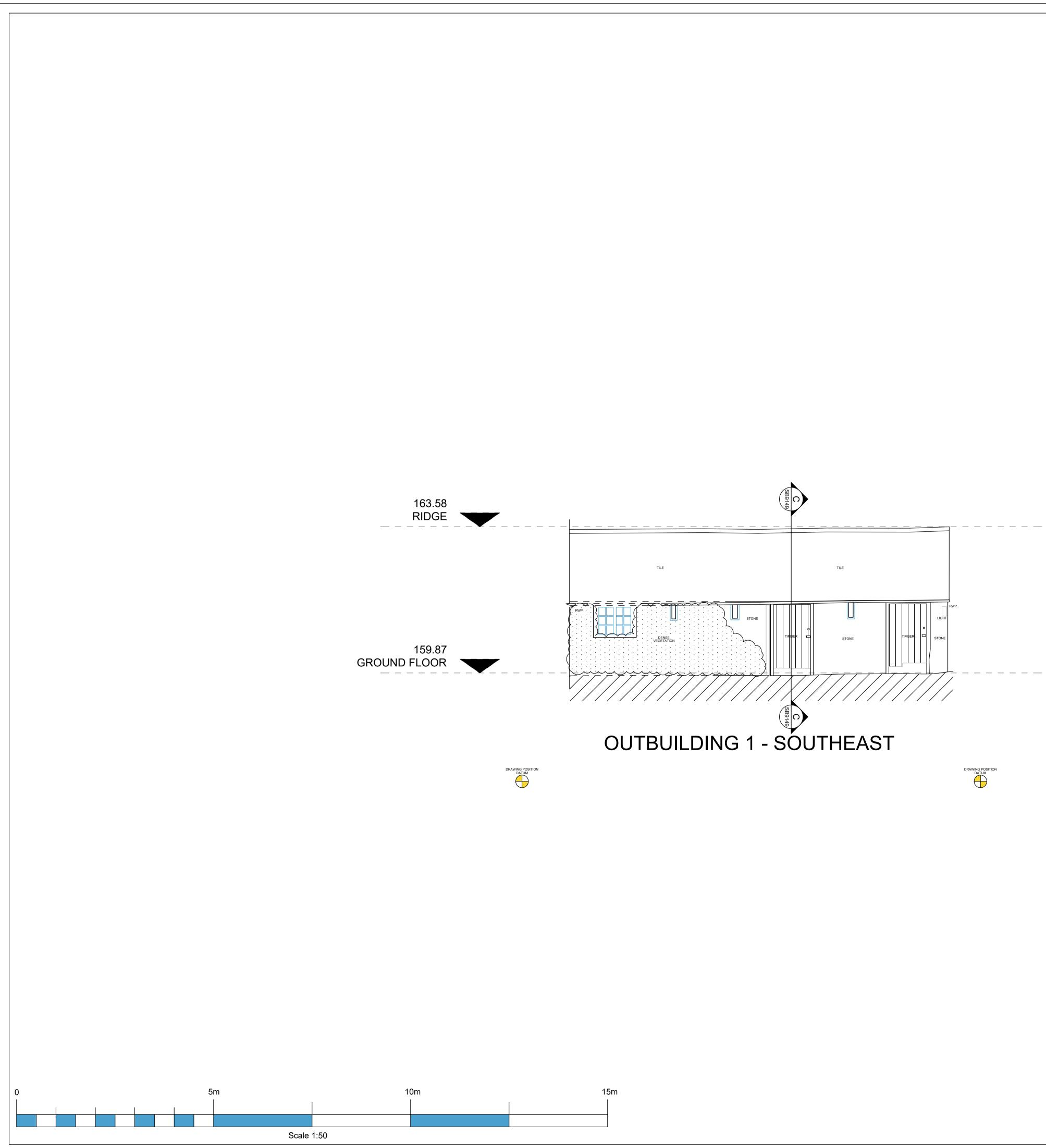
OPOGRAPHICAL		UTILITIES	LASER SCAN		
Notes:					
			NORTHV	VEST	
		٨	SOUTHNES	Gables ottage	NORTHEAST
ų.		× ▼	HMES		THEAST
4	Oubuilding			501	J.
Rev	•	omments		By Chk	d Date
				· ·	-
					-
S	UR'	VE	YE	BAS	SE
PRE	CISIO WWW	surve	<mark>тац s</mark> ybase.	URVEY	ORS
Project Gables		, Churchi	ill, Oxfor	dshire O	(7 6NL
	awing Nam 9 - MBS	e			
Drawing SECTIC	g Title ON B-B				
Client Manto	on Proper	ty		Date 30/08/202 Scale	
Drawn I SB - DT	-	ecked By 5 - HA	SB Co SB914		evision
Grid Or ARBITR	ientation ARY		e Level Dat GPS	tum	
All dimens					




· Northwest · Nor	OPOGRAPHICA		UTILITIES	LASER SCAN		
Image: Second state of the second s	Notes:					
Image: Second state of the second s						
Image: Second state of the second s						
Image: Second state of the second s						
Image: Second state of the second s						
Image: Second state of the second s						
Image: Second state of the second s						
Image: Second state of the second s						
Image: Second state of the second s						
N N Southerstown Rev Comments By Chick Date N N N N Rev Comments By Chick Date N N N N Rev Comments By Chick Date N N N N N N N N N N N N N N N N N N N N N N N N N N N				NOBTH	NEST	NOR
Rev Comments By Chkd Date Image: Superstand Image: Superstand Image: Superstand Image: Superstand age: Superstand Image: Superstand Image: Superstand Image: Superstand Image: Superstand Image: Superstand Image: Superstand Image: Superstand Image: Superstand Image: Superstand Image: Superstand Image: Superstand		5		SOUTHMES	Gables dottage	THE ISI
Image: Section of the sec	3	Jee _			50	JTHEAST
Image: Section of the sec		•				
PRECISION DIGITAL SURVEYORS WWW.SURVEYbASE.CO.UK Bath: 01225 314370 - London: 02039 066892 Project Name Gables Cottage, Churchill, Oxfordshire OX7 6NL CAD Drawing Name SB9149 - MBS Drawing Title OUTBUILDING 1 - GROUND FLOOR PLAN Client Manton Property Date 30/08/2023 Scale A1 @ 1:50 Drawn By SB - DT Checked By SB - HA SB Code SB9149 Revision - Grid Orientation ARBITRARY SI the Level Datum OS GPS	Rev	C	omments		By Chk	d Date
PRECISION DIGITAL SURVEYORS WWW.SURVEYbASE.CO.UK Bath: 01225 314370 - London: 02039 066892 Project Name Gables Cottage, Churchill, Oxfordshire OX7 6NL CAD Drawing Name SB9149 - MBS Drawing Title OUTBUILDING 1 - GROUND FLOOR PLAN Client Manton Property Date 30/08/2023 Scale A1 @ 1:50 Drawn By SB - DT Checked By SB - HA SB Code SB9149 Revision - Grid Orientation ARBITRARY SI the Level Datum OS GPS					 	-
PRECISION DIGITAL SURVEYORS WWW.SURVEYbASE.CO.UK Bath: 01225 314370 - London: 02039 066892 Project Name Gables Cottage, Churchill, Oxfordshire OX7 6NL CAD Drawing Name SB9149 - MBS Drawing Title OUTBUILDING 1 - GROUND FLOOR PLAN Client Manton Property Date 30/08/2023 Scale A1 @ 1:50 Drawn By SB - DT Checked By SB - HA SB Code SB9149 Revision - Grid Orientation ARBITRARY SI the Level Datum OS GPS						-
PRECISION DIGITAL SURVEYORS WWW.SURVEYbASE.CO.UK Bath: 01225 314370 - London: 02039 066892 Project Name Gables Cottage, Churchill, Oxfordshire OX7 6NL CAD Drawing Name SB9149 - MBS Drawing Title OUTBUILDING 1 - GROUND FLOOR PLAN Client Manton Property Date 30/08/2023 Scale A1 @ 1:50 Drawn By SB - DT Checked By SB - HA SB Code SB9149 Revision - Grid Orientation ARBITRARY SI the Level Datum OS GPS						
PRECISION DIGITAL SURVEYORS WWW.SURVEYbASE.CO.UK Bath: 01225 314370 - London: 02039 066892 Project Name Gables Cottage, Churchill, Oxfordshire OX7 6NL CAD Drawing Name SB9149 - MBS Drawing Title OUTBUILDING 1 - GROUND FLOOR PLAN Client Manton Property Date 30/08/2023 Scale A1 @ 1:50 Drawn By SB - DT Checked By SB - HA SB Code SB9149 Revision - Grid Orientation ARBITRARY SI the Level Datum OS GPS	S				RΔG	SE
Project Name Gables Cottage, Churchill, Oxfordshire OX7 6NL CAD Drawing Name SB9149 - MBS Drawing Title OUTBUILDING 1 - GROUND FLOOR PLAN Client Manton Property Client Manton Property Date 30/08/2023 Scale A1 @ 1:50 Drawn By SB - DT Checked By SB - DT Checked By SB - HA SB Code SB9149 Checked By SB - HA Site Level Datum OS GPS	PRE	ECISION WWW	surve	TAL S ybase	.co.uk	(O R S
SB9149 - MBS Drawing Title OUTBUILDING 1 - GROUND FLOOR PLAN Client Manton Property Example 2008/2023 Scale A1 @ 1:50 Drawn By SB - DT Checked By SB - HA SB Code SB 9149 Revision - Grid Orientation ARBITRARY Site Level Datum OS GPS	Project	Name				
OUTBUILDING 1 - GROUND FLOOR PLAN Client Manton Property Date 30/08/2023 Scale A1 @ 1:50 Drawn By SB - DT Checked By SB - HA SB Code SB 9149 Revision - Grid Orientation ARBITRARY Site Level Datum OS GPS Aldimensions are to be checked on site where applicable. This drawing must not			e			
Manton Property 30/08/2023 Scale A1 @ 1:50 Drawn By SB - DT Checked By SB - HA SB Code SB9149 Revision - Grid Orientation ARBITRARY Site Level Datum OS GPS -		-	l - GROU	ND FLO	OR PLAN	
A1 @ 1:50 Drawn By SB - DT Grid Orientation ARBITRARY All dimensions are to be checked on site where applicable.This drawing must not		on Proper	ty		30/08/202	23
Grid Orientation ARBITRARY Site Level Datum OS GPS		-			A1 @ 1:50	
	Grid O	rientation	Site	Level Da		
· · · · · · · · · · · · · · · · · · ·	All dimen					ot



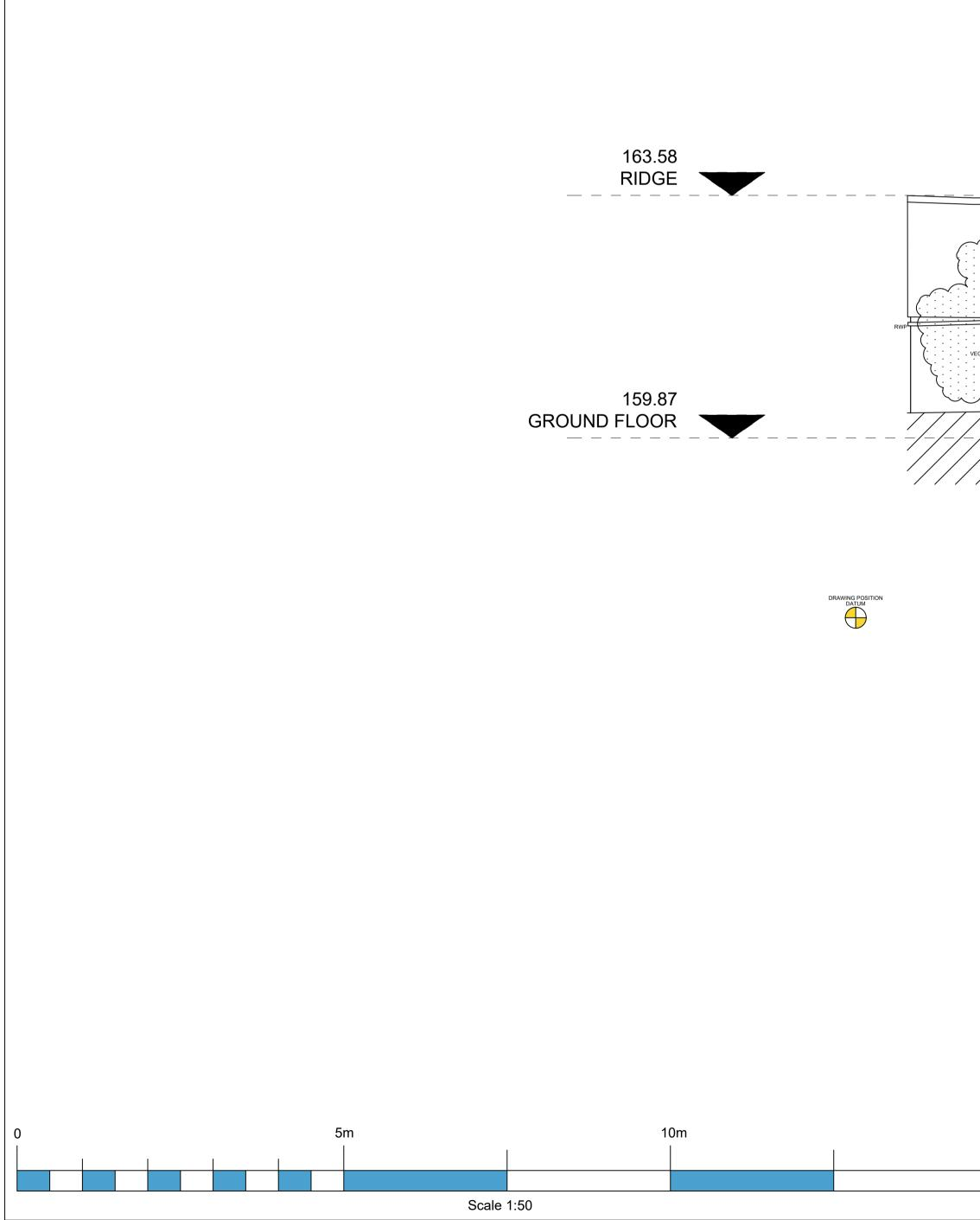
COPOGRAPHICAL		UTILITIES	LASER SCAN		
Notes:					
			NORTHV	VEST	
		\wedge	SOUTHWEST	Gables cottage	NORTHEAST
Ł		× ×	AMES		JTHEAST .
4	Oubuilding			50	
Rev	C	omments		By Chk	d Date
					-
					-
SI	UR'	VE	YE	BAS	SE
PRE	CISION WWW	N DIGI Survey	<mark>TAL S</mark> ybase.	URVEY	ORS
Project Gables		, Churchi	ll, Oxfor	dshire O	K7 6NL
Gubics					
CAD Dra	awing Nam 9 - MBS	e			
CAD Dra SB9149 Drawing OUTBU	9 - MBS		PLAN	Data	
CAD Dra SB914 Drawing OUTBU Client	9 - MBS Title	L - ROOF	PLAN	Date 30/08/202 Scale A1 @ 1.50	
CAD Dra SB914 Drawing OUTBU Client	9 - MBS ; Title JILDING 1 n Proper	L - ROOF	PLAN	30/08/202 Scale A1 @ 1:50 de R	
CAD Dra SB914 Drawing OUTBL Client Manto Drawn E SB - DT	9 - MBS Title JILDING 1 n Proper By Ch SB entation	L - ROOF ty necked By s - HA Site	SB Co	30/08/202 Scale A1 @ 1:50 de 49)

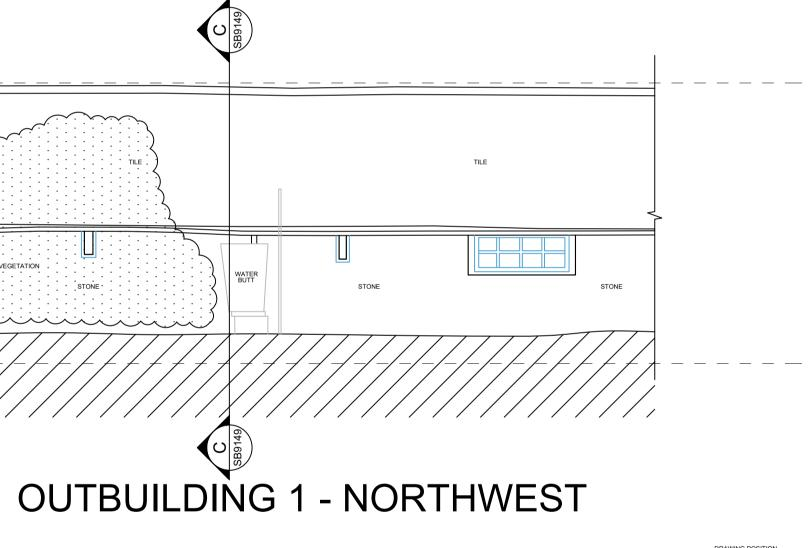


		UTILITIES	LASER SCAN		Q D O UAV
Notes:					
			NORTHV	VEST	
		\wedge	SOUTHMEST	Gables tottage	NORTHEAST
ž		× ×	INES		THEAST .
4	Oubuilding			50	
Rev	C	omments		By Chk	d Date
				· ·	-
			D		
S	UR	VE	YE	BAS	SE
	CISION WWW	N DIGI Survey 14370 - I	<mark>TAL S</mark> ybase.	urvey co.uk	ORS
Bath	. 01220 0		London	02039 0	66892
Project		, Churchi			
Project Gables	Name				
Project Gables CAD Dra SB914 Drawing OUTBI	Name s Cottage, awing Nam 9 - MBS	e	ll, Oxfor	dshire O>	(7 6NL
Project Gables CAD Dra SB914 Drawing OUTBI	Name s Cottage, awing Nam 9 - MBS g Title	e L - SOUTI	ll, Oxfor	dshire O LEVATION Date 30/08/202 Scale	(7 6NL N
Project Gables CAD Dra SB914 Drawing OUTBI	Name s Cottage, awing Nam 9 - MBS g Title UILDING 1 on Proper	e L - SOUTI	ll, Oxfor	dshire O LEVATION Date 30/08/202 Scale A1 @ 1:50 de R	(7 6NL N
Project Gables CAD Dra SB914 Drawing OUTBI Client Manto Drawn I SB - DT	Name s Cottage, awing Nam 9 - MBS g Title UILDING 1 on Proper By Ch SB ientation	e L - SOUTI ty ecked By s - HA Site	II, Oxfor HEAST E	dshire O> LEVATION Date 30/08/202 Scale A1 @ 1:50 de 19	(7 6NL N

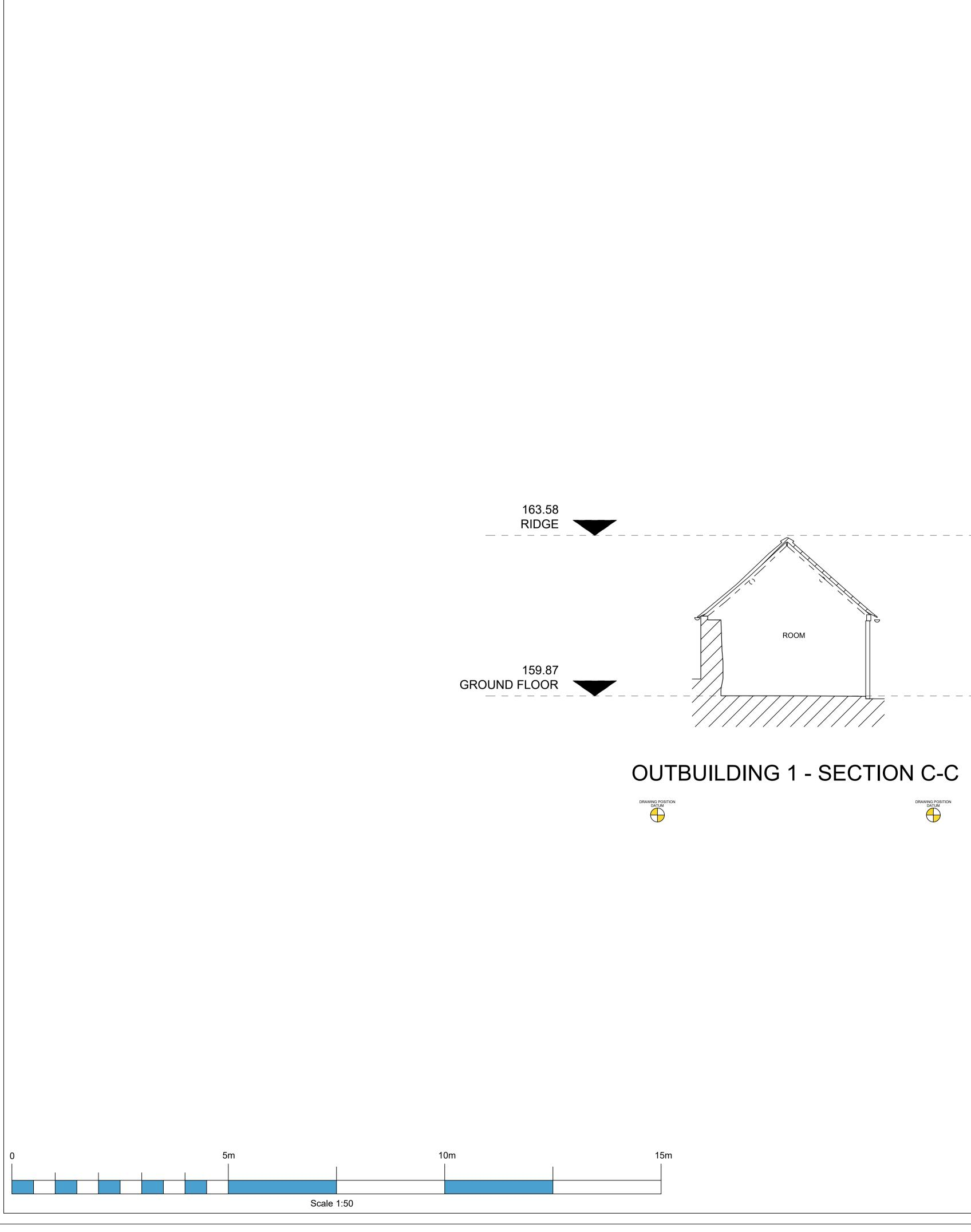


OPOGRAPHICAL		UTILITIES	LASER SCAN		
Notes:					
			NORTHW	VEST	
		\wedge	SOUTHMEST	Gables cottage	NORTHEAST
Į		×	IMEST		UTHEAST .
4	Oubuilding 1			5-	
Rev	C	omments		By Chk	d Date
					-
					-
C	UR	VE	YE	RΔQ	26
PRE	CISION WWW : 01225 3	14370 - I	<mark>TAL S</mark> ybase.	urven co.uk	(ORS
PRE Bath Project	WWW : 01225 3	.surve 14370 - I	TAL S ybase. London:	URVEN CO.UK : 02039 0	66892
PRE Bath Project Gables	WWW : 01225 3 Name	.surve 14370 - I , Churchi	TAL S ybase. London:	URVEN CO.UK : 02039 0	66892
PRE Bath Project Gables CAD Dra SB914	WWW : 01225 3 Name S Cottage, awing Nam 9 - MBS	2.SUIVe 14370 - I , Churchi e	TAL S /base. London:	URVEN CO.UK 02039 0	66892 X7 6NL
P R E Bath Project Gables CAD Dra SB914 Drawing OUTBU	WWW : 01225 3 Name S Cottage, awing Nam 9 - MBS	2.SUrve 14370 - 1 , Churchi e L - NORT	TAL S /base. London:	URVEN CO.UK 02039 0 dshire O dshire O Date 30/08/20 Scale	66892 X7 6NL
P R E Bath Project Gables CAD Dra SB914 Drawing OUTBU	WWW : 01225 3 Name S Cottage, awing Nam 9 - MBS g Title JILDING 1 on Proper By Ch	2.SUrve 14370 - 1 , Churchi e L - NORT	TAL S /base. London:	URVEN CO.UK 02039 0 dshire O dshire O dshire O dshire O dshire O dshire O dshire O dshire O	66892 X7 6NL
P R E Bath Project Gables CAD Dra SB914 Drawing OUTBU Client Manto	WWW : 01225 3 Name S Cottage, awing Nam 9 - MBS g Title JILDING 1 on Proper By Ch SB ientation	ty	TAL S /base. Jondon: II, Oxfor HEAST E	URVEN CO.UK D2039 0 dshire O dshire O Date 30/08/202 Scale A1@1:50 de 19	66892 X7 6NL




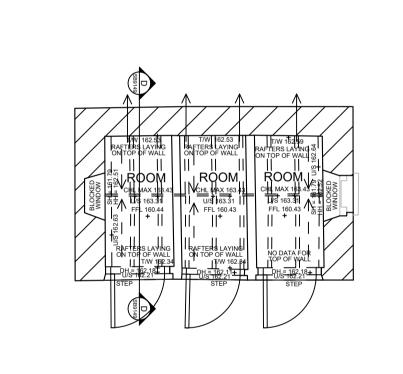


OPOGRAPHICAL		UTILITIES	LASER SCAN			
Notes:						
			NOBTH	NEST		-OR
	،		SOUTHMES	Gables	ottage	ORTHEAST
ł	Securiting 2 Securities of the security of the				SOUT	HEAST .
4	•	li				
Rev	C	Comments		By C	Chkd	Date
				-	-	-
				-	-	-
					I	
C	UR			2 \	C	F
PRE	CISIOI	N DIGI	TAL S ybase	.co.uk	EYC	DRS
Project						
	awing Nam 9 - MBS	e				
Drawing OUTB	g Title JILDING 3	1 - NORT	HWEST	ELEVA	ΓΙΟΝ	
Client	on Proper			Date 30/08/2		
Deci			SB Co	Scale A1@1	-	ision
Drawn l SB - DT	∍y Ch	necked By		ILLER	і кеу	ISION 1
		3 - HA	SB91	49	-	
	ientation	Site		49	-	



OPOGRAPHICAL		UTILITIES	LASER SCAN		
Notes:					
			NORTH	VEST	
		\wedge	SOUTHMEST	Gables Gottage	NORTHEAST
ž.		× ×	MES		UTHEAST .
<	Oubuilding 1			20	
Rev	C	omments		By Chl	d Date
					-
					-
S				SAS	SE
PRE	CISION	N DIGI .surve	<mark>TAL S</mark> ybase.		(ORS
PRE Bath Project	CISION WWW : 01225 3	N DIGI .surve 14370 - I	TAL S /base. London	URVEN CO.UK : 02039 0	66892
P R E Bath Project Gables	CISION WWW : 01225 3 Name	N DIGI SURVE 14370 - I	TAL S /base. London	URVEN CO.UK : 02039 0	66892
P R E Bath Project Gables CAD Dra SB914	CISION WWW : 01225 3 Name s Cottage, awing Nam 9 - MBS	DIGI (.SURVe) 14370 - I , Churchi	TAL S /base. London	URVE CO.UK 02039 0	66892 X7 6NL
P R E Bath Project Gables CAD Dra SB914 Drawing OUTBU	CISION WWW : 01225 3 Name s Cottage, awing Nam 9 - MBS	Churchi e	TAL S /base. London	URVEN CO.UK 02039 0 dshire O dshire O	66892 X7 6NL
P R E Bath Project Gables CAD Dra SB914 Drawing OUTBU	CISION WWW : 01225 3 Name S Cottage, awing Nam 9 - MBS g Title JILDING 1 on Proper	Churchi e	TAL S /base. London	URVE CO.UK 02039 0 dshire O dshire O Date 30/08/20 Scale A1 @ 1:50 de R	66892 X7 6NL
P R E Bath Project Gables CAD Dra SB914 Drawing OUTBU Client Manto	CISION WWW : 01225 3 Name s Cottage, awing Nam 9 - MBS g Title JILDING 1 on Proper By Ch SB	Churchi e L - SECTIO ty s- HA	TAL S /base. London II, Oxfor	URVEN CO.UK D2039 0 dshire O dshire S dshire O dshire S dshire S d	66892 X7 6NL




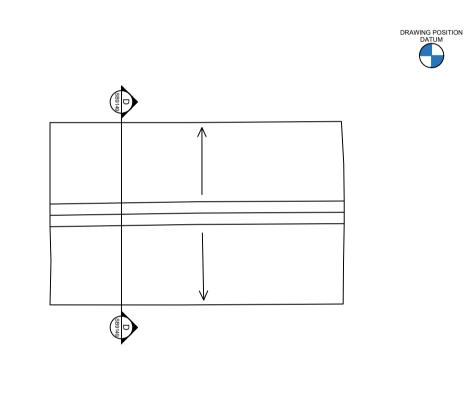


DRAWING POSITION DATUM

OUTBUILDING 2 - GROUND FLOOR PLAN

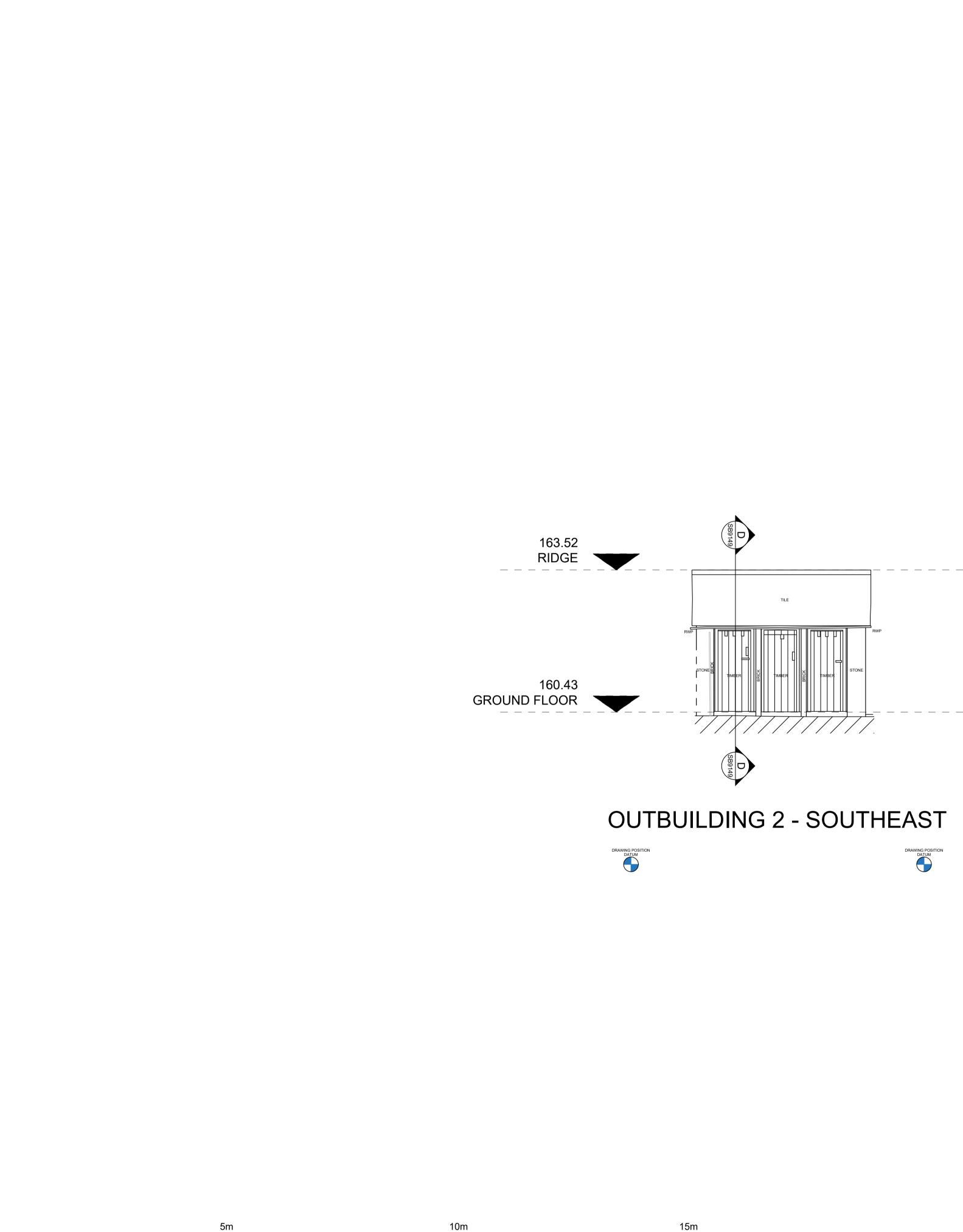
ородгарнісл		UTILITIES	LASER SCAN		Q D O D UAV
Notes:					
			NORTH	VEST	
		٨	5 5		MORTHEAST
	teresting and the second secon	Z	SOUTHMES		
×	Cubuilding			501	THEAST .
Rev	•	omments		Du Chi	d Data
 		omments		By Chk	d Date
					-
		VE surve	TAL S	URVEY	
Project	1: 01225 3 t Name	14370 - 1	London	: 02039 0	
CAD D	rawing Nam				
Drawir	49 - MBS ng Title SUILDING 2	2 - GROU	ND FLO	OR PLAN	
Client	on Proper			Date 30/08/202	3
Drawn		necked By	SB Co		evision
SB - DT Grid O ARBITE	rientation		Level Da GPS		
All dimer	nsions are to be cher be scaled, and only				t
ree species and	d sizes on this drawing and ut the bole, and heights a	e not guaranteed, and	d if critical should be	e verified by an arboricu	Ilturist. Tree spreads





OUTBUILDING 2 - ROOF PLAN

OPOGRAPHICAL		UTILITIES	LASER SCAN		
Notes:					
			NOBTH	VEST	
		\wedge	SOUTHMEST	Gables cottage	NORTHEAST
Ł		$\overset{\triangleleft}{\searrow}$	MEST		THEAST .
4	Oubuilding			50	
Rev	C	omments		By Chk	d Date
					-
			D		
SI	JR	VE	YE	BAS	SE
		N DIGI .survey 14370 - I	ybase.	.co.uk : 02039 0	
Project Gables		, Churchi	ll, Oxfor	dshire O	(7 6NL
SB9149	awing Nam 9 - MBS	e			
Drawing OUTBL Client	; Title JILDING 2	2 - ROOF	PLAN	Date	
Manto	n Dronor	+.,			
	ii Proper	ιy		30/08/202 Scale A1 @ 1:50	
Drawn E SB - DT	3y Ch	ecked By	SB Co SB914	Scale A1 @ 1:50 ode R	
Drawn E SB - DT	By Ch SB entation	ecked By 8 - HA		Scale A1 @ 1:50 de R 49 -)



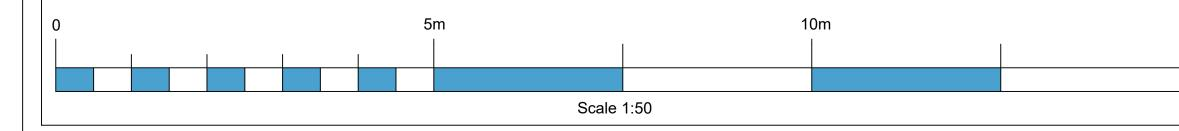
Scale 1:50

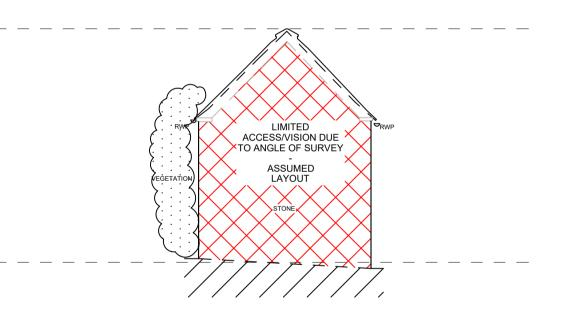
		UTILITIES			
Notes:					
			NORTH	VEST	
		٨	5		MORTHEAST
, ,	Theorem and the second	N	SOUTHMES	$\left\{ \begin{array}{c} \\ \\ \\ \end{array} \right\}$	
4	Cubuilding 1			501	THEAST .
	•				
Rev	C	omments		By Chk	d Date
					-
	CISION	VE DIGI .survey	TAL S	BAS	
Project	: 01225 3 Name	14370 - 1	London	: 02039 0	
	s Cottage, awing Nam		II, Oxfor	dshire O>	(7 6NL
Drawin				LEVATION	
Client	on Proper			Date 30/08/202	
Drawn	By Ch	ecked By	SB Cc	Scale A1 @ 1:50 de	evision
SB - DT	ientation	- HA Site	Level Da	- 49	
All dimens	ions are to be chec		e applicable.Th	is drawing must no	t (
ł	be scaled, and only		ons should be re	espected.	

163.52 _____RIDGE

_ _

160.43 GROUND FLOOR

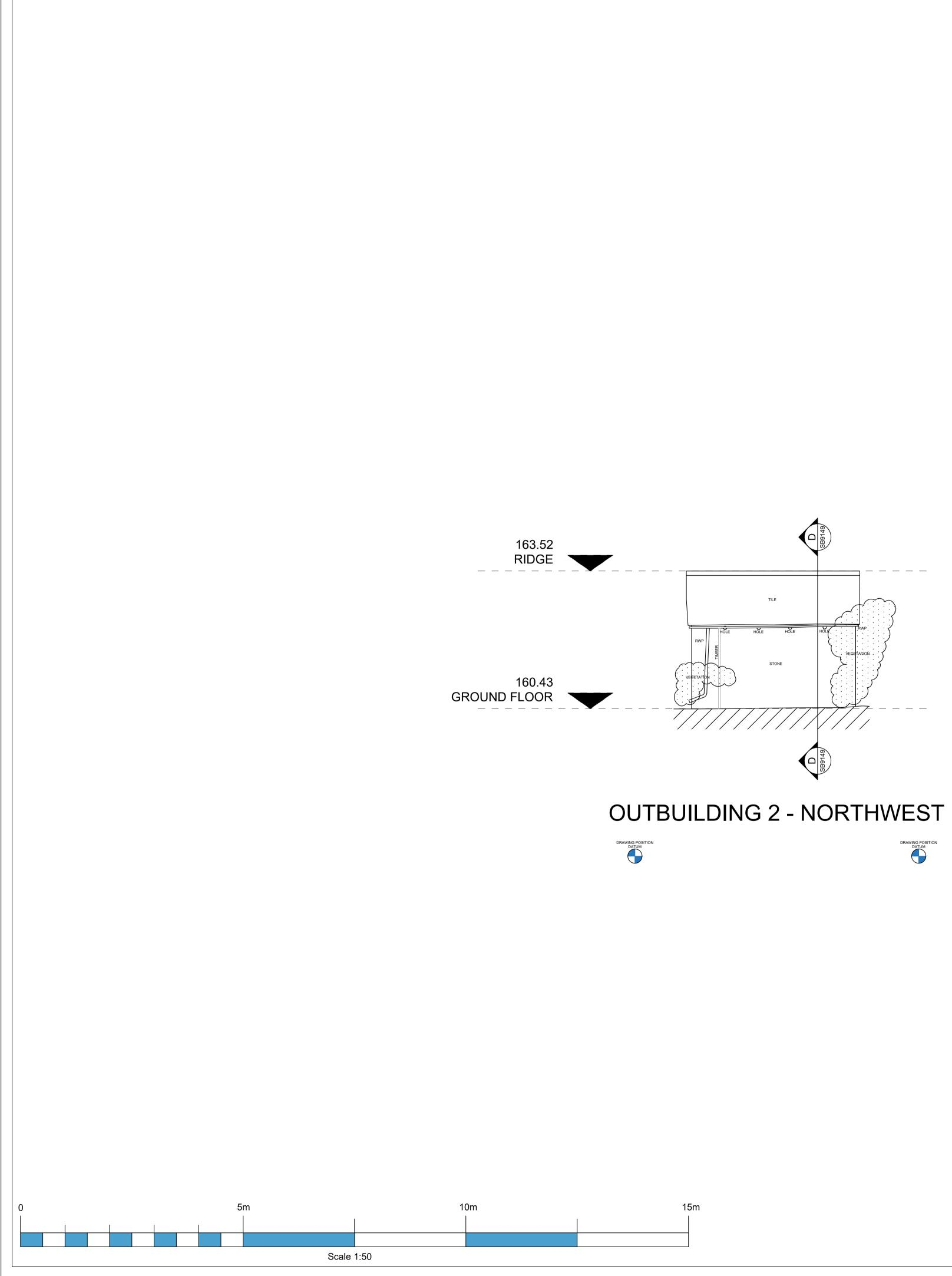




OUTBUILDING 2 - SOUTHWEST



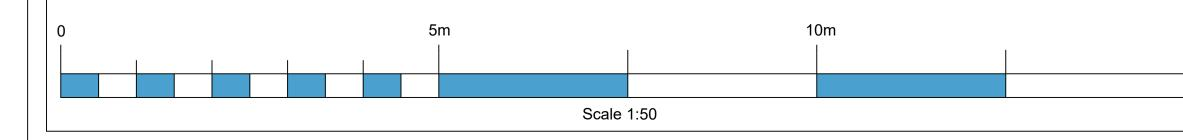
OPOGRAPHICAL		UTILITIES	LASER SCAN		Q P O UAV
Notes:					
			NORTHV	VEST	
		\wedge	SOUTHMEST	Gables cottage	NORTHEAST
ł		× ×	IMEST		THEAST
4	Outbuilding			5-	
Rev	C	omments		By Chk	d Date
				· ·	-
			D		
S	UR	VE	YE	BAS	SE
PRE	CISIO	N DIGI .surve	<mark>TAL S</mark> ybase.	URVEY co.uk	ORS
Project	Name s Cottage	, Churchi	ll, Oxfor	dshire O	(7 6NL
Project Gables			ll, Oxfor	dshire O	(7 6NL
Project Gables CAD Dr SB914 Drawing OUTBI	s Cottage, awing Nam 9 - MBS	e		ELEVATIO	
Project Gables CAD Dr SB914 Drawing OUTBI	s Cottage, awing Nam 9 - MBS g Title	e 2 - SOUTI		ELEVATIO Date 30/08/202 Scale	N
Project Gables CAD Dr SB914 Drawing OUTBI	s Cottage, awing Nam 9 - MBS g Title UILDING 2 on Proper	e 2 - SOUTI		ELEVATIO Date 30/08/202 Scale A1 @ 1:50 de R	N
Project Gables CAD Dr SB914 Drawing OUTBI Client Manto Drawn SB - DT	s Cottage, awing Nam 9 - MBS g Title UILDING 2 on Proper By Ch SB ientation	e 2 - SOUTI ty ecked By s - HA Site	HWEST I	ELEVATIO Date 30/08/202 Scale A1 @ 1:50 de 19	N

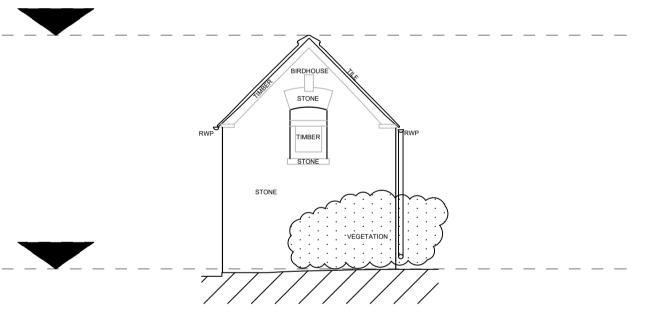


OPOGRAPHICAL		UTILITIES	LASER SCAN			
Notes:						
			NORTH	NEST	4	
		٨	5	$\langle \rangle$		NORTHEAST
Į.		× ×	SOUTHINES	Gables		
<	Oubuilding			K	500	THEAST
Rev	C	comments		Ву	Chkd	Date
				-	-	-
				-	-	-
S	UR		YF	RΔ	S	F
PRE	CISIO	surve	TAL S ybase	<mark>URV</mark> .co.ul	<mark>Е Ү</mark> <	ORS
Project Gables	Name S Cottage	, Churchi	ill, Oxfo	rdshire	OX	7 6NL
SB914	awing Nam 9 - MBS	e				
Drawing OUTB	g Title JILDING 2	2 - NORT	HWEST		τιοι	N
Client Manto	n Proper	ty		Date 30/08/ Scale		3
Drawn I SB - DT		necked By 8 - HA	SB Co SB91			vision
1	11				1	• •
Grid Or ARBITR	ientation ARY		Level Da GPS	itum		

163.52 _____RIDGE

160.43 GROUND FLOOR





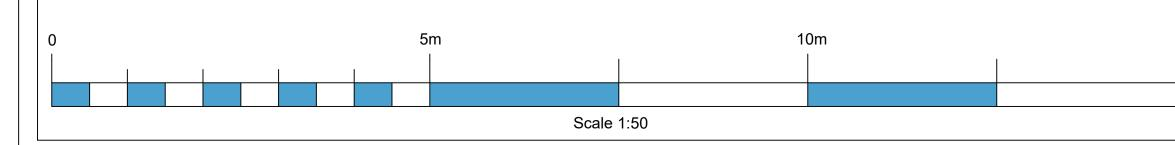
OUTBUILDING 2 - NORTHEAST

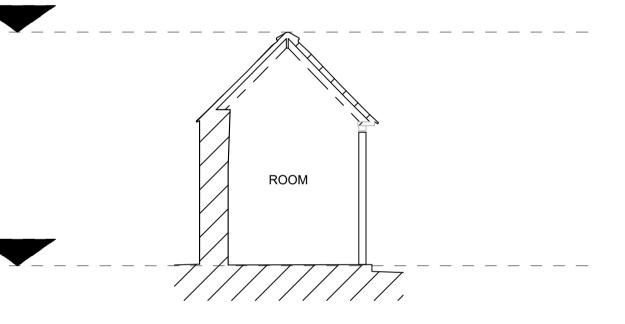
DRAWING POSITION DATUM DATUM

OPOGRAPHICAL		UTILITIES	LASER SCAN			
Notes:						
			NORTH	NEST		NO
	6		SOUTHMES	Gables	fottage	NORTHEAST
Į.	Cubuilding 2 Oubuilding 1		ٽن ن		500	THEAST
4	•	7				
Rev	С	Comments		Ву	Chkd	Date
				-	-	-
				-	-	-
C	UR			7 A	C	
PRE	CISIOI WWW	surve	TAL S ybase	<mark>URV</mark> .co.ul	E Y <	ORS
Project	Name Cottage					
	awing Nam 9 - MBS	e				
Drawing OUTB	g Title JILDING 2	2 - NORT	HEAST E	ELEVAT	ION	
Client	n Proper			Date 30/08/		
				Scale A1 @ 1	.:50	
Drawn l SB - DT		necked By	SB Co	ode	Re	vision
		3 - HA	SB91		-	
	ientation	Site	Level Da GPS		_	



160.43 GROUND FLOOR





OUTBUILDING 2 - SECTION D-D



OPOGRAPHICA		UTILITIES	LASER SCAN		
Notes:					
			NORTH	WEST	
		٨	5	$ \setminus $	NORTHEAST
č	Toursday 2	Z	SOUTHME		
4	Oubuilding			50	UTHEAST
	•				
Rev	C	comments		By Chl	d Date
					-
<u>.</u>					
		VE survey	TAL S	SURVE	
Project	1: 01225 3	14370 - 1	London	: 02039 0	
	s Cottage,		II, Oxfo	rdshire O	X7 6NL
Drawin	-			ΕΙΕΥΛΤΙΟ	
Client	UILDING 2			Date 30/08/202	
Drawn	By Ch	necked By	SB Co	Scale A1 @ 1:50 ode) evision
SB - DT	rientation	S - HA	Level Da	-49	
All dimen	sions are to be chee	cked on site wher	e applicable.Tl		ot 🔨
	be scaled, and only sizes on this drawing are	written dimensio	ons should be r	be verified by an arbori	