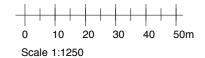
# BOULDNOR ROAD Cedar Lodge

### LOCATION PLAN

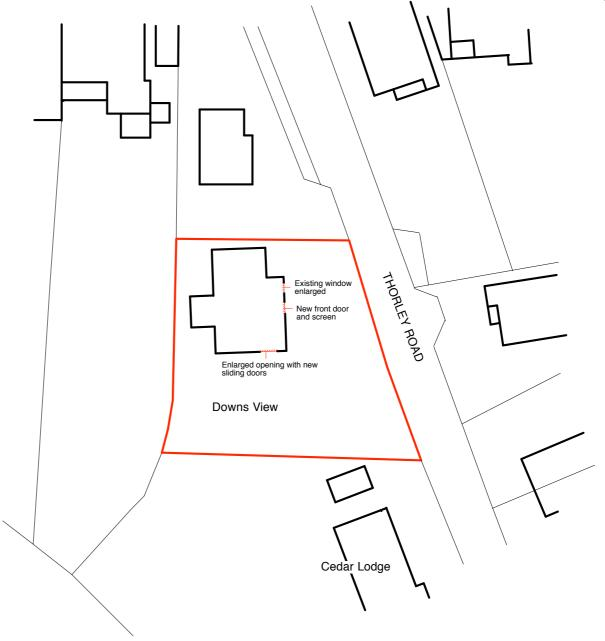
Scale1/1250

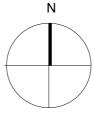
Reproduced from the Ordnance Survey's map with the permission of the Controller of Her Majesty's Stationery Office, (c) Crown Copyright, Licence no AR 100010016.



NOTE
Contractors must verify all dimensions on site
before work is commenced.
Scaled dimensions must not be used.
This drawing is copyright and must not be
reproduced without prior permission of Peter Ferns
Architecture Limited

HEALTH AND SAFETY
Contractor to refer to the requirements of the CDM
(2015) Regulations with respect to the Construction
Phase Plan and HSE Notification.
Clients, Designers and Builders all have duties
under the Regulations.





## **BLOCK PLAN**

Scale 1/500

Reproduced from the Ordnance Survey's map with the permission of the Controller of Her Majesty's Stationery Office, (c) Crown Copyright, Licence no AR 100010016.



Scale Bar 1/500

# Location Plan

Client Mr & Mrs Rust

Yarmouth Isle of Wight

Block &

Proposed Alterations Downs View Thorley Road

Project

Title

Drawing no.1557/03

Date Oct. '23



### Peter Ferns Architecture LTD

Whitegates Building Medina Yard Arctic Rd Cowes I.W. PO31 7PG Tel: 01983 248866 email: peterfernsarchitecture@gmail.com