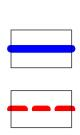


Responsibility is not accepted for errors made by others in scaling from this drawing. All construction information should be taken from figured dimensions only.

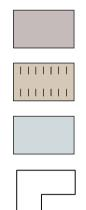
## Key:



Cardiff City Council ownership boundary

Development Redline boundary (Initial Phase)

### Hard Landscape



Proposed Hard surface Proposed tarmac footpath Proposed Bike Store Proposed secure covered bike store for 102 bikes Proposed Hard Surface Proposed permeable tarmac MUGA

Existing site buildings retained during Phase 2 & 3

#### Soft Landscape

•								
			0	•				

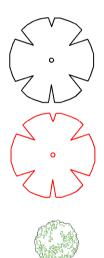
- 📏 -

**Proposed Sports field** Proposed grass rugby/football pitch and cricket nets **Proposed wildflower** Proposed species rich wetland grass seed mix to SUDS and redline boundary **Amenity grass** Hard wearing seed mix

**Lighting LED,** For details refer to engineers drawings

Lighting LED column mounted, For details refer to engineers drawings

**CCTV,** For details refer to engineers drawings

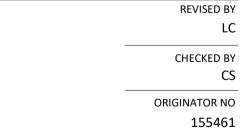


Existing site trees

Removed tree

Proposed tree

PL PL02 17/11/2023 For Reserved Matters Planning Application PL PL01 10/11/2023 For Client Comments STATUS REV DATE DESCRIPTION CLIENT





www.stridetreglown.com PROJECT

Cardiff City Council

Fitzalan High School Pitches Lawrenny Avenue

# DRAWING TITLE Proposed Site Plan of Pitches - Phase 1 (To accommodate phased demolition works)

STATUS CODE		SCALE	
PL : Authorized and accepted	1:500@A1		
DRAWING USAGE:			
PROJECT - ORIGINATOR - VOLUME - LEVEL - TYPE - ROLE - CLASS NUM	STATUS _ REVISION		
155461-STL-XX-00-DR-L-XXXX-9005	PL_PL02		