

0m 10m 20m 30m 40m 50m VISUAL SCALE 1:500 @ A2

0m 25m 50m 75m 100m 125m

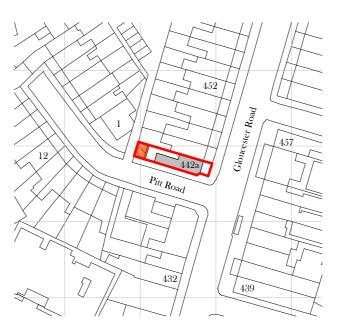
VISUAL SCALE 1:1250 @ A2



Ordance Survey,(c) Crown Copyright 2023. All rights reserved. Lic. no 100022432


## Block Plan


1:500



Location Plan

1:1250





## URPOSE OF ISSUE PLANNING

PROJECT

Garage demolition & construction of an outbuilding @ 442a Gloucester Road, Bishopston, Bristol BS7 8NY

TITI

Location and Block Plan

CLIENT

Mr Vincent Hancock

DRAWN BY	SCALE (@A2)	DATE
AB	As indicated	Nov 23'
DRAWING NUMBER		REV
PL.01		