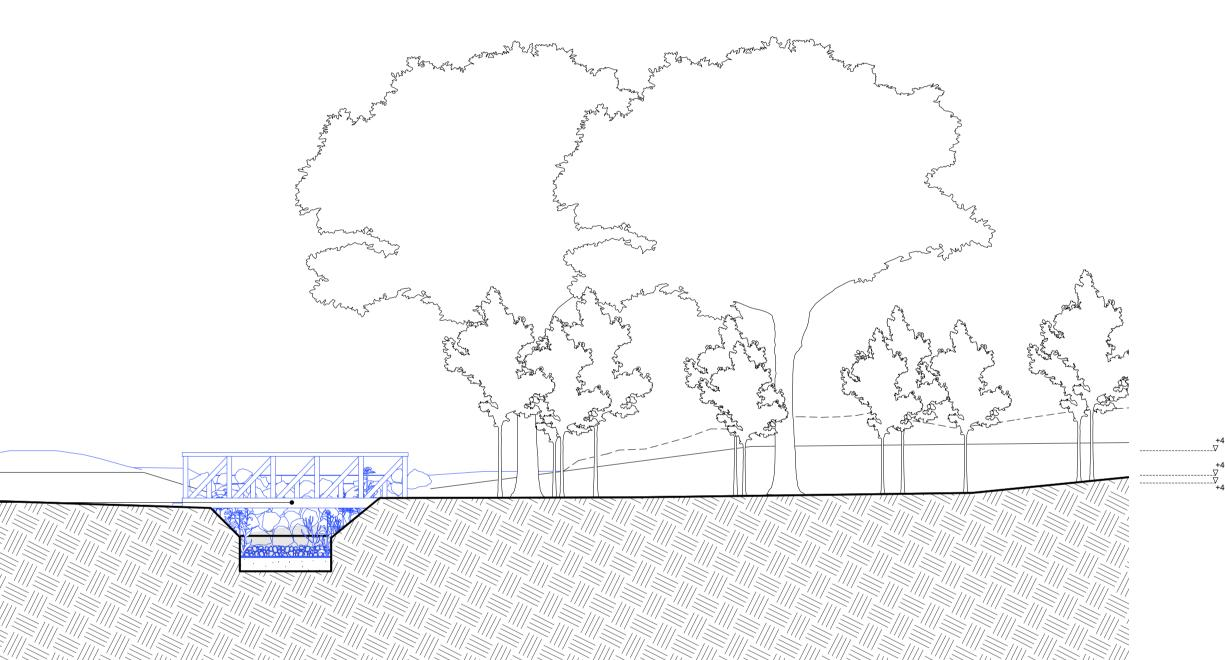

PROPOSED FOOTBRIDGE -



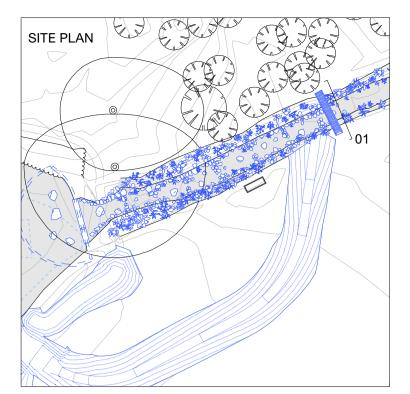
PROPOSED NORTH-EAST ELEVATION 1:100 (A1) / 1:200 (A3)

0m 4m		
Do not scale off this drawing. This drawing is to be read with all other contract documents. Any discrepancies are to be reported to the Architect. At construction status, this drawing remains design intent only. All information to be checked by contractor for site accuracy and fit. Drawings are subject to statutory approvals and site surveys.	NOTES:	- 12.12.23 Issued for Plan
L		









KEY:

PROPOSED WORKS

+41.250 AOD PROPOSED TOP OF BUNDS ∇ +40.600 AOD PROPOSED WEIR CREST .♡ +40.400 AOD LAKE WATER LEVEL

Takero Shimazaki Architects 6a Peacock Yard, Iliffe Street London SE17 3LH t 020 7928 9171 mail@t-sa.co.uk www.t-sa.co.uk SOUTH ORMSBY LAKE AND WEIR JOB NO. 441.27 DRAWING NAME PROPOSED ELEVATION DRAWING STATUS PLANNING
 DATE
 SCALE
 DRAWN
 CHECKED
 NUMBER
 REV.

 12.12.23
 1:100 (A1) / 1:200 (A3)
 JM
 JF
 441.27_1300