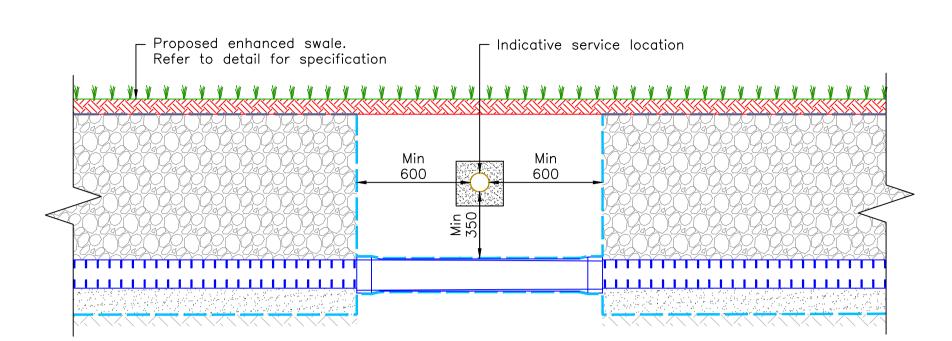
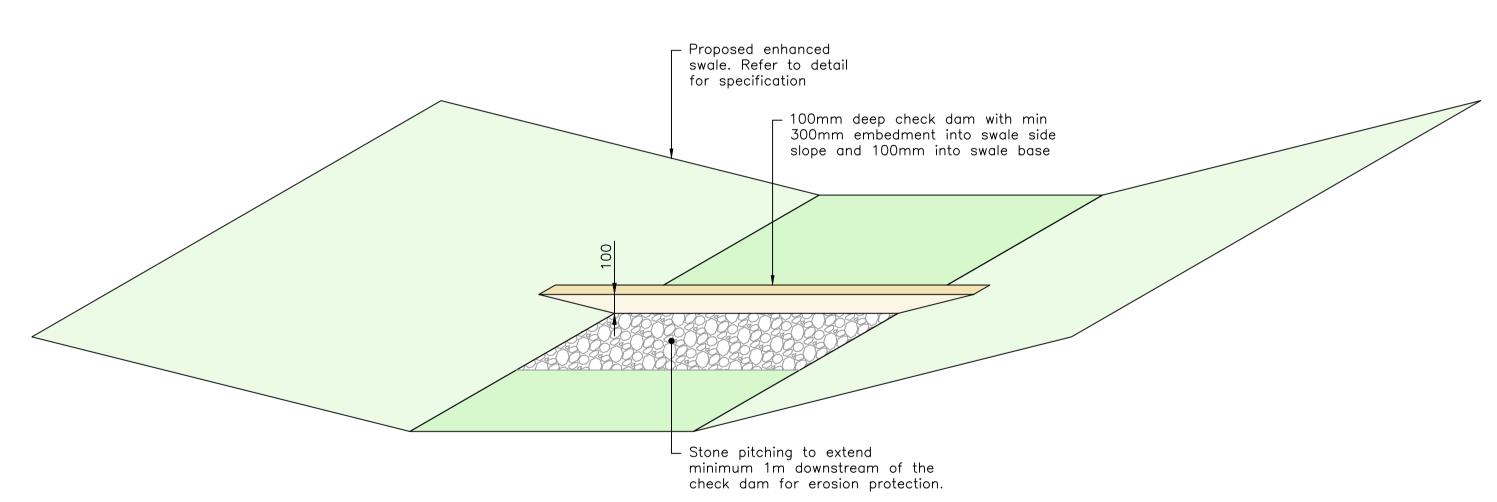


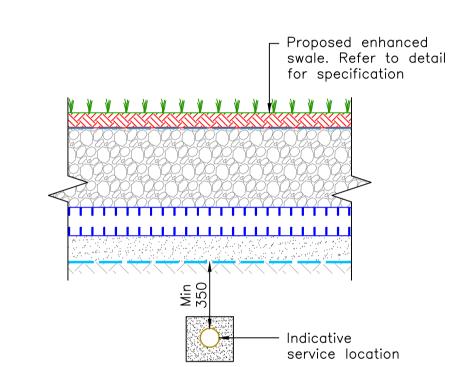
Typical Cross Section Through Enhanced Swale
Scale 1:20



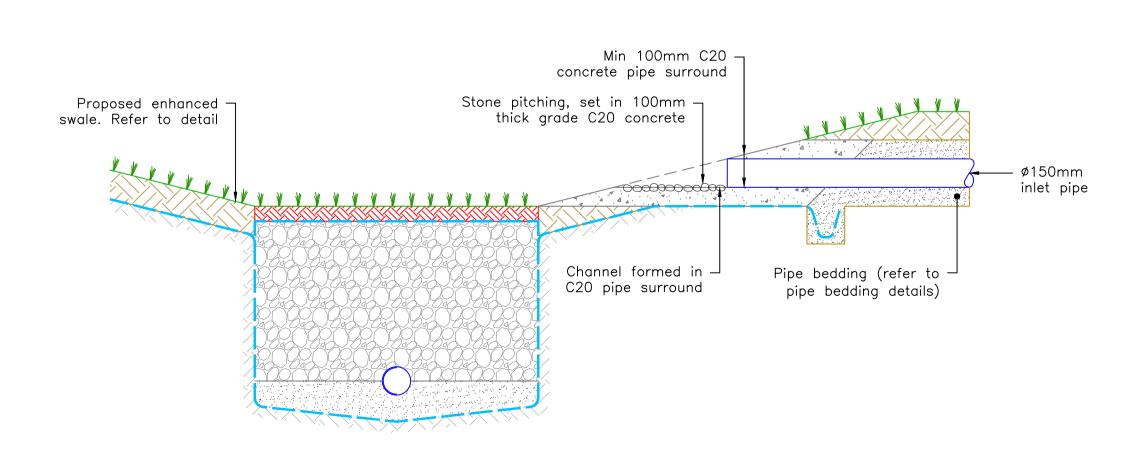
Indicative Service Crossing Through Enhanced Swale



Typical Swale Check Dam Detail



Indicative Service Crossing Beneath Enhanced Swale



Typical Section Through Outfall to Swale Scale 1:20

Do not scale from this drawing.

SAFETY HEALTH AND ENVIRONMENTAL INFORMATION

IN ADDITION TO THE HAZARD/RISKS NORMALLY ASSOCIATED WITH THE TYPES OF WORK DETAILED ON THIS DRAWING, NOTE THE FOLLOWING RISKS AND INFORMATION.

RISKS LISTED HERE ARE NOT EXHAUSTIVE. REFER TO DESIGN ASSESSMENT FORM NO. DAFO1

CONSTRUCTION:

LIVE PRIMARY ROUTE TRAFFIC (B9039). UTILITIES TO BE DIVERTED/PROTECTED

DEMOLITION:
NONE THAT WOULD NOT BE APPARENT TO A COMPETENT CONTRACTOR

FOR INFORMATION RELATING TO USE, CLEANING AND

MAINTENANCE SEE THE HEALTH AND SAFETY FILE. IT IS ASSUMED THAT ALL WORKS WILL BE CARRIED OUT BY

A COMPETENT CONTRACTOR WORKING, WHERE APPROPRIATE,

## <u>Notes:</u>

. Do not scale from this drawing, only written dimensions are to be used.

TO AN APPROVED METHOD STATEMENT.

- 2. This drawing is to be read in conjunction with all architectural and engineering drawings, details and specifications.
- All work to comply with Highland Council's Roads and Transport Guidelines for New Developments.
- Road signs and markings to be in accordance with the Traffic Signs Regulations And General Directions
- 5. Any discrepancies should be reported to the engineer immediately so clarification can be sought.
- 6. For clarity this drawing should only be printed and read in colour.



Cabot Highlands

Upgraded Access Typical Drainage Construction Details Sheet 2 of 2

Scale at A1:	Status:	
As Shown	Road Construction Consent	
Drawn:	Checked:	Approved:
HF	AH	AKF
Date: 23/10/2023	Date: 23/10/2023	Date: 23/10/2023

154163-PC-2111