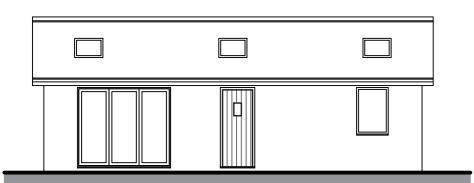



Proposed Front Elevation (Scale 1:100)



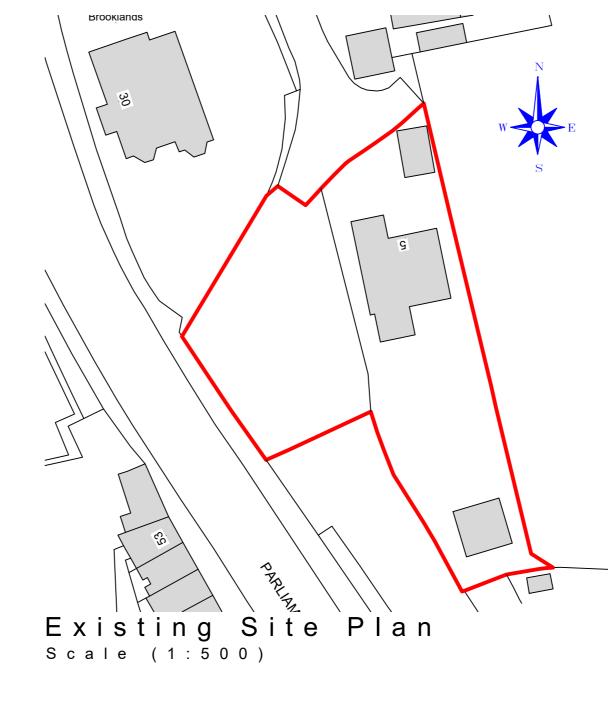
Proposed Rear Elevation (Scale 1:100)

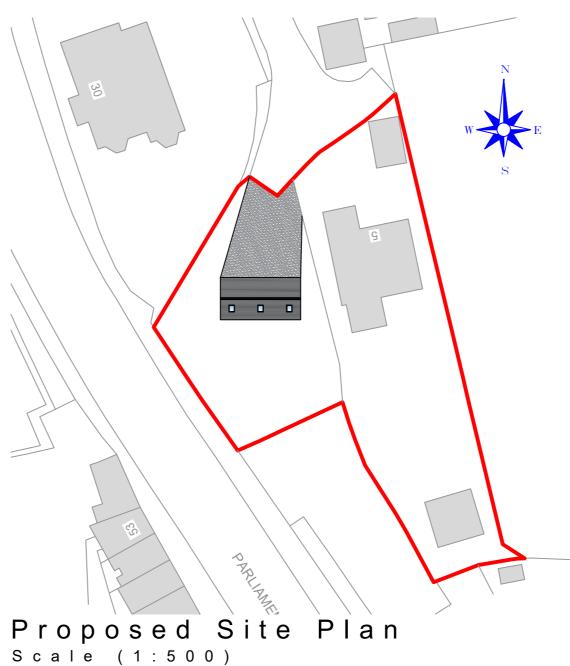


Proposed new drives to be permeable block paving

Proposed Side Elevation

Proposed Side Elevation (Scale 1:100)

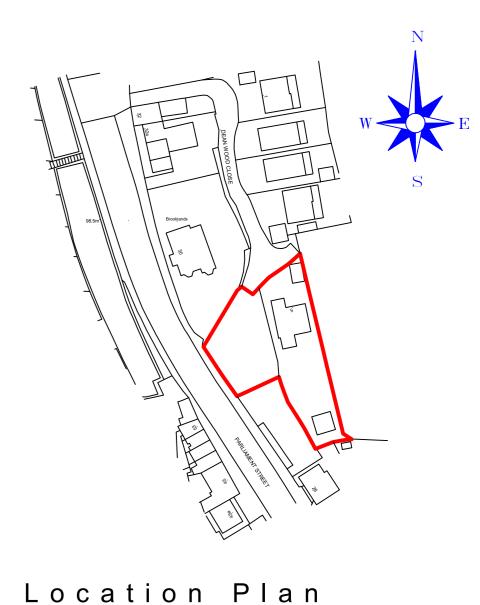




IMPORTANT NOTES

DO NOT SCALE FROM THIS PLAN

THESE ELEVATIONS ARE DRAFTED TO ALLOW THE PLANNING AUTHORITY TO MAKE A DECISION ON THE PROPOSED DEVELOPMENT AND FOR NO OTHER PURPOSE. THESE ELEVATIONS ARE NOT BUILDING REGULATION COMPLIANT AND SHOULD NOT BE RELIED UPON AS SUCH. THE DECISION NOTICE (WHEN AVAILABLE) SHALL PROVIDE THE EXACT DIMENSIONS OF THE PROPOSED BUILDING AND SHOULD BE RELIED UPON. THESE PLANS SHOULD NOT BE USED AS DEFINITIVE AND ANY MEASUREMENTS SHOULD BE TAKEN AND CHECKED FROM THE PROPOSED SITE.

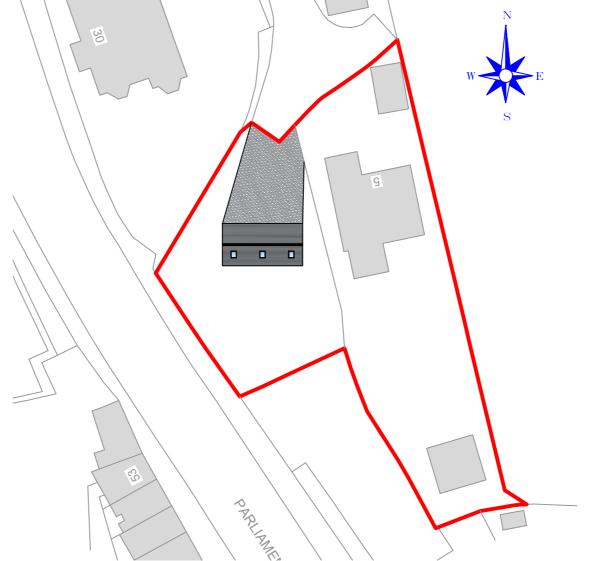


Scale (1:1250)

©Crown Copyright and database rights 2023 OS Licence no. 100041041



Mr H. Tonge



Metres 1:100

Metres 1:50