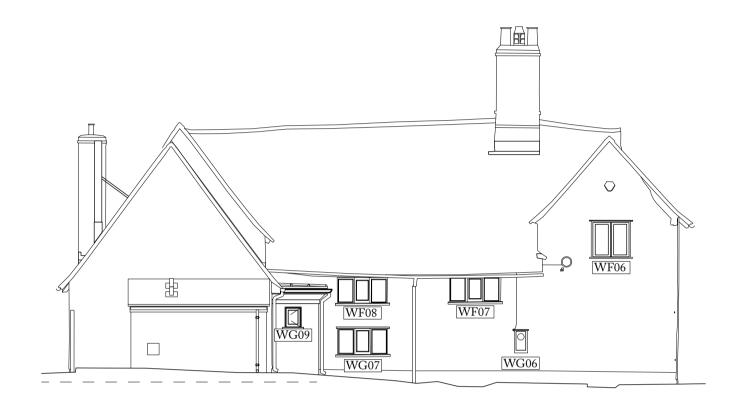


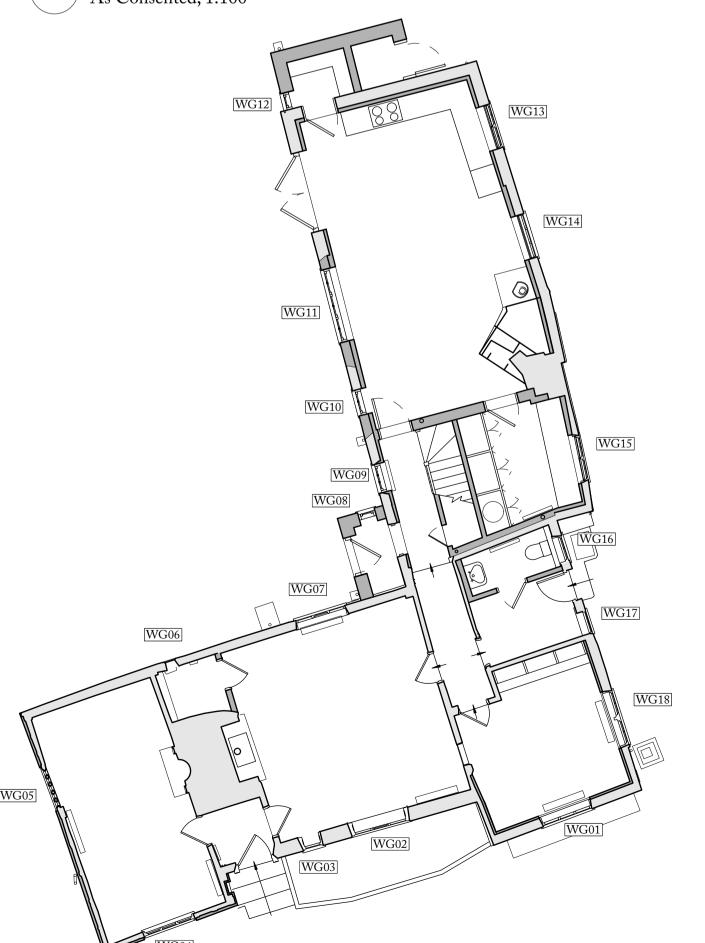
SOUTH ELEVATION
As Consented, 1:100



+30.00 Datum

9 NORTH ELEVATION As Consented, 1:100

GROUND FLOOR PLAN
As Consented, 1:100



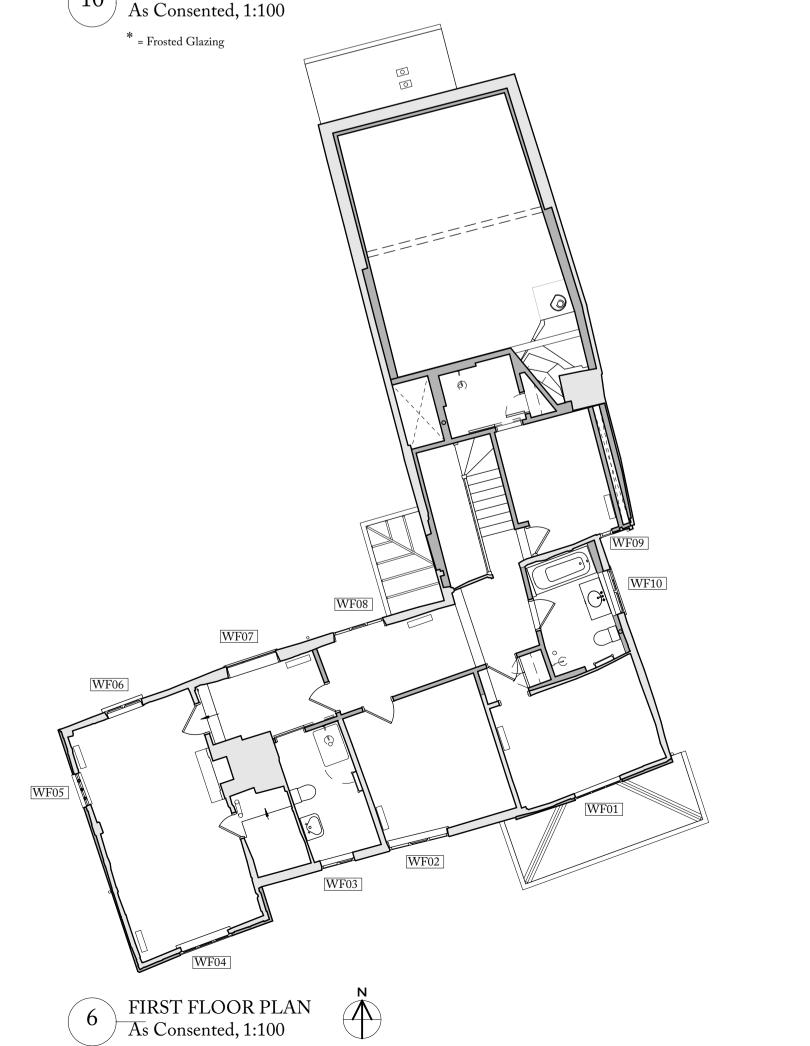


- - +30.00 Datum

8 WEST ELEVATION
As Consented, 1:100



+30.00 Datum EAST ELEVATION
As Consented, 1:100



Hoare, Ridge & Morris Architects

SCALE

PROJECT JACKDAWS FORD
Chelsworth, Suffolk
LBC Application to Replace 20th Cent.Windows

DO NOT SCALE FROM THIS DRAWING EXCEPT FOR PLANNING PURPOSES. ANY DISCREPANCIES ARE TO BE REPORTED TO THE ARCHITECT. THE CONTRACTOR IS TO

OTHER SPECIALISTS' DRAWINGS. COPYRIGHT REMAINS WITH THE ARCHITECT.

REVISIONS

- 21.12.2023 JE

CONSTRUCTION. THIS DRAWING IS TO BE READ IN CONJUNCTION WITH ENGINEERS' AND

PLANNING / LBC

CONSENTED Elevations and Floorplans DRAWING TITLE

1:100 @ A1, 1:200 @A3

PLANNING / LBC STATUS

DRAWING NO. 210. PL102

Hoare Ridge & Morris LLP Building 19 Snape Maltings Snape Suffolk IP17 1SP