

This form is specifically designed to be printed and completed offline. Please complete this form in block capitals using black ink to facilitate scanning.

You are advised to read the accompanying guidance notes and per-question help text.

If you would rather make this application online, you can do so on our website: https://www.planningportal.co.uk/apply

# Application for Planning Permission and for relevant demolition of an unlisted building in a conservation area Town and Country Planning Act 1990 (as amended)

# **Privacy Notice**

This form is provided by Planning Portal and based on the requirements provided by Government for the sole purpose of submitting information to the Local Planning Authority in accordance with the legislation detailed on this form and 'The Town and Country Planning (Development Management Procedure) (England) Order 2015 (as amended).

Please be aware that once you have downloaded this form, Planning Portal will have no access to the form or the data you enter into it. Any subsequent use of this form is solely at your discretion, including the choice to complete and submit it to the Local Planning Authority in agreement with the declaration section.

Upon receipt of this form and any supporting information, it is the responsibility of the Local Planning Authority to inform you of its obligations in regards to the processing of your application. Please refer to its website for further information on any legal, regulatory and commercial requirements relating to information security and data protection of the information you have provided.

# Local Planning Authority details:

#### London Borough of Sutton

Planning (Development Management) Civic Offices St. Nicholas Way Sutton SM1 1EA

☑ developmentmanagement@sutton.gov.uk

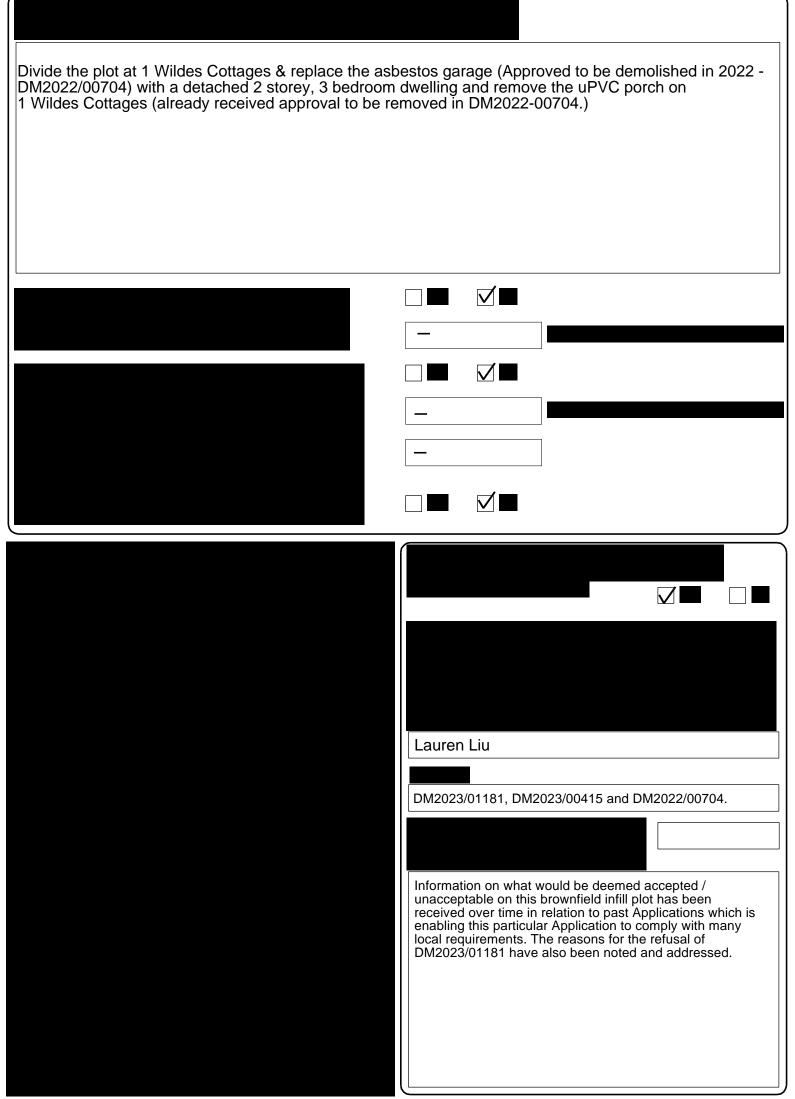
🖀 020 8770 5000 🦄 www.sutton.gov.uk


# Publication on Local Planning Authority websites

Information provided on this form and in supporting documents may be published on the authority's planning register and website. Please ensure that the information you submit is accurate and correct and does not include personal or sensitive information. If you require any further clarification, please contact the Local Planning Authority directly.

iarlotte	
O'BRIEN	
WILDES COTTAGES	
EWELL ROAD	
CHEAM VILLAGE	
SUTTON	
UK	
SM3 8AS	

Sutton





### 8. Authority Employee / Member

It is an important principle of decision-making that the process is open and transparent. For the purposes of this question, "related to" means related, by birth or otherwise, closely enough that a fair-minded and informed observer, having considered the facts, would conclude that there was bias on the part of the decision-maker in the local planning authority.

**N**o

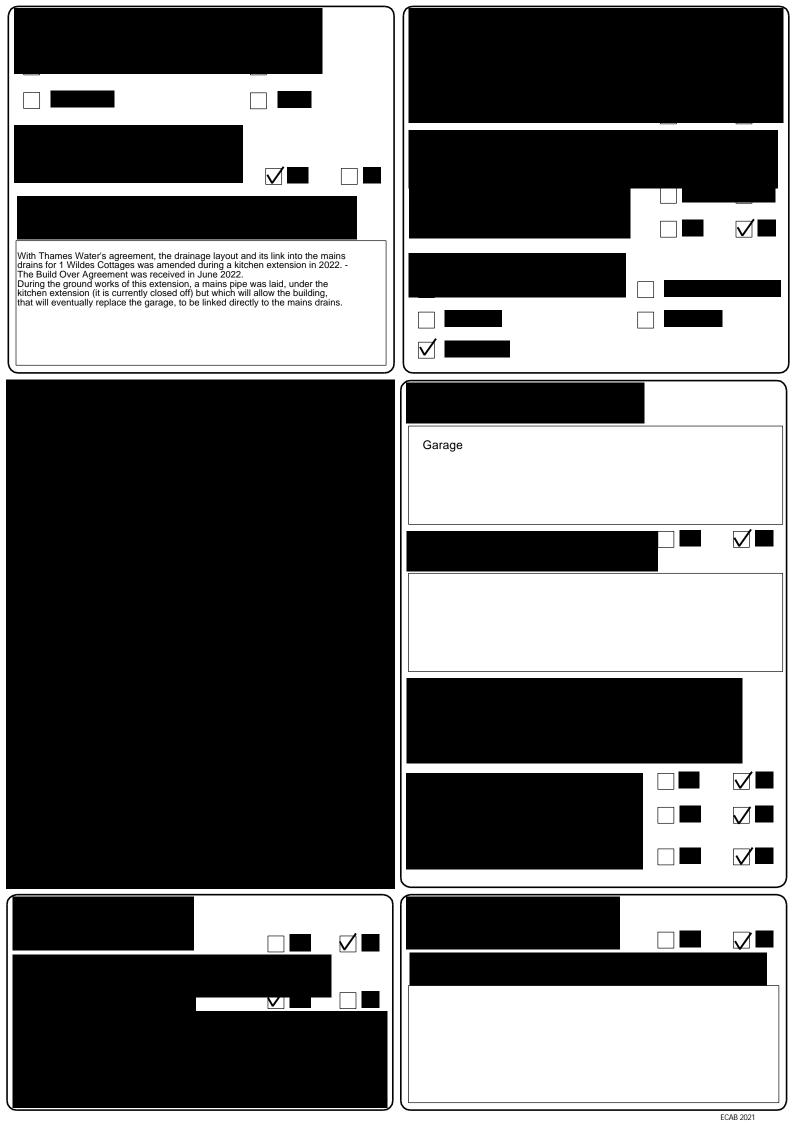
Do any of the following statements apply to you and/or agent? Yes

- With respect to the authority, I am:
- (a) a member of staff
- (b) an elected member
- (c) related to a member of staff
- (d) related to an elected member

If Yes, please provide details of their name, role and how you are related to them.

10.	Materials
-----	-----------

ir applicable, please sta	ate what ma	terials are to be used exi	ternally. Includ	e type, colour and name for ea	ach material:			
	Existing (where app	blicable)		Proposed		Not	Don't Know	
Walls	concrete	blocks		red brick	~			
Roof	asbesto	s sheets		tiles				
Windows	plastic			double (or triple if pref	ered) glazing			
Doors	1 x gara 1 x old s	ge door and shattered wooden s	side door	Traditional style front Aluminium patio doors				
Boundary treatments (e.g. fences, walls)								
Vehicle access and hard-standing	paving s	stones / broken bric						
Lighting	n/a	a						
Others (please specify)		Old Swallow tiles to be hung on the front and rear top half of the proposed						
Are you supplying add	ditional inf	ormation on submitted	d plan(s)/draw	ving(s)/design and access st	atement? 🗸 Yes		No	
If Yes, please state ref	erences for	the plan(s)/drawing(s)/d	lesign and acces	ss statement:				
		age/Design/Access sta	tement and th	roughout the proposed Desi	gn drawings			
11. Vehicle Parkir	ng							
Please provide info	ormation on	the existing and propos						
Type of Vehicle Total Existing				otal proposed (includingDifferencespaces retained)in spaces				
Cars		2	2		0			
Light goods vehicles/ public carrier vehicles								
Motorcycle	es							
Disability spa	Disability spaces							
Cycle space	es	0	Assigned bike	e storage proposed in both properties.				
Other (e.g. B	us)							
Other (e.g. B	Other (e.g. Bus)							



	Propos	ed I	Hous	ing					Existi	ng ŀ	lous	ing			
Market	Not		Numb				Total	Market	Not		Numb	per of	Bedr	ooms	Tota
Housing	known	1	2	3	4+	Unknown	4	Housing	known	1	2	3	4+	Unknown	
Houses				1			1	Houses							а
Flats/maisonettes							b	Flats/maisonettes							b
Sheltered housing							С	Sheltered housing							С
Bedsit/studios							d	Bedsit/studios							d
Cluster flats			-				е	Cluster flats							е
Other							f	Other							f
		Tot	tals (a	+ b +	c + d	+ e + f) =	<b>1</b> A			Tot	als (a	+ b +	c + d	+ e + f) =	F
Social, Affordable	Not		Numb	per of	Bedr	ooms	Total	Social, Affordable or Intermediate	Not		Numb	per of	Bedr	ooms	Tota
or Intermediate Rent	known	1	2	3	4+	Unknown		Rent	known	1	2	3	4+	Unknown	
Houses							а	Houses							а
Flats/maisonettes							b	Flats/maisonettes							b
Sheltered housing							С	Sheltered housing							С
Bedsit/studios							d	Bedsit/studios							d
Cluster flats							е	Cluster flats							е
Other							f	Other							f
		Tot	tals (a	+ b +	c + d	+ e + f) =	В			Tot	als (a	+ b +	c + d	+ e + f) =	G
			Numt			,	Total					Tota			
Affordable Home Ownership	Not known	1	2	3	4+	Unknown	TULAI	Affordable Home Ownership	Not known	1	2	3	4+	Unknown	1014
Houses							а	Houses							а
Flats/maisonettes							b	Flats/maisonettes							b
Sheltered housing							С	Sheltered housing							С
Bedsit/studios							d	Bedsit/studios							d
Cluster flats							е	Cluster flats							е
Other							f	Other							f
		Tot	tals (a	+ b +	c + d	+ e + f) =	С			Tot	als (a	+ b +	c + d	+ e + f) =	Н
			Numb				Total		1		Numb			•	Tota
Starter Homes	Not known	1	2	3	4+	Unknown	TULAI	Starter Homes	Not known	1	2	3	4+	Unknown	
Houses							а	Houses							а
Flats/maisonettes							b	Flats/maisonettes							b
Bedsit/studios							С	Bedsit/studios							С
Other							d	Other							d
			То	tals (a	a + b	+ c + d) =	D				То	tals (	a + b -	+ c + d) =	
Calf Duild and			Numb	or of	Rodr	200005	Total	Colf Duild and	<b>1</b>		Numb	or of	Bodr	00005	Tota
Self Build and Custom Build	Not known	1	2	3	4+	Unknown	TULAI	Self Build and Custom Build	Not known	1	2	3	4+	Unknown	TULA
Houses							а	Houses							а
Flats/maisonettes							b	Flats/maisonettes							b
Bedsit/studios							С	Bedsit/studios							С
Other							d	Other							d
			То	tals (a	a + b	+ c + d) =	Е				То	tals (	a + b -	+ c + d) =	J
					-	,		<u> </u>							Ĺ
Total proposed residential units (A + B + C + D + E) = Total existing residential units (F + G + H + I + J) =															

19. All	Types of [	Developm	ent:	Non-residenti	al Floorspac	е		
Does you	bes your proposal involve the loss, gain or change of use of non-residential floorspace? Yes 🗸 No							
If you have answered Yes to the question above please add details in the following table:								
Us	Use class/type of use		Not	Existing gross internal floorspace (square metres)	Gross internal to be lost by use or der (square n	change of nolition	Total gross interna floorspace propose (including change c use)(square metres	d internal floorspace f following development
A1	Sho	ops						
	Net trada							
A2	Financi professiona							
A3	Restaurants	s and cafes						
A4	Drinking esta	ablishments						
A5	Hot food t	akeaways						
B1 (a)	Office (oth							
B1 (b)	Resear develo							
B1 (c)	Light in	dustrial						
B2	General i	ndustrial						
B8	Storage or o							
C1	Hotels and halls of residence							
C2	Residential							
D1	Non-resi instit	dential utions						
D2	Assembly a	and leisure						
OTHER								
Please specify								
	To	tal						
In a	ddition, for h	otels, reside	ntial i	institutions and h	ostels, please a	dditionally ir	dicate the loss or gain	of rooms
Use class	Type of use	Not applicable	Exist	ing rooms to be I of use or den	ost by change nolition	Total room ch	is proposed (including langes of use)	Net additional rooms
C1	Hotels						0	
C2	Residential Institutions							
OTHER								
Please specify								

23. Industrial or Commercial Proce	sses an	d Machinery	1					
Please describe the activities and processes which would be carried out on the site and the end products including plant, ventilation or air conditioning. Please include the type of machinery which may be installed on site:								
Is the proposal a waste management development? Yes 🗹 No								
If the answer is Yes, please complete the fo	llowing	table:						
	Not ai	The total capaci ncluding engine Ilowance for co tonnes if solid v	ity of the void in ering surcharge over or restoratio waste or litres if	cubic metres, and making no on material (or liquid waste)	Maximum annual operational through put in tonnes (or litres if liquid waste)			
Inert landfill								
Non-hazardous landfill								
Hazardous landfill								
Energy from waste incineration								
Other incineration								
Landfill gas generation plant								
Pyrolysis/gasification								
Metal recycling site								
Transfer stations								
Material recovery/recycling facilities (MRFs)								
Household civic amenity sites								
Open windrow composting								
In-vessel composting								
Anaerobic digestion								
Any combined mechanical, biological and/ or thermal treatment (MBT)								
Sewage treatment works								
Other treatment								
Recycling facilities construction, demolition and excavation waste								
Storage of waste								
Other waste management								
Other developments								
Please provide the maximum annual operati	onal thro	oughput of the	following waste	streams:				
Municipal								
Construction, demolition and e	xcavatior	ı						
Commercial and industr	ial							
Hazardous								
If this is a landfill application you will need t planning authority should make clear what	o provide informa	e further inform tion it requires	ation before you on its website.	application can l	be determined. Your waste			
			$\checkmark$					
				]				

25. Ownership Certificates and	Agricultural Land Declaration	
One Certi	ficate A, B, C, or D, must be completed with this application form CERTIFICATE OF OWNERSHIP - CERTIFICATE A	
I certify/The applicant certifies that on th	velopment Management Procedure) (England) Order 2015 Certificate le day 21 days before the date of this application nobody except myself/ the to which the application relates, and that none of the land to which the ap	e applicant was the
NOTE: You should sign Certificate B, C or application relates but the land is, or	or D, as appropriate, if you are the sole owner of the land or building t is part of, an agricultural holding.	o which the
<ul> <li>"owner" is a person with a freehold interes</li> <li>"agricultural holding" has the meaning given</li> </ul>	t or leasehold interest with at least 7 years left to run. /en by reference to the definition of "agricultural tenant" in section 65(8) of th	e Act.
Signed - Applicant:	Or signed - Agent:	Date (DD/MM/YYYY):
C O'Brien		16.01.2024
I certify/ The applicant certifies that I have 21 days before the date of this application application relates. * "owner" is a person with a freehold interest of the second seco	<b>CERTIFICATE OF OWNERSHIP</b> - <b>CERTIFICATE B</b> <b>velopment Management Procedure) (England) Order 2015 Certificate</b> ave/the applicant has given the requisite notice to everyone else (as listed on, was the owner* and/or agricultural tenant** of any part of the land t or leasehold interest with at least 7 years left to run. yen in section 65(8) of the Town and Country Planning Act 1990	below) who, on the day
Name of Owner / Agricultural Tenant	Address	Date Notice Served
Signed - Applicant:	Or signed - Agent:	Date (DD/MM/YYYY):

Town and Country Planning (De I certify/ The applicant certifies that: Neither Certificate A or B can be All reasonable steps have been t the land or building, or of a part * "owner" is a person with a freehold interest	Agricultural Land Declaration (con CERTIFICATE OF OWNERSHIP - CERT evelopment Management Procedure) (Eng issued for this application taken to find out the names and addresses of t of it, but I have/ the applicant has been u st or leasehold interest with at least 7 years left ven in section 65(8) of the Town and Country	IFICATE C land) Order 2015 Certificate f the other owners* and/or agri nable to do so. t to run.					
Name of Owner / Agricultural Tenant	Address		Date Notice Served				
Notice of the application has been publi (circulating in the area where the land	ished in the following newspaper is situated):	On the following date (which than 21 days before the date	must not be earlier of the application):				
Signed - Applicant:	Or signed - Agent:		Date (DD/MM/YYYY):				
I certify/ The applicant certifies that: Certificate A cannot be issued fo All reasonable steps have been date of this application, was the have/ the applicant has been u * "owner" is a person with a freehold interest	taken to find out the names and addresses owner* and/or agricultural tenant** of any	gland) Order 2015 Certificate of everyone else who, on the c part of the land to which this ap t to run.	lay 21 days before the				
Notice of the application has been published in the following newspaper On the following date (which must not be e							
(circulating in the area where the land l		than 21 days before the date					
Signed - Applicant:	Or signed - Agent:		Date (DD/MM/YYYY):				

<b>26. Planning Application Requirements - Checklist</b> Please read the following checklist to make sure you have sent all the information in support of your proposal. Failure to submit all information required will result in your application being deemed invalid. It will not be considered valid until all information required by
the Local Planning Authority (LPA) has been submitted. The original and 3 copies* of a completed and dated application form: The original and 3 copies* of a design and access statement,
The original and 3 copies* of the plan which identifies the land to which the application relates drawn to an identified scale and showing the direction of North:
The original and 3 copies* of other plans and drawings or information necessary to describe the subject of the application: The original and 3 copies* of the completed, dated Ownership Certificate (A, B, C or D - as applicable) and Article 14 Certificate (Agricultural Holdings):
*National legislation specifies that the applicant must provide the original plus three copies of the form and supporting documents (a total of four copies), unless the application is submitted electronically or, the LPA indicate that a smaller number of copies is required. LPAs may also accept supporting documents in electronic format by post (for example, on a CD, DVD or USB memory stick). You can check your LPA's website for information or contact their planning department to discuss these options.
Plans can be bought from one of the Planning Portal's accredited suppliers: https://www.planningportal.co.uk/buyaplanningmap
27. Declaration         I/we hereby apply for planning permission/consent as described in this form and the accompanying plans/drawings and additional information. I/we confirm that, to the best of my/our knowledge, any facts stated are true and accurate and any opinions given are the genuine opinions of the person(s) giving them.         Signed_ Appligant:       Or signed - Agent:       Date (DD/MM/YYYY):         If 0.01.2024       (date cannot l per-application)         28. Applicant Contact Details       Telephone numbers         Country code:       National number:       Extension number:         Country code:       Mobile number (optional):       Country code:       Mobile number (optional):         Country code:       Fax number (optional):       Country code:       Fax number (optional):         Email address (optional):       Email address (optional):       Email address (optional):       Email address (optional):
30. Site Visit
Can the site be seen from a public road, public footpath, bridleway or other public land? Yes No   If the planning authority needs to make an appointment to carry out a site visit, whom should they contact? (Please select only one) If Other has been selected, please provide: Contact name: O'Brien Email address: