






Proposed Location Plan
1: 1250

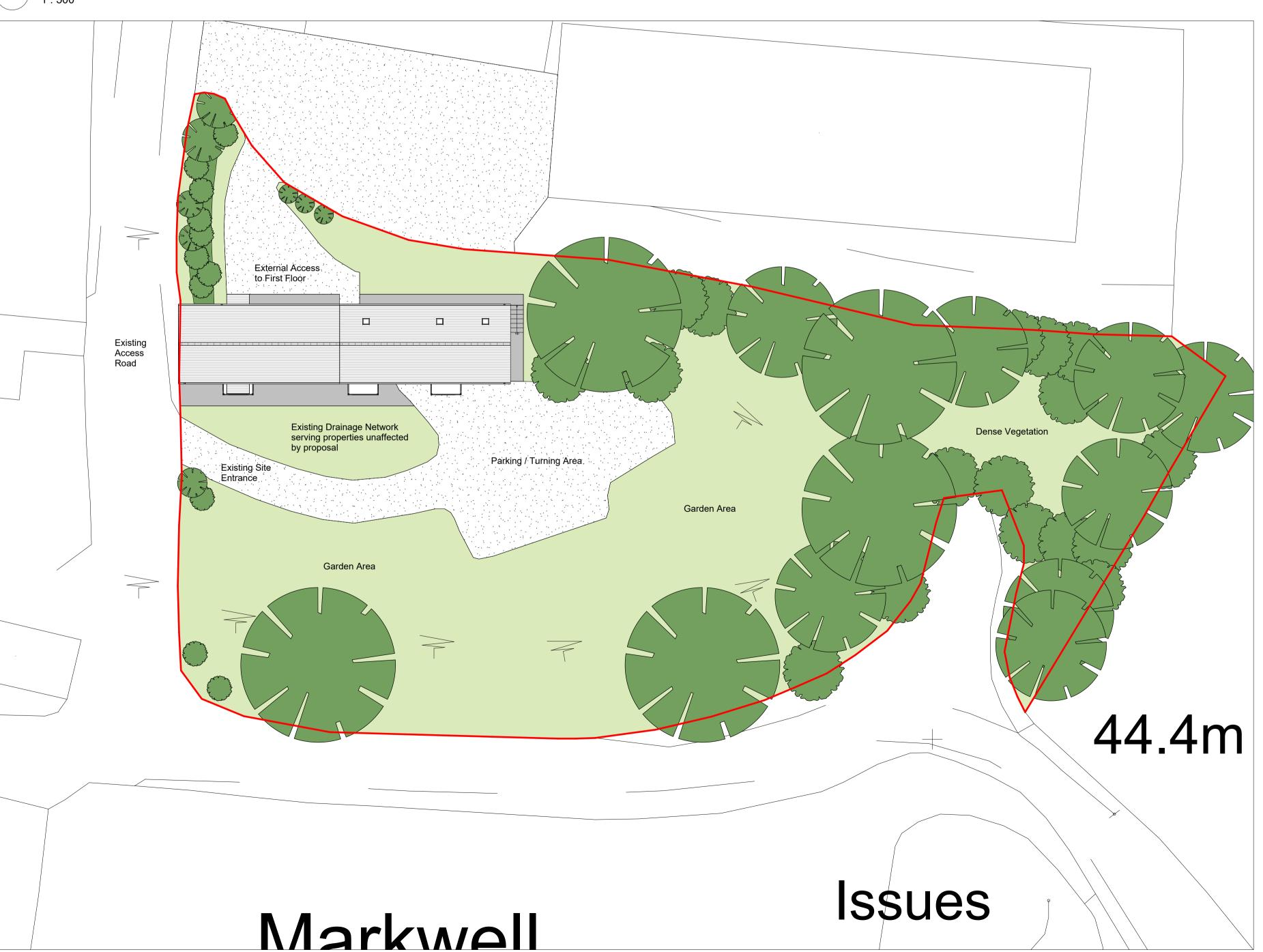
Proposed Block Plan 1:500







Google Earth Image



5 Proposed Site Plan 1:200

Site Area = 2453.32 m<sup>2</sup>



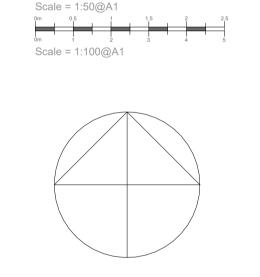
- This drawing is the copyright of Cornwall Planning Group and may not be reproduced without licence.
   The Contractor shall not scale off this drawing for construction purposes, only figured dimensions shall be worked from.
- All dimensions and levels are to be checked on site by the Contractor before the commencement of any work and any discrepancies reported to the Architect.
   No responsibility can be accepted for errors arising on site due to unauthorised variations from the Architects drawings.

5. The Contractor is recommended to visit the site before tendering to ascertain all local conditions and restrictions likely to affect the works. No claims arising from failure to do so will be considered.

- 6. Tenders must include for all the works described or being apparent on the drawings or can reasonably inferred as being necessary for the proper execution of the works.
- 7. This drawing is for town planning and building regulations only and is not a complete working
- 8. Depth, size and design of foundations shown are preliminary only, actual foundation, depth, size and design may differ depending on site conditions.

  9. On completion of the works, if a National Home Energy Rating Certificate is required by the client, contact the Local Authority Building Control
- Department.

  10.L1 and L2 requirements for limiting thermal bridging & air leakage workmanship shall be executed by the Contractor in accordance with the appropriate sections and DEFRE/DTLR guidance document "Limiting Thermal Bridging & Air Leakage: Robust Construction Details for Dwellings and Similar Buildings" available from The Stationery Office Ltd.



Cornwall Planning Group

Chi Gallos,

Hayle Marine Renewables Business Park, North Quay, Hayle,

Cornwall, TR27 4DD

Phone: +44 (0)1736 448 500 Email: office@cornwallplanninggroup.co.uk Web: www.cornwallplanninggroup.co.uk

Client: Port Elliot Estate Trustees

Project: Change of Use of Holiday Letting
Accommodation to Form Two Residential
Dwellings & Associated Works at Markwell
Farm Barns, Landrake, Saltash, PL12 5EQ

Title: Location Plans

Stage: Planning

Scale: As indicated

Date: 07/06/2023

Drawn: CM Checked: CM

Project No. 2389 Drawing No. 001 Rev. PL1