

\_

------ Boundary Line

Demolished

### Schedule of Areas

Total Site Area 383.13 s.q.m.

Existing Residential 243.93 s.q.m.

# Residential area lost by change of use or demolition 0.00 s.q.m.

Proposed Residential 0.00 s.q.m.

Net additional area 0.00 s.q.m.

Existing Non-Residential 0.00 s.q.m.

Non Residential area lost by change of use or demolition 0.00 s.q.m.

> Proposed Non-Residential 0.00 s.q.m.

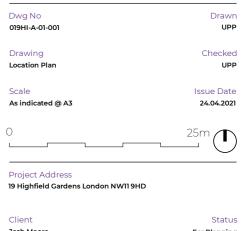
Rev No.

Date

Description

#### Notes:

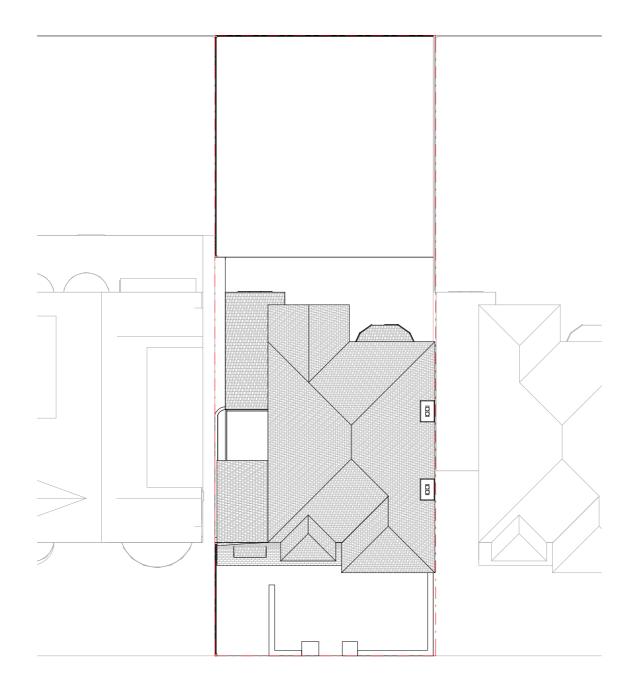
Any inaccuracies or errors to be reported to the architect/surveyor immediately and prior to any work commencing. All dimensions to be verified on site. All work to comply with British Standards Code of practice. All external surfaces and materials to match existing. This drawing and all information provided within it is the copyright of UPP Consultants Ltd. and reproduction without prior consent is stricly forbidden.



Josh Moore

For Planning





- Boundary Line

\_\_\_\_ Demolished


Rev No.

Date

Description

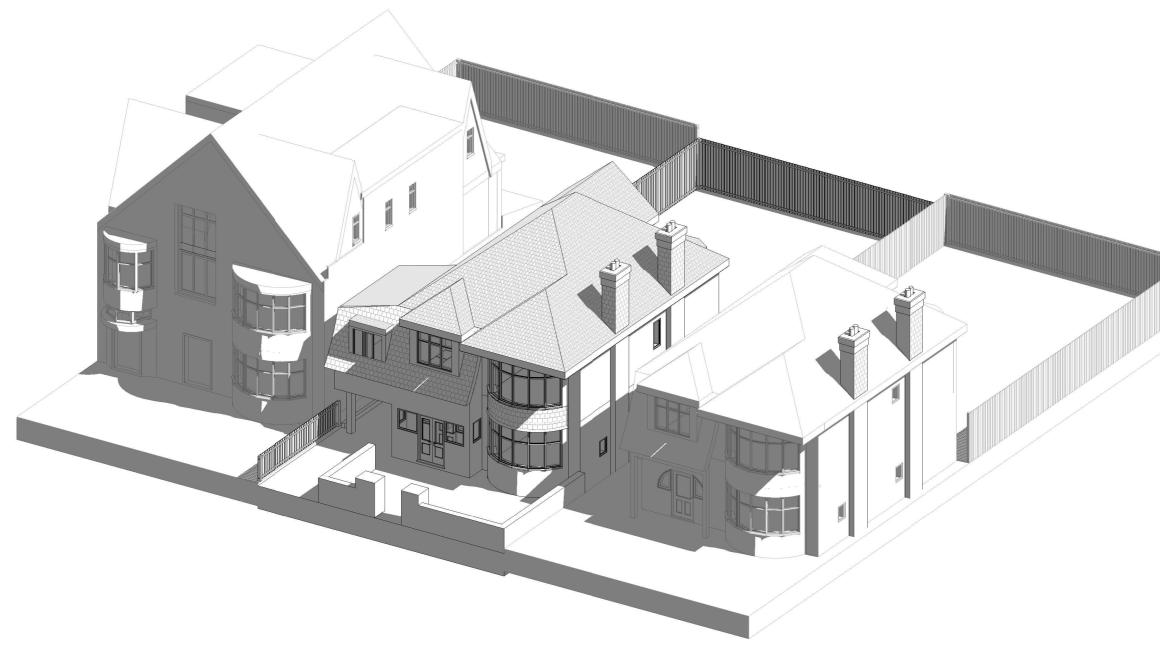
# Notes:

Any inaccuracies or errors to be reported to the architect/surveyor immediately and prior to any work commencing. All dimensions to be verified on site. All work to comply with British Standards Code of practice. All external surfaces and materials to match existing. This drawing and all information provided within it is the copyright of UPP Consultants Ltd and reproduction without prior consent is stricly forbidden.



Client Josh Moore Status For Planning





\_\_\_\_

– — Boundary Line

\_\_\_\_ Demolished



Rev No.

Date

Description

\_\_\_\_ Notes:

Any inaccuracies or errors to be reported to the architect/surveyor immediately and prior to any work commencing. All dimensions to be verified on site. All work to comply with British Standards Code of practice. All external surfaces and materials to mother written This double and all before the operation becauted within it is the conviriable to the complexity.

Dwg No 019HI-A-02-001

Drawing

Existing Front Visualization

Scale @ A3 UPP

Drawn

Checked

UPP

Issue Date

24.04.2021

Status

For Planning

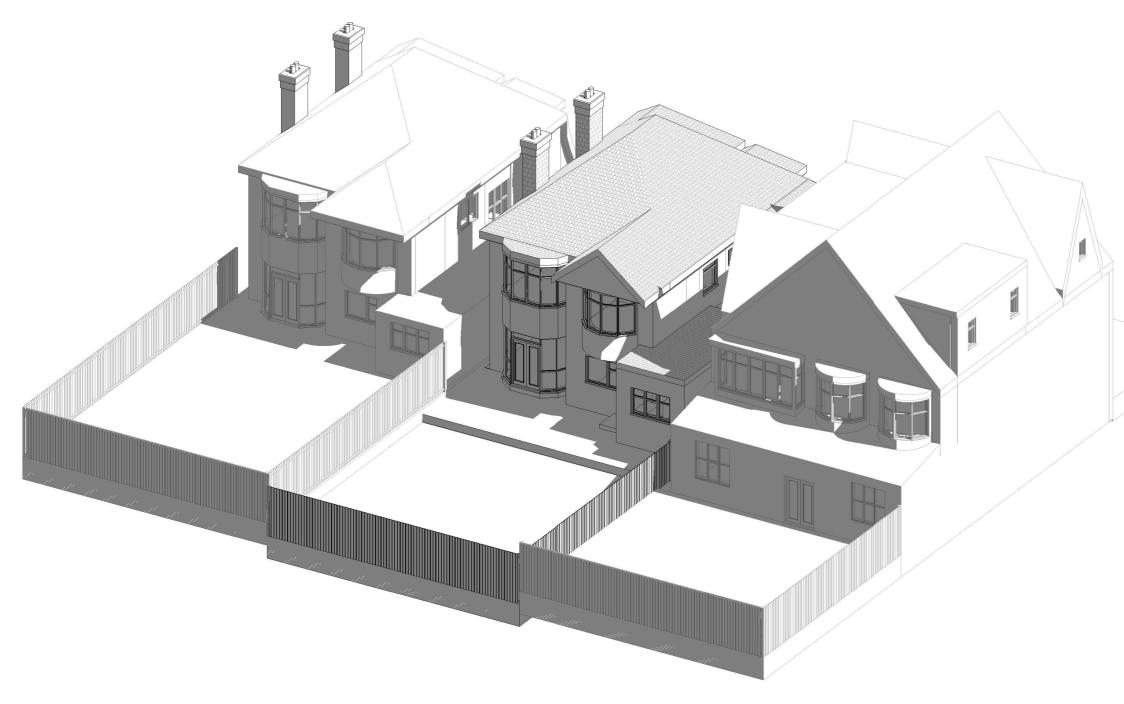
Project Address

19 Highfield Gardens London NW11 9HD

Client

Josh Moore

ARCHITECTS -



\_

----- Boundary Line

---- Demolished



Rev No.

Date

Description

#### \_ Notes:

Any inaccuracies prior to any work site. All work to ina. All (

# Dwg No 019HI-A-02-002

# Drawing

Existing Rear Visualization

Scale @ A3 UPP

Drawn

Checked

UPP

Issue Date 24.04.2021

Project Address 19 Highfield Gardens London NW11 9HD

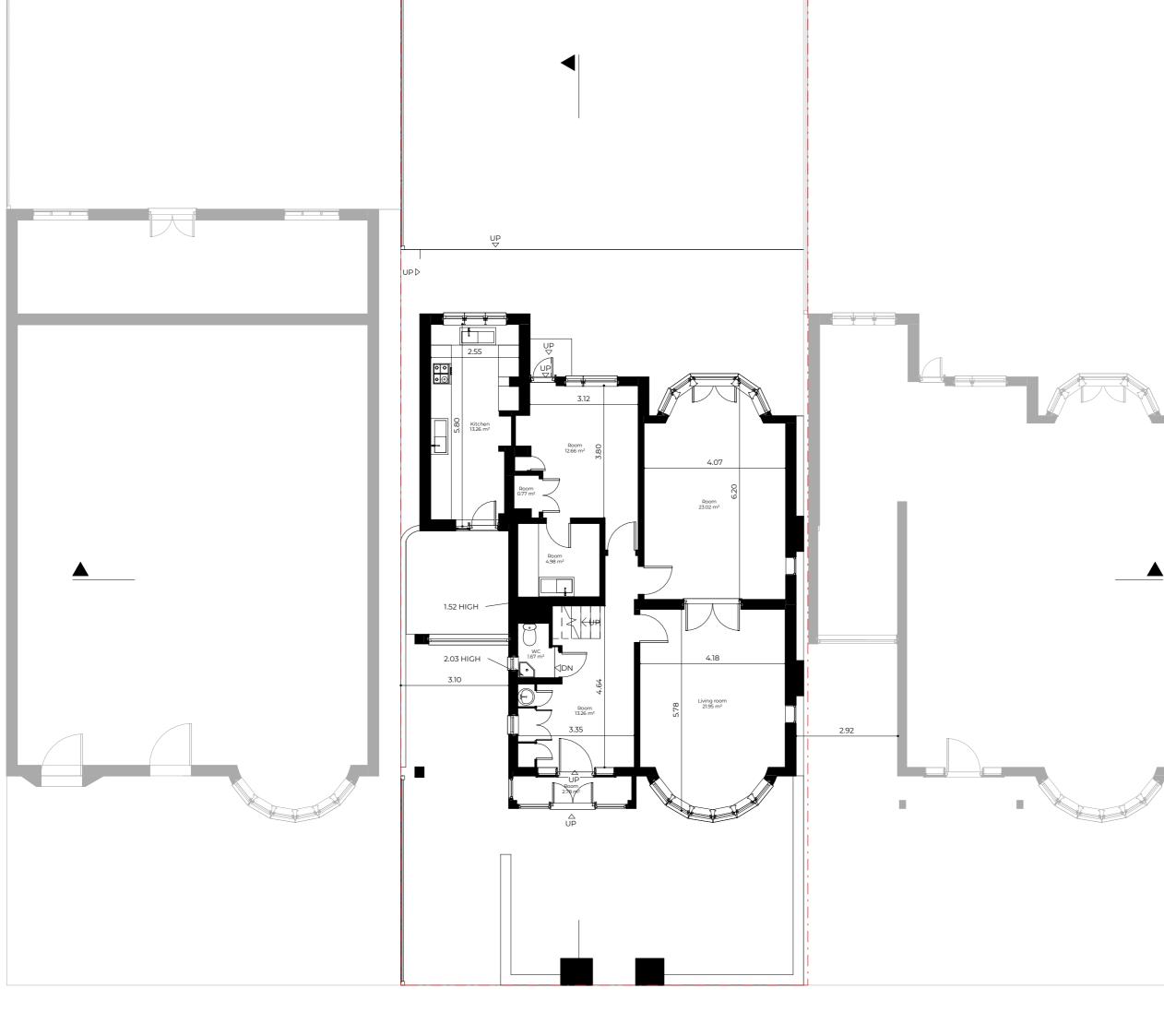
### Client

Josh Moore

Status For Planning

ARCHITECTS TOWN PLANNER





Boundary Line

\_\_\_\_ Demolished

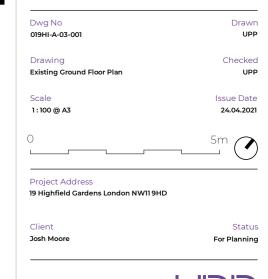
Rev No.

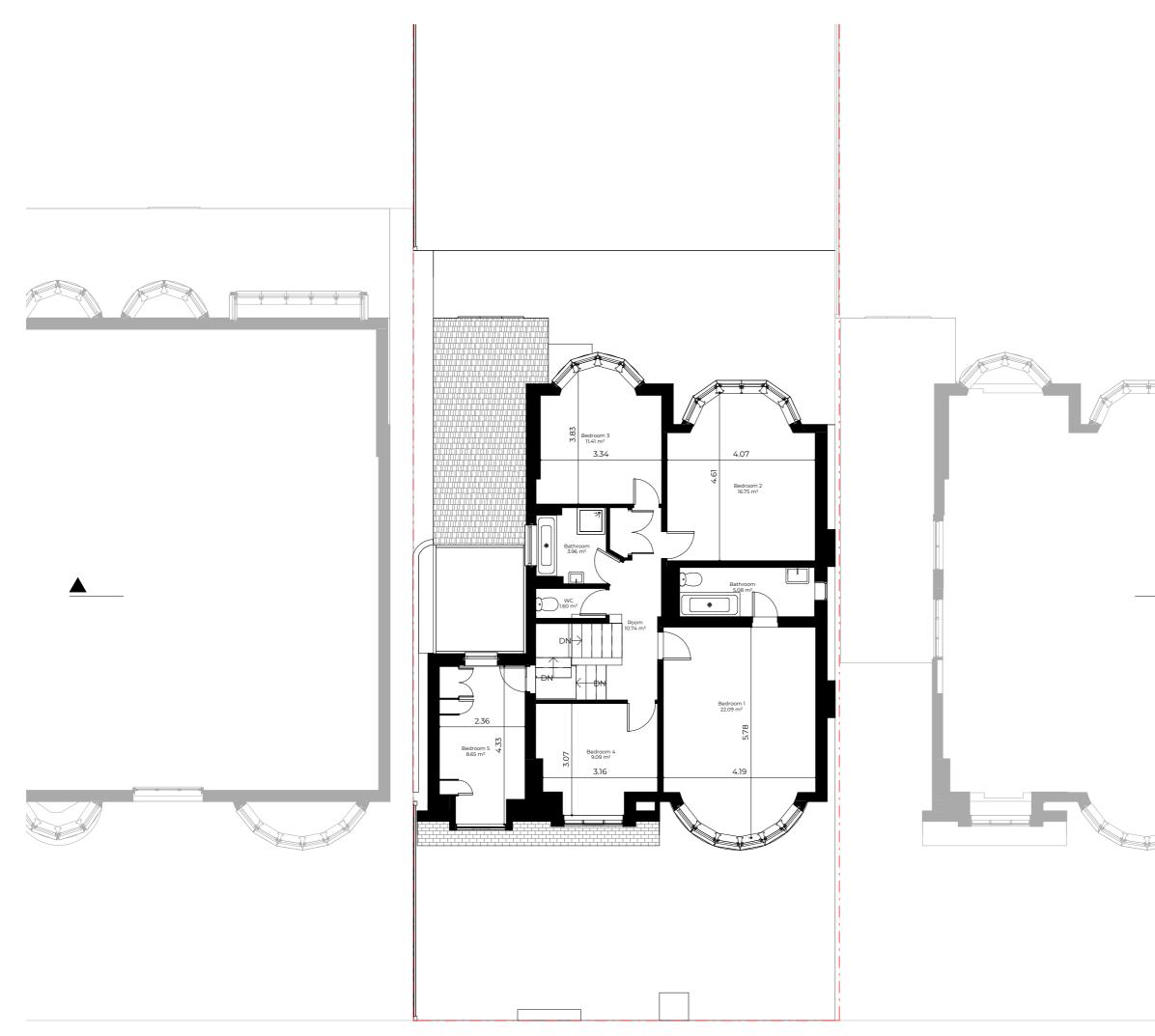
Date

Description

Notes:

Any inaccuracies or enrors to be reported to the architect/burveyor immediately and plior to any work commencing. All dimensions to be wrifted on site. All work to comply with British Standards Code of practice. All extend is urfaces and materials to match existing. This drawing and all information provided within it is the copyright of UPP Consultants Ltd and reproduction without prior consent's stricly forbidden.





## ----- Boundary Line

\_\_\_\_ Demolished



Rev No. \_\_\_\_

Date

Description

#### Notes:

Any inaccuracies or errors to be reported to the architect/surveyor immediately and prior to any work commencing All dimensions to be verified on site All work to comply with British Standards Code of practice. All external surfaces and materials to match existing. This drawing and all information provided within it is the copyright of UPP Consultants Ltd and reproduction without prior consent is strick forbidden.

### Dwg No 019HI-A-03-002

# Drawing

Existing First Floor Plan

Scale

1:100 @ A3

Client

Josh Moore

0

5m 🕐

Drawn

Checked

Issue Date

24.04.2021

UPP

UPP

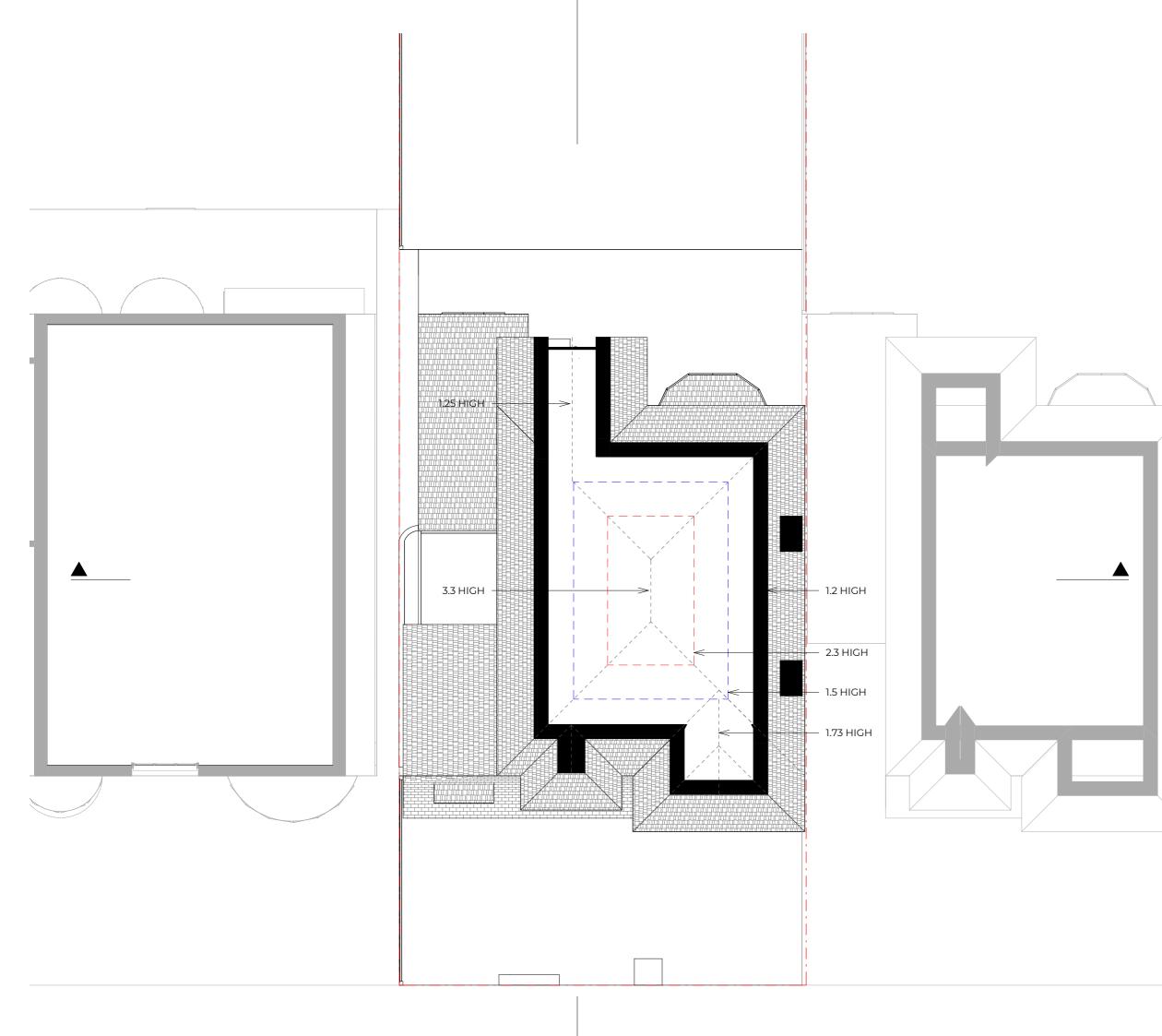


Project Address

19 Highfield Gardens London NW11 9HD

Status For Planning





### ----- Boundary Line

---- Demolished

Rev No.

Date

Description

#### \_\_\_\_ Notes:

Any inaccuracies or errors to be reported to the architect/surveyor immediately and prior to any work commencing. All dimensions to be verified on site. All work to comply with British Standards Code of practice. All external surfaces and materials to match existing. This drawing and all information provided within it is the copyright of UPP Consultants Ltd and reproduction without prior consent is stricly forbidden.

Dwg No 019HI-A-03-003 Drawing Checked Existing Loft Floor Plan Scale 1:100 @ A3

Issue Date

24.04.2021

UPP

Drawn

UPP

5m 🕐

Project Address

19 Highfield Gardens London NW11 9HD

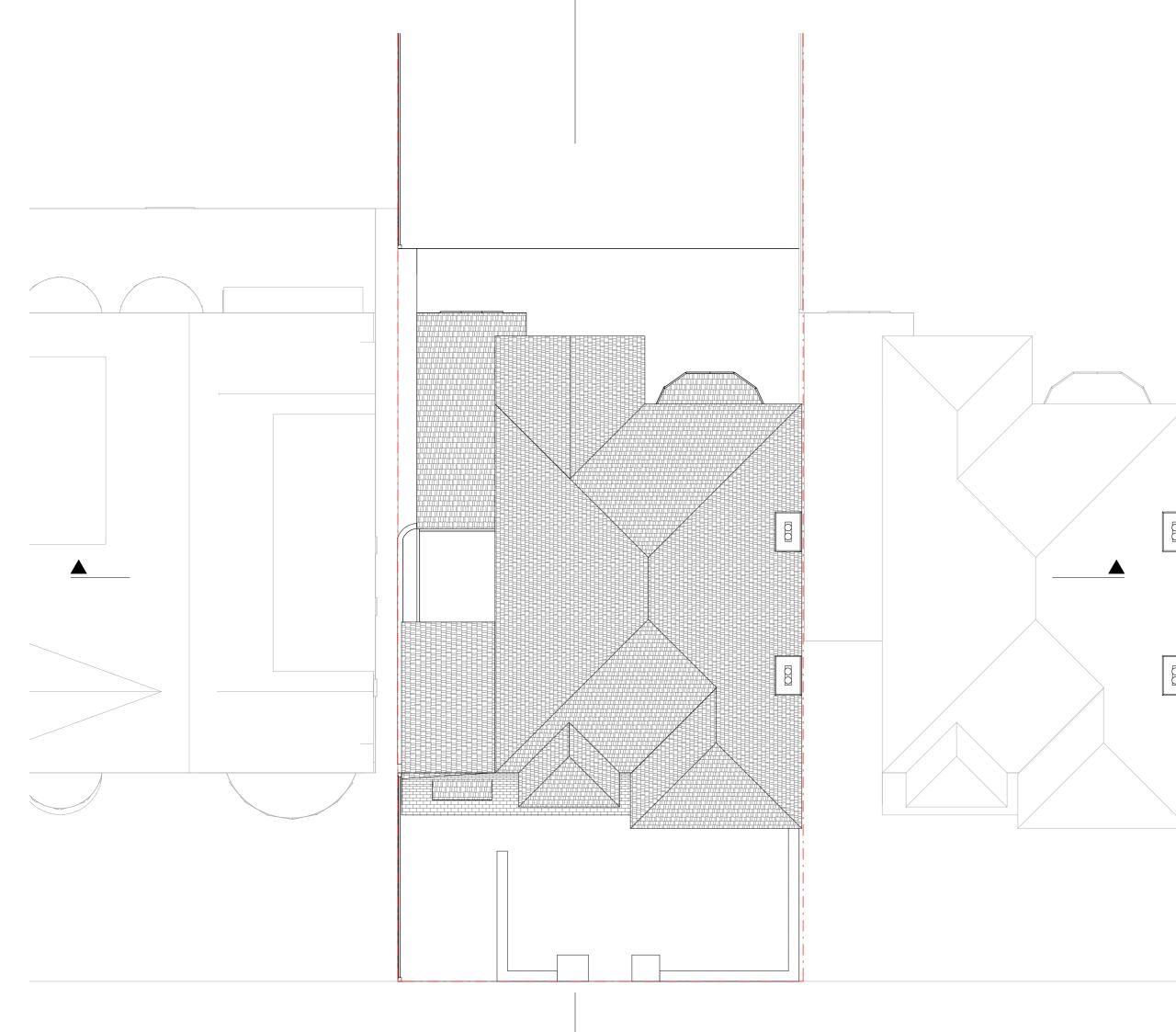
Client

0

Josh Moore

Status For Planning





----- Boundary Line

\_\_\_\_ Demolished

Rev No.

Date

Description

Status

For Planning

ARCHITECTS H

#### \_\_\_\_ Notes:

Any inaccuracies or errors to be reported to the architect/surveyor immediately and prior to any work commencing All dimensions to be verified on site. All work to comply with British Standards Code of practice All lexternal surfaces and materials to match existing. This drawing and all information provided within it is the copyright of UPP Consultants Ltd. and reproduction without prior consent is strick forbidden.

| Dwg No             | Drawn      |
|--------------------|------------|
| 019HI-A-03-004     | UPP        |
| Drawing            | Checked    |
| Existing Roof Plan | UPP        |
| Scale              | Issue Date |
| 1:100 @ A3         | 24.04.2021 |
| )                  | 5m 🦳       |
|                    |            |

www.upp-planning.co.uk info@upp-planning.co.uk 0208 202 9996 74 Brent St, Hendon, London NW4 2ES

Client

Josh Moore



15.00 V 05 - ROOF

www.upp-planning.co.uk info@upp-planning.co.uk 0208 202 9996 74 Brent St, Hendon, London NW4 2ES

019HI-A-05-001 UPP Checked Drawing Existing Section A-A' UPP Scale Issue Date 1:100 @ A3 24.04.2021 0 5m Project Address 19 Highfield Gardens London NW11 9HD Client Status Josh Moore For Planning

Any inaccuracies or errors to be reported to the architect/surveyor immediately and prior to any work commencing. All dimensions to be verified on site. All work to comply with British Standards Code of practice. All external surfaces and materials to match existing. This drawing and all information provided within it is the copyright of UPP Consultants Ltd and reproduction without prior consent is stricly forbidden. Dwg No Drawn

Rev No. \_ Notes:

Date

Description

Key

----- Boundary Line

\_\_\_\_ Demolished



15.00 V 05 - ROOF

Key

----- Boundary Line

\_\_\_\_ Demolished



 $\square$ 



Date

Description

ARCHITECTS + TOWN PLANNERS

www.upp-planning.co.uk info@upp-planning.co.uk 0208 202 9996 74 Brent St, Hendon, London NW4 2ES

Rev No.



----- Boundary Line

\_\_\_\_ Demolished



Date

For Planning

Description

www.upp-planning.co.uk info@upp-planning.co.uk 0208 202 9996 74 Brent St, Hendon, London NW4 2ES

Josh Moore

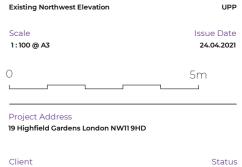
Rev No.

Notes:



----- Boundary Line

\_\_\_\_ Demolished



Date

Any inaccuracies or errors to be reported to the architect/surveyor immediately and prior to any work commencing. All dimensions to be verified on site. All work to comply with British Standards Code of practice. All external surfaces and materials to match existing. This drawing and all information provided within it is the copyright of UPP Consultants Ltd and reproduction without prior consent is stricly forbidden.

Description

Drawn

Checked

For Planning

ARCHITECTS + TOWN PLANNERS

UPP

www.upp-planning.co.uk info@upp-planning.co.uk 0208 202 9996 74 Brent St, Hendon, London NW4 2ES

Rev No.

Dwg No

Drawing

Josh Moore

019HI-A-06-002

Notes:



\_\_\_\_

– — Boundary Line

\_\_\_\_ Demolished

| Dwg No   | Drawn      |
|--|------------|
| 019HI-A-06-003                                       | UPP        |
|  |            |
| Drawing  | Checked    |
| Existing Northeast Elevation                         | UPP        |
|  |            |
| Scale  | Issue Date |
|  |            |
| 1:100 @ A3   | 24.04.2021 |
|  |            |
| $\cap$   | 5m         |
| 0  |            |
|  | JIII       |
|  |            |
| ·  |            |
| Project Address                                      |            |
| Project Address 19 Highfield Cardens London NW11 9HD |            |
| -  |            |
| -  |            |
| -  | Status     |

Date

Any inaccuracies or errors to be reported to the architect/surveyor immediately and prior to any work commencing. All dimensions to be verified on site. All work to comply with British Standards Code of practice. All external surfaces and materials to match existing. This drawing and all information provided within it is the copyright of UPP Consultants Ltd and reproduction without prior consent is strick forbidden.

Rev No.

\_\_\_\_ Notes:

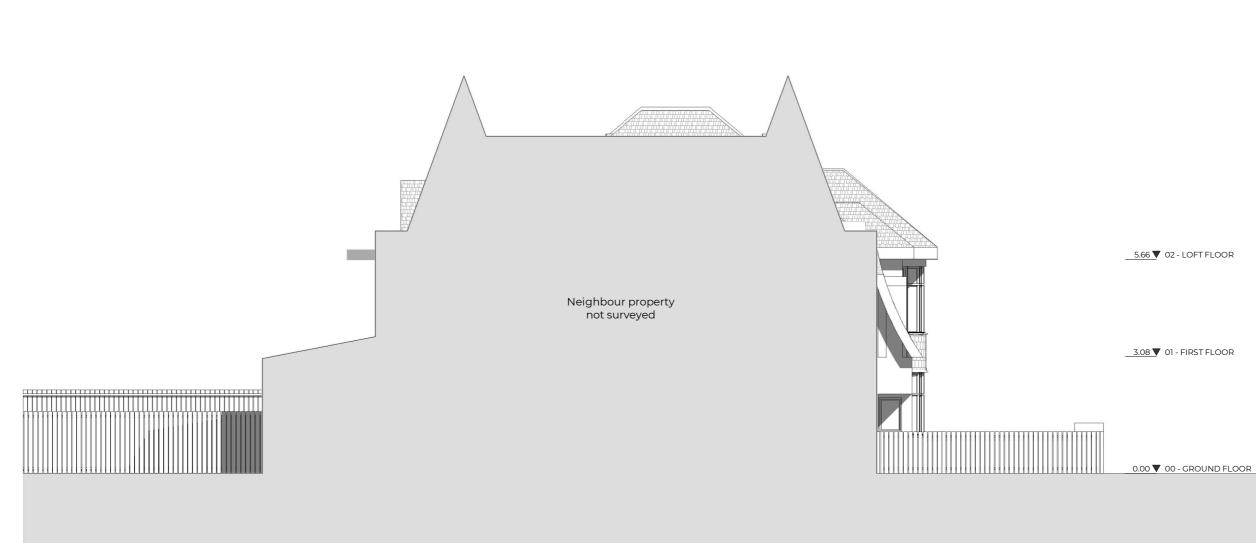


For Planning

Description

www.upp-planning.co.uk info@upp-planning.co.uk 0208 202 9996 74 Brent St, Hendon, London NW4 2ES

Josh Moore



----- Boundary Line

\_\_\_\_ Demolished

| Dwg No                       | Dra      |
|------------------------------|----------|
| 019HI-A-06-004               | ι        |
| Drawing                      | Check    |
| Existing Southwest Elevation | ι        |
| Scale                        | Issue Da |
| 1:100 @ A3                   | 24.04.2  |
| Û                            | 5m       |

Date

Status For Planning

Description

www.upp-planning.co.uk info@upp-planning.co.uk 0208 202 9996 74 Brent St, Hendon, London NW4 2ES

Client Josh Moore

Rev No.

\_ Notes: