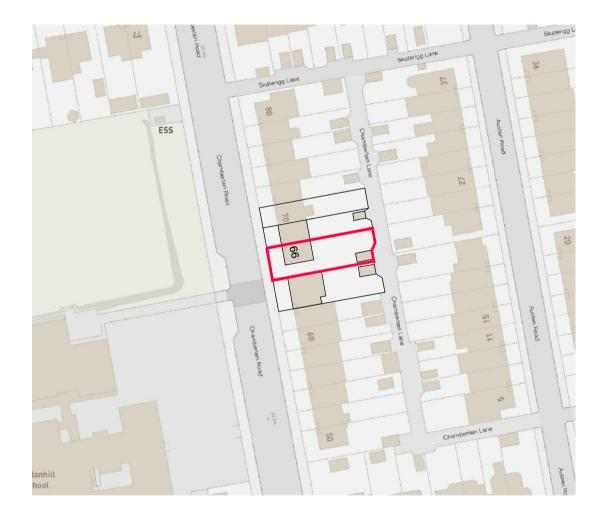
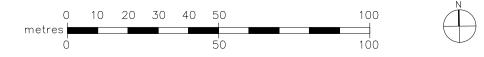
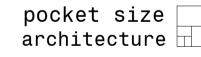


Revisions



Ordnance map by Historic Environment Scotland © Copyright and database right 2019. All rights reserved. Ordnance Survey licence number 100057073 LOCATION PLAN SCALE 1:1250@A4





t: 07771982736 e: info@pocketsizearchitecture.com w: pocketsizearchitecture.com

Drawing Category PLANNING

Project

66 Chamberlain Road

Drawing

Location Plan

^{Scale} 1:1250 ^{Size} A4 ^{Date} Jan 2024

 $\underset{No.}{^{Job}} 2022\text{-}07 \quad \underset{No.}{^{Drawing}} 101 \quad \overset{By}{\overset{}} \text{KC} \quad \overset{Rev}{\overset{}}$