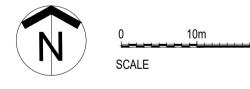
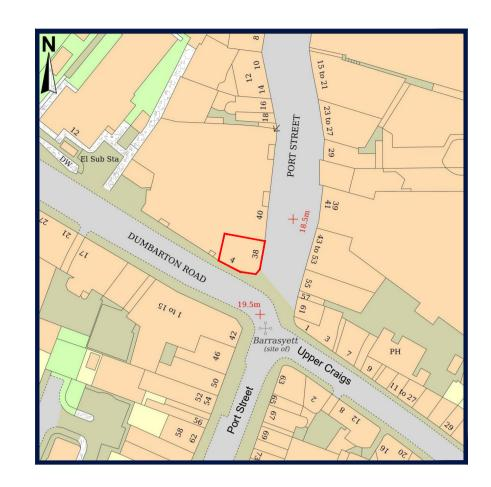


BLOCK PLAN - 1:500 @ A1

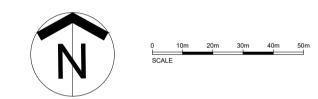


SIGNAGE KEY:

Fascia Sign
Projecting Sign
Statutory Signage
ATM Surround
Safety Manifestations
Privacy Vinyl

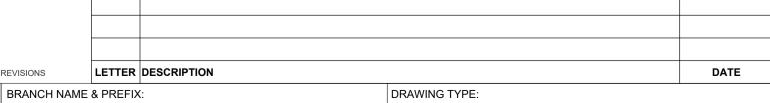


LOCATION PLAN - 1:1250 @ A1



OS Map extracts from: UK Planning Maps

© Crown copyright and database rights 2024 OS 100054135. Map area bounded by: 279590,693174 279732,693316. Produced on 05 February 2024 from the OS National Geographic Database. Supplied by UKPlanningMaps.com. Unique plan reference: p2e/uk/1054557/1420785



Boleyn House, St Augustines Business Park, Whitstable Kent CT5 2QJ © This drawing remains the Copyright of Four Architecture and Design and may not be reproduced in whole or in any part without prior written permission.

NOTE:
All proprietory goods and materials are to be fitted in accordance with manufacturer's instructions. Codes of Practise and British Standards. All dimensions to be verified by the Contractor on site. Do not scale drawings, work to figured dimensions only.

ALL REFERENCES SHOULD BE READ IN CONJUNCTION WITH THE MOST CURRENT NATIONWIDE DESIGN GUIDES.

