


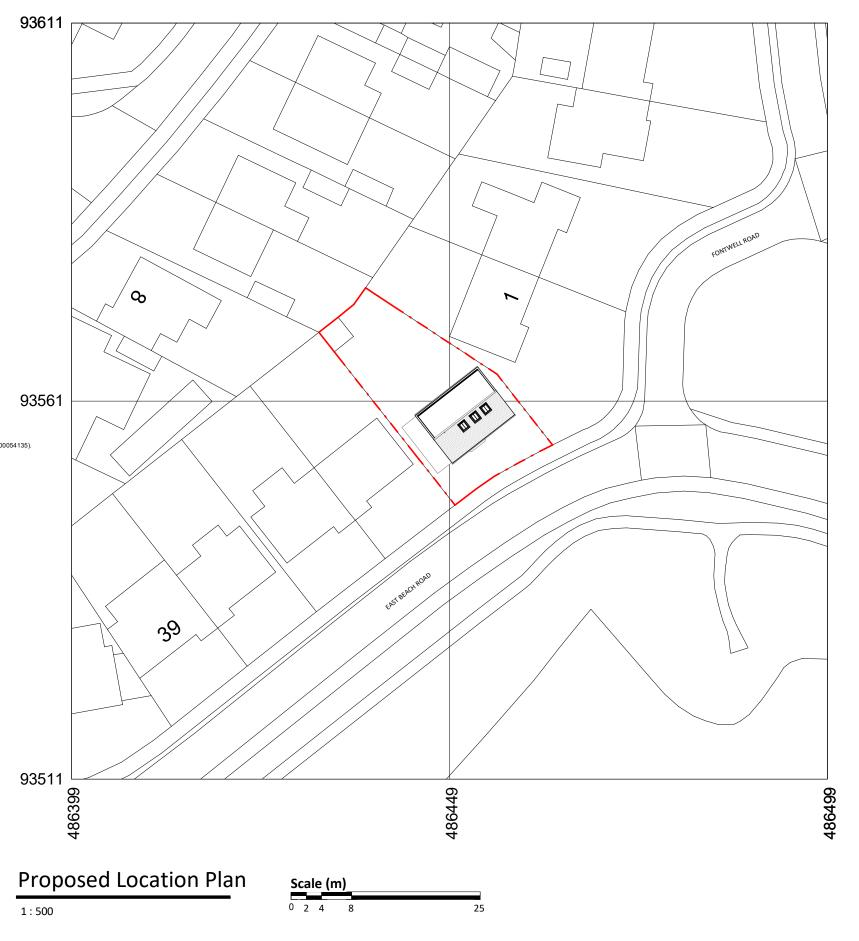
Produced on 03 April 2023 from the Ordnance Survey National Geographic Database and incorporating surveyed revision available at this date. This map shows the area bounded by 486399 93511,486499 93511,486499 93611,486399 93611,486399 93511 Crown copyright and database rights 2023 OS 100054135. Supplied by copia ltd trading as UKPlanningMaps.com a licensed Ordnance Survey partner (OS 100054135).

Data licence expires 03 April 2024. Unique plan reference: v1c//930888/1256037

Existing Site Plan

1:1250



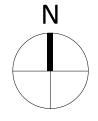


The use of this data by the recipient acts as an agreement of the following statements. Do not use this data if you do not agree with any of the following statements:-

All drawings are based upon site information supplied by third parties and as such their accuracy cannot be guaranteed. All features are approximate and subject to clarification by a detailed topographical survey, statutory service enquiries and confirmation of the legal boundaries.

The controlled version of this drawing should be viewed in DWF or PDF format not DWG or other formats. All prints of this drawing must be made in full colour.

Check all dimensions on site. Report any discrepancies in writing to CBLS Consultants before proceeding.



P01	Date	Drawn By	
First Issue	03.04.2023	LS	
Amendment			

Planning

Residential Extension 47 E Beach Road, PO20 0ER_

Site Information Existing / Proposed Site Plans

Originator Zone Level Type Role Number EAST1 - CBLS -00-ZZ-DR-A-0001 CBLS Project No. Scale at A3 Drawn By Status Revision 0001-_ __LS__S4__P01_ ___As___ info@cblsconindicatedk

www.cblsconsultants.co.uk

