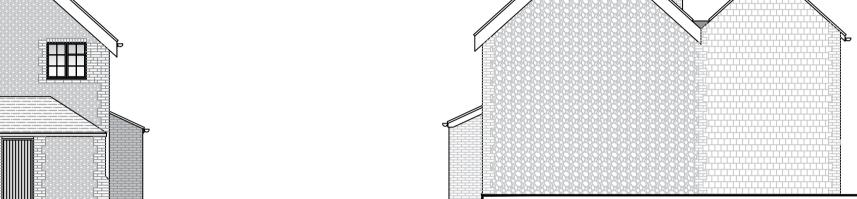


Existing Front Elevation (Scale 1:100)

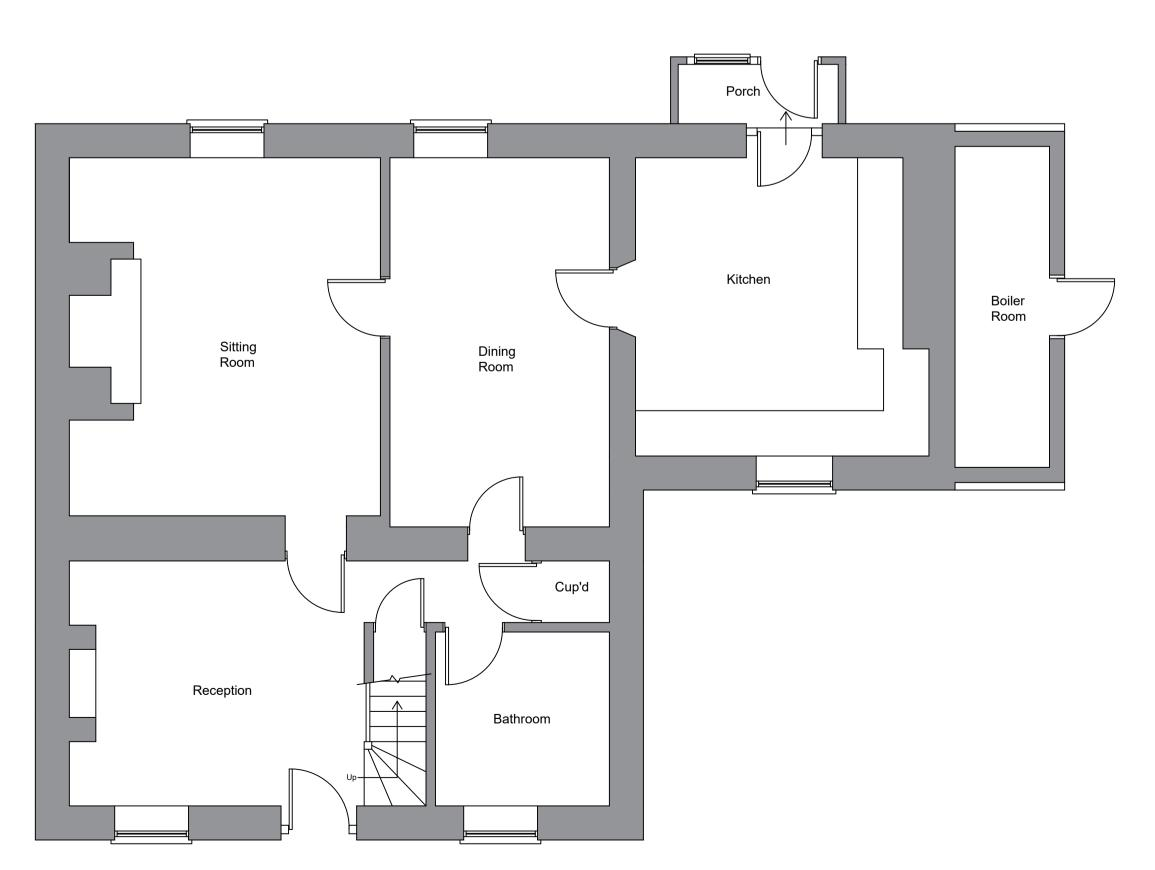
Existing Rear Elevation (Scale 1:100)



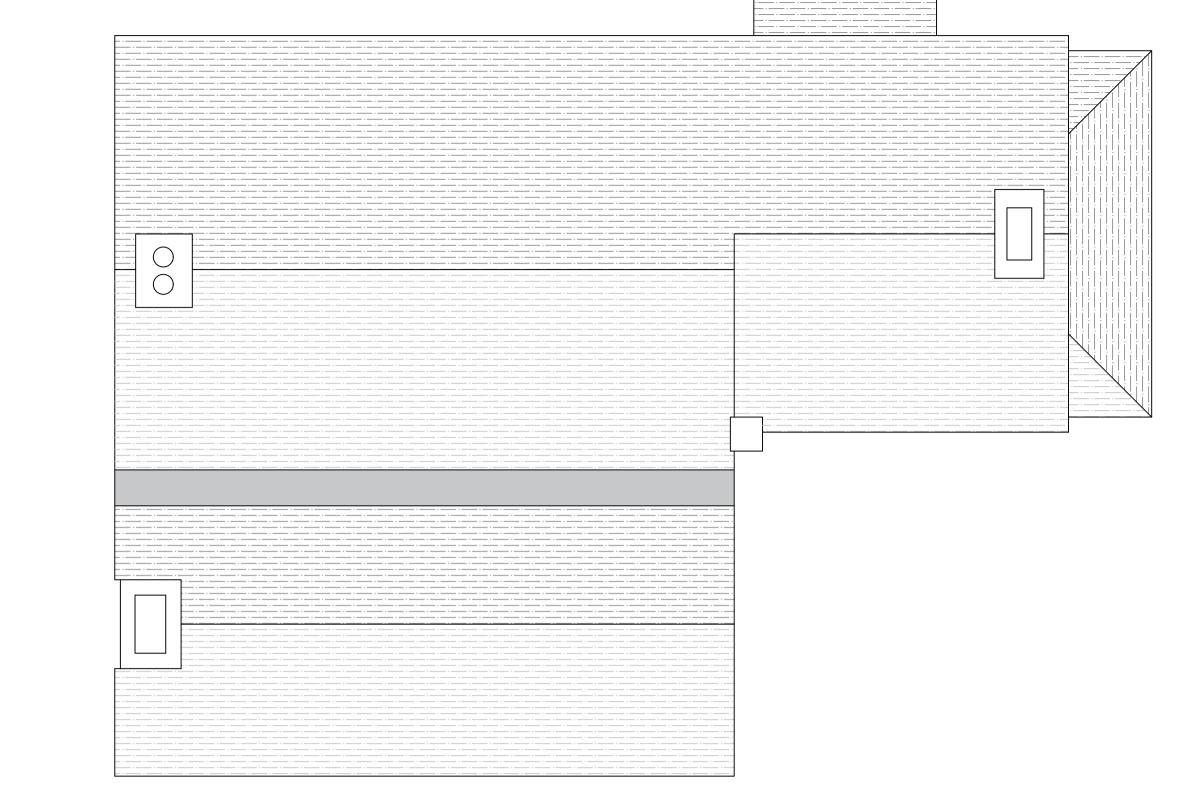


Existing Side Elevation (Scale 1:100)

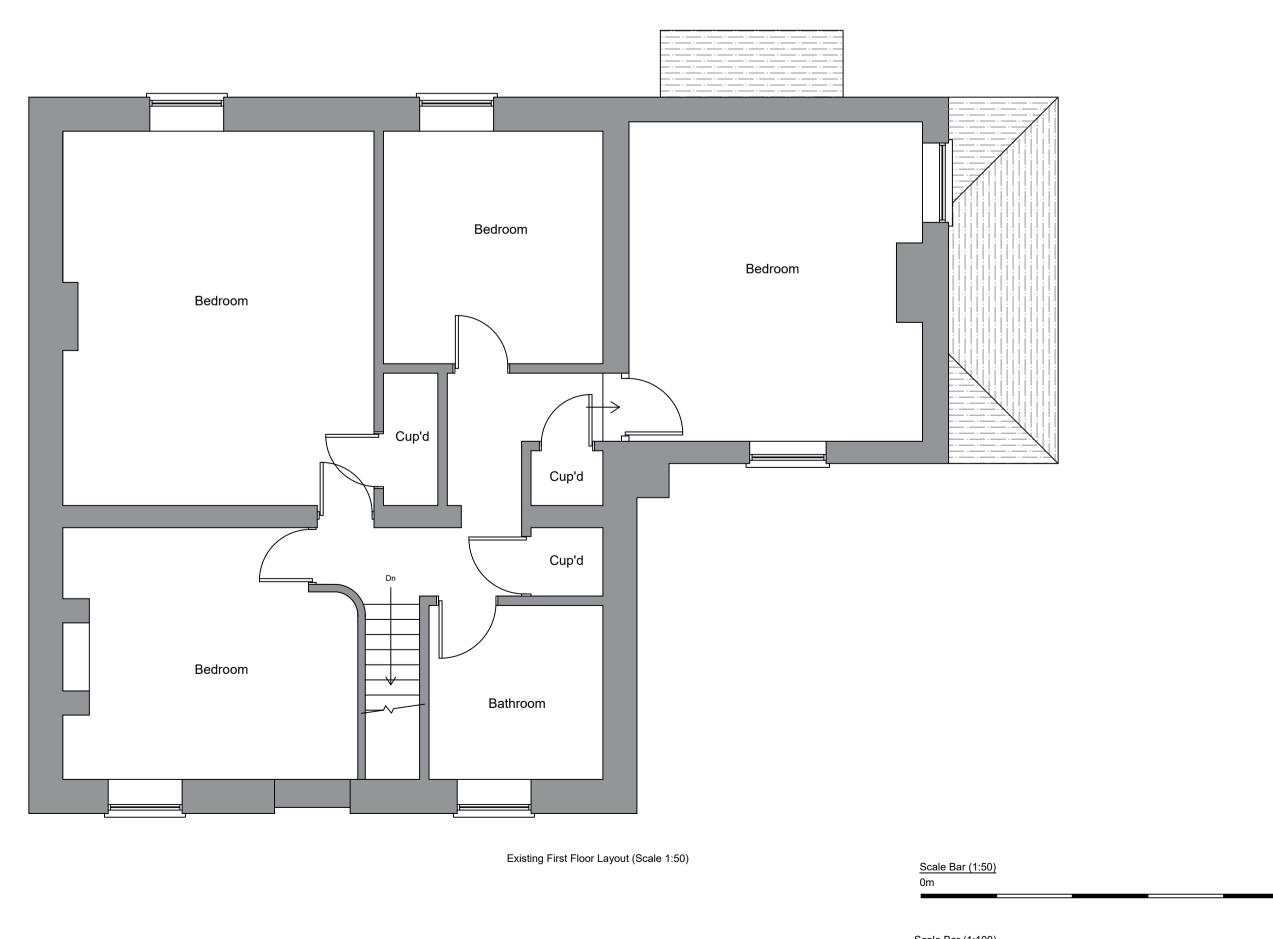
Existing Side Elevation (Scale 1:100)

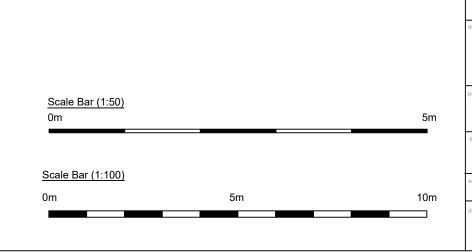


Existing Ground Floor Layout (Scale 1:50)



Existing Roof Plan (Scale 1:50)





ASSOCIATES Chartered Surveyors date:
As noted @ A1 February 2024

2024.410.01