


Location Plan Scale 1:1250 @ A1 1:2500 @ A3

0 20.0 30.0 40.0 50.0 M



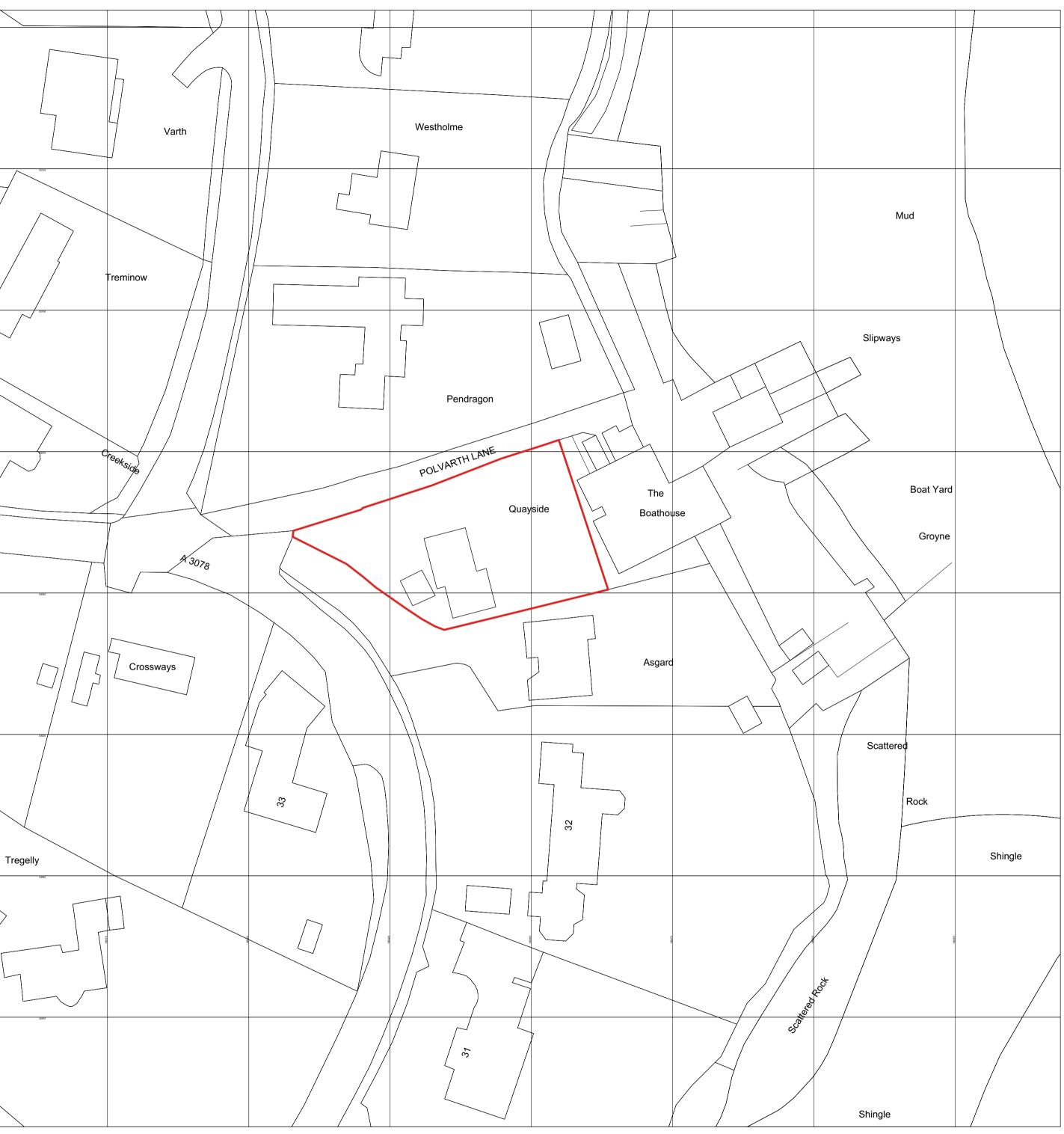
Key

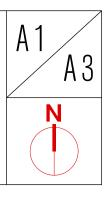
Site subject to current pre-app advice

HAZARDS LEADING TO UNUSUAL OR SIGNIFICANT RISK DURING THE CONSTRUCTION PROCESS ARE IDENTIFIED ON THIS DRAWING AS: SAWKINGS ARCHITECTS SPECIFIC RISKS & HAZARDS:

NOTE: THE LIST ABOVE IDENTIFIES CERTAIN RISKS WHICH ARE DEEMED TO BE UNUSUAL, Abnormal or unexpected to a competent contractor carrying out work of this Nature but does not cover all possible situations which may be encountered during The construction process. It is therefore the main contractor's responsibility to identify any further Risks/Hazards and take appopriate action. Ordnance Survey, (c) Crown Copyright 2024. All rights reserved. Licence number 100022432 Location Plan

Scale 1:500 @ A1 1:1000 @ A3







NOTES

- Default drawing size is A1 - To print at A3 please 'scale by 50%' - Check printed scale against scale bar above

DRAWING DATE: 26/02/2024 *Sawkings Architects Ltd. copyright 2024*.

This drawing must not be reproduced in part or whole without prior written consent. Scale to be checked against scale bar as this drawings has been provided electronically.

Check and confirm all dimensions on site prior to commencing work. IF IN DOUBT ASK.

REV.	DATE	NOTES
D2 P1	22/02/2024 26/02/2024	Revised draft issue to client Pre-Application issue

PROJECT Quayside, Polvarth Lane, St Mawes

CLIENT

Simon Parsons



DRAWING TITLE
OS MAP and Location