PLANTING AND LANDSCAPE Condition 7 UTT/23/3027/FUL

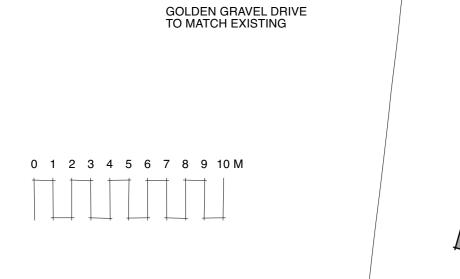
Items 14 and 15 - retained and proposed boundary fence - natural softwood featheredge panels with

Item 11 existing lawn retained





SITE PLAN LOWER BROOMFIELDS 1:200

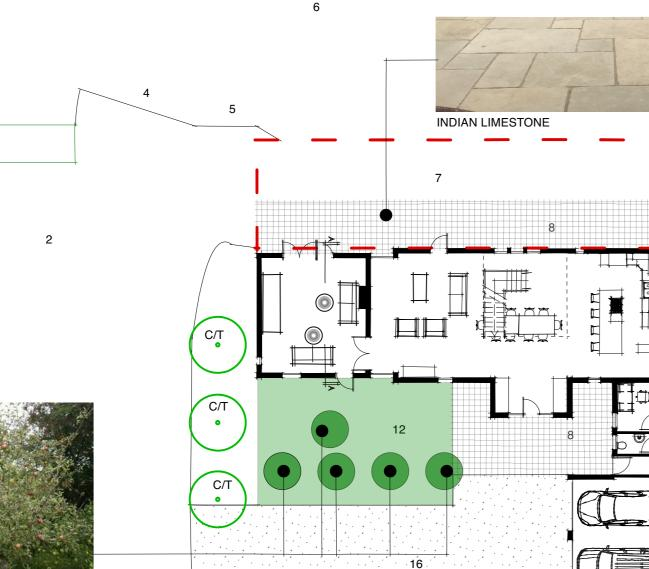








1



11

13

14

Items 2 and 3 existing gravel drive and hedge retained



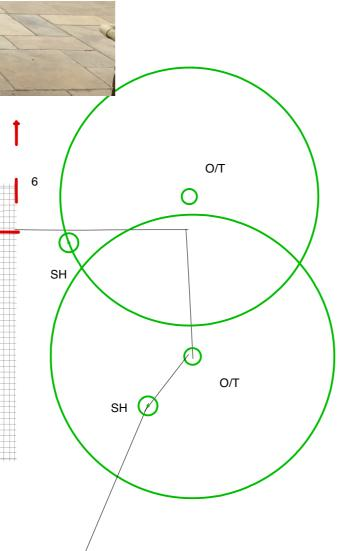
Items 4 and 5 existing galvanised gate retained with new estate fence to match



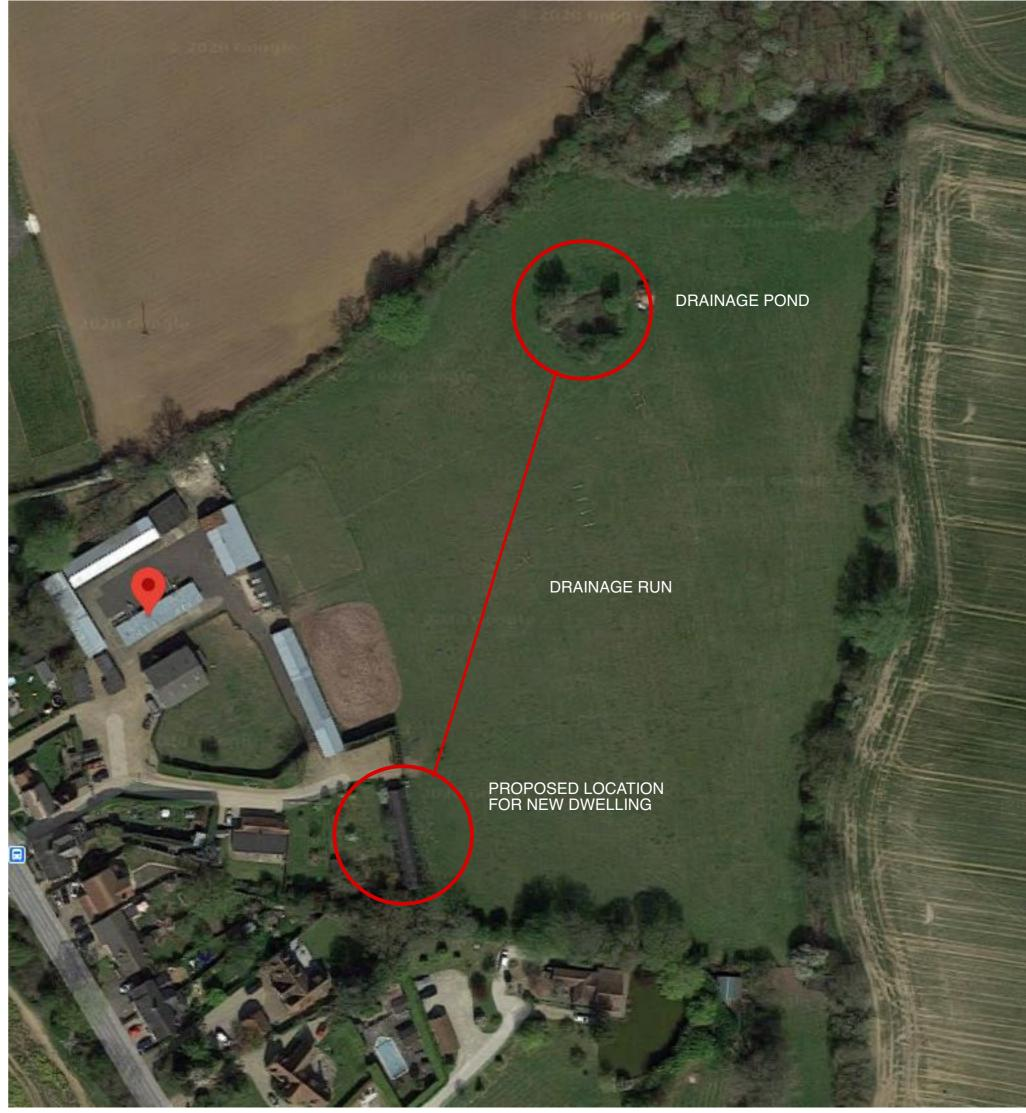


6963





APPROVED DRAINAGE SCHEME



- 1. Storage shed 2. Gravel drive
- 3.
- Hedge
- 4. Gate
- Estate fencing 5.
- 6. Pasture
 - Nissen hut/storage demolished as approved scheme UTT/21/2911/FUL
- 7. 8. Terrace
- Refuse/recycle store 9.
- 10. Cycle store
- 11. Garden
- 12. Lawn with new apple trees
- 13. Existing bungalow
- 14. New softwood fence boundary with bungalow

- Softwood fence boundary with neighbour 15.
- 16. Driveway
- Small conifer tree to be retained C/T
- O/T Oak tree retained
- SH Shrub to be retained



19 Beehive Court Hatfield Heath Bishops Stortford Hertfordshire CM22 7EU t 01279 731770 e info@markhomerdesign.co.uk www.markhomerdesign.co.uk

Given dimensions shall take precedence over scaled. Contractor to check all dimensions prior to any demolition, procurement, fabrication or construction/installation on site and advise any discrepancies. Scale bars where shown are for guidance only

Copyright © Mark Homer Design

client

Mr and Mrs P Snell

projec

Proposed New Link and double garage Lower Broomfields Little Hallingbury

scale

General landscape and site plan

March 2024

1:200

drawing no

LBND 24/LAND/02