



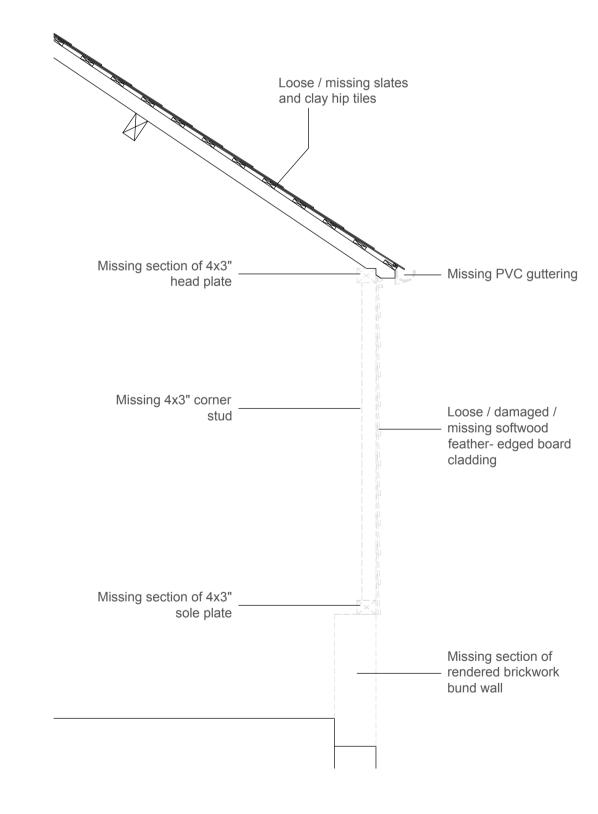
Produced on 08 March 2024 from the Ordnance Survey National Geographic Database and incorporating surveyed revision available at this date.

This map shows the area bounded by 471762 151298,471904 151298,471904 151440,471762 151298

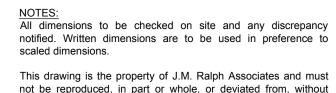
Crown copyright and database rights 2024 OS 100054135. Supplied by copla ltd trading as UKPlanningMaps.com a licensed Ordnance Survey partner (OS 100054135).

Data licence expires 08 March 2025. Unique plan reference: v2e/1070907/1442127

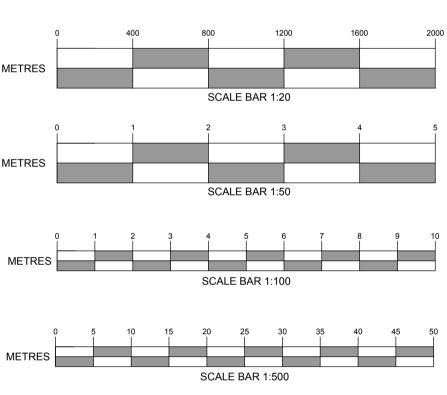
Location Plan (1:1250)

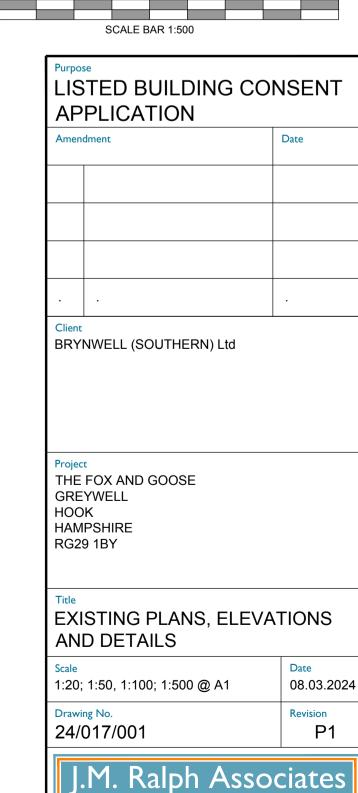


Existing Section (1:20)



not be reproduced, in part or whole, or deviated from, without





Chartered Building Surveyors

RICS

6-7 Culverin Square Limberline Road

Email: jason@jmralph.com Tel. 07990 617707

Portsmouth Hampshire PO3 5BU