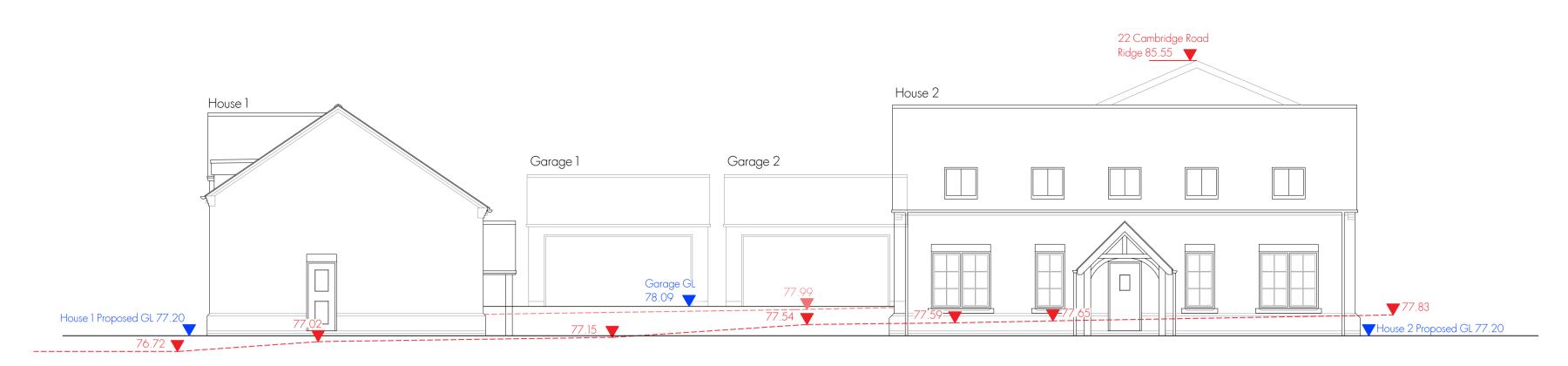
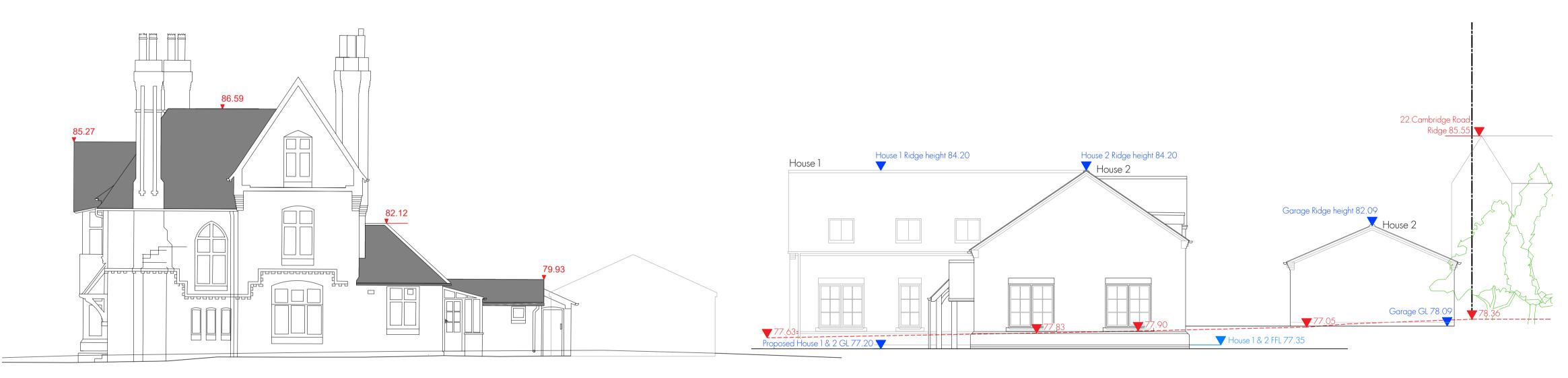
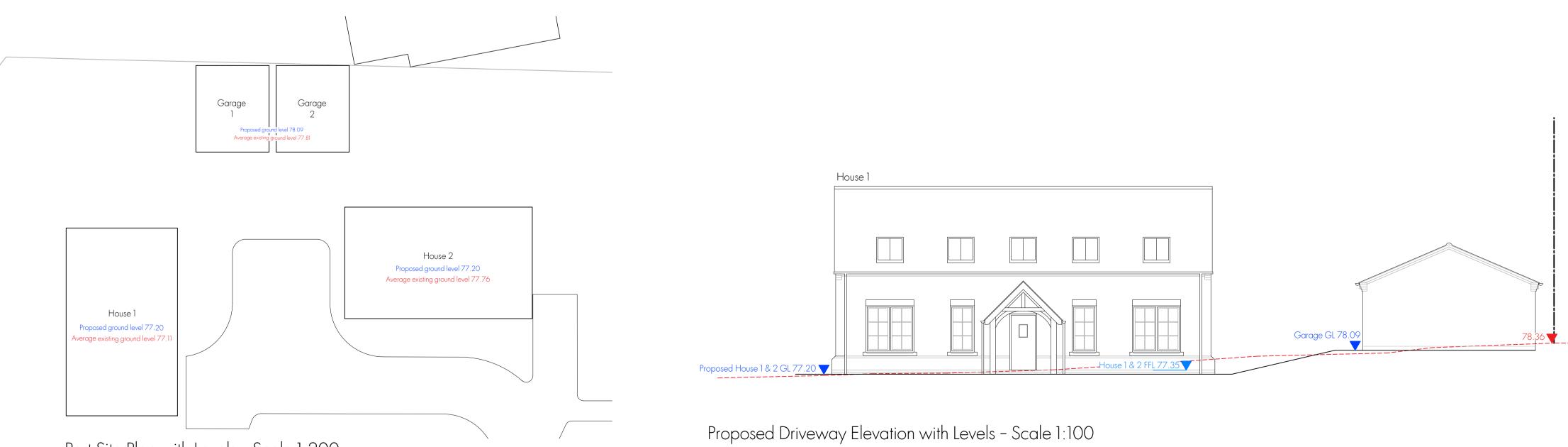
THIS DRAWING IS COPYRIGHT PRINTED OR ELECTRONIC COPIES OF THIS PLAN CAN BE SCALED FOR PLANNING PURPOSES ELECTRONIC DATA IS NOT TO BE AMENDED/DELETED WITHOUT RM JAMES PERMISSION

----- Dashed line indicates existing topography



Proposed Road Elevation with Levels - Scale 1:100





Part Site Plan with Levels - Scale 1:200

Cambridge Road Elevation with Levels - Scale 1:100

Кеу	
	Dashed line indicates existing topography
78.36	Existing levels
Garage GL 78.36	Proposed levels

PROJECT Proposed Dwellings, Land behind The Mount, Cambridge Road, Cosby DRAWING Proposed and Existing Levels Scale as noted @ A1 DATE March 2024 STATUS PLANNING PROJECT NO Project NO DRAWING NO NO	DISCLAIMER NOTES DRAWING SUBJECT TO FOLLOWING CONDITIONS: SITE LEVEL SURVEY CONFIRMATION OF LEGAL BOUNDARY & EASEMENTS GROUND INVESTIGATION BY OTHERS STATUTORY AUTHORITY SERVICES INVESTIGATION PLANNING AUTHORITY COMMENTS/APPROVAL HIGHWAY AUTHORITY COMMENTS/APPROVAL CONSERVATION OFFICER COMMENTS/APPROVAL BUILDING CONTROL OFFICER COMMENTS/APPROVAL FLOOD RISK ASSESSMENT PARTY WALL ACT 1996	
OTI6 286 6370 enquiries@rmjames.co.uk www.rmjames.co.uk CLIENT Skubala Ltd PROJECT Proposed Dwellings, Land behind The Mount, Cambridge Road, Cosby DRAWING Proposed and Existing Levels SCALE as noted @ A1 DATE March 2024 STATUS PLANNING PROJECT NO DRAWING NO REVISION		
enquiries@rmjames.co.uk www.rmjames.co.uk CLIENT Skubala Ltd PROJECT Proposed Dwellings, Land behind The Mount, Cambridge Road, Cosby DRAWING Proposed and Existing Levels SCALE as noted @ A1 DATE March 2024 STATUS PLANNING PROJECT NO DRAWING NO REVISION	Hrchitectural Design and Technology	ł
Skubala Ltd PROJECT Proposed Dwellings, Land behind The Mount, Cambridge Road, Cosby DRAWING Proposed and Existing Levels SCALE as noted @ A1 DATE March 2024 STATUS PLANNING PROJECT NO DRAWING NO REVISION	enquiries@rmjames.co.uk	
PROJECT Proposed Dwellings, Land behind The Mount, Cambridge Road, Cosby DRAWING Proposed and Existing Levels SCALE as noted @ A1 DATE March 2024 STATUS PLANNING PROJECT NO DRAWING NO REVISION		
Proposed Dwellings, Land behind The Mount, Cambridge Road, Cosby DRAWING Proposed and Existing Levels SCALE as noted @ A1 DATE March 2024 STATUS PLANNING PROJECT NO DRAWING NO REVISION	Skubala Ltd	
Proposed Dwellings, Land behind The Mount, Cambridge Road, Cosby DRAWING Proposed and Existing Levels SCALE as noted @ A1 DATE March 2024 STATUS PLANNING PROJECT NO DRAWING NO REVISION		
Proposed and Existing Levels SCALE as noted @ A1 DATE March 2024 STATUS PLANNING PROJECT NO DRAWING NO	Proposed Dwellings, Land behind The Mount,	
SCALE as noted @ A1 DATE March 2024 STATUS PLANNING PROJECT NO DRAWING NO REVISION		-
STATUS PLANNING PROJECT NO DRAWING NO REVISION	Proposed and Existing Levels	
PROJECT No DRAWING No REVISION	SCALE as noted @ A1 DATE March 2024	
	status PLANNING	
		1