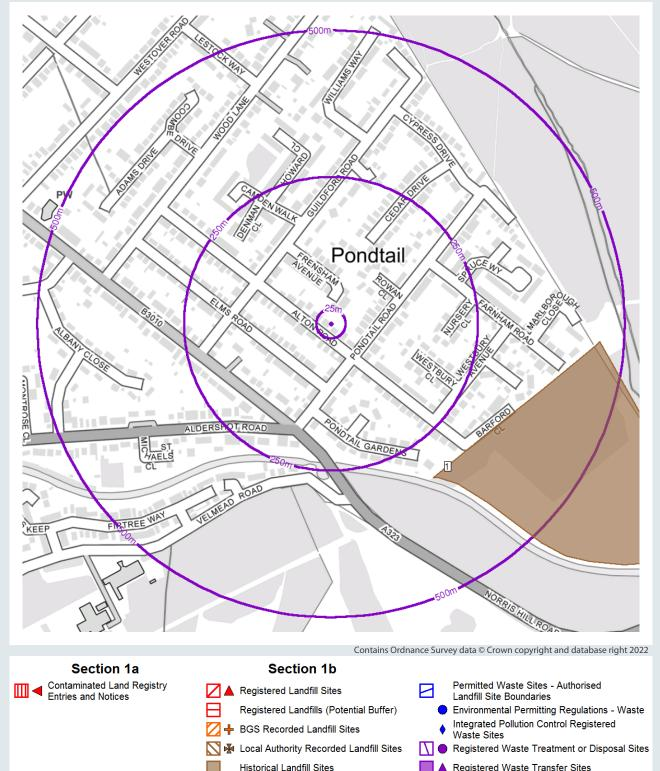
Section 1



Section 1a and 1b: Contaminated Land, Landfill and Waste

The map below shows the location of the Designated Contaminated Land and Landfill and Waste features highlighted within sections 1a and 1b of this report. Further details are shown on the following pages.



Section 1



Section 1a: Designated Contaminated Land

The data within this section tells you whether your property or surrounding area has been identified by the Local Authority as "Contaminated Land" under the Environmental Protection Act 1990. Should there be an indication of contamination, it is not necessarily a cause for concern. Your report will be assessed by our professional environmental consultants who will advise you what, if any, considerations need to be made should you proceed with the property purchase.

Enquiry				Result	
Has any contaminated land been identified within 500m of the property?					
Map ID	Reference	Location	Details	Distance	Contact
Contaminated Land Register Entries and Notices					

No factors identified for this property

Section 1b: Landfill and Waste

The information in this section is telling you about active and historic landfill and waste sites within 500 metres of the property. Having a landfill or waste site near your property does not necessarily mean that you or the property will be affected. However, it is something you need to be aware of, because landfill and waste can have a detrimental effect on the surrounding environment, house value and health. A closed landfill/waste site should be given equal consideration to an active site, because of landfill by-products. For instance, landfill with lots of organic material can continue to produce odours and gas for many years.

Enquiry			Result	
Have any landfill and waste	Have any landfill and waste sites been identified within 500m of the property?			
Map ID Reference	Location	Details	Distance Contact	
Registered Landfill Sites				
No factors identified f	or this property			
BGS Recorded Landfill Sites				
No factors identified f	or this property			
Local Authority Recorded La	ndfill Sites			
No factors identified f	or this property			
Local Authority Recorded La	ndfill Coverage			
The following list deta	ails the Local Authoritie	s that cover the search area who have made	e landfill data available:	
Hart District Counci	I	- Has no landfill data to supply	7	

Section 1

Map ID		Location	Details	Distance	Contac
	Hampshire County (Council	- Had landfill data but passed it to the re environment agency	elevant	8
			ability of Local Authority Recorded Landfill data ntacts indicated above.	i you may v	wish to
Histori	cal Landfill Sites				
1	Name: Alton Road Reference:	Fleet, Hampshire	Specified Waste Type: Deposited Waste included Household Waste	314m	1
	EAHLD12792		Date of Issue: Not Supplied		
			First Input Date: Not Supplied		
			Last Input Date: Not Supplied		
			Boundary Quality: As Supplied		
			Positional Accuracy: Positioned by the supplier		
Permit	ted Waste Sites - Auth	orised Landfill Site Bo	oundaries		
	No factors identified f	or this property			
Enviro	nmental Permitting Re	gulations - Waste			
	No factors identified f	or this property			
Integra	ated Pollution Control	Registered Waste Site	es		
	No factors identified f	or this property			
Regist	ered Waste Treatment	or Disposal Sites			
	No factors identified f	or this property			
Regist	ered Waste Transfer Sit	tes			
	No factors identified f	or this property			

Next Steps

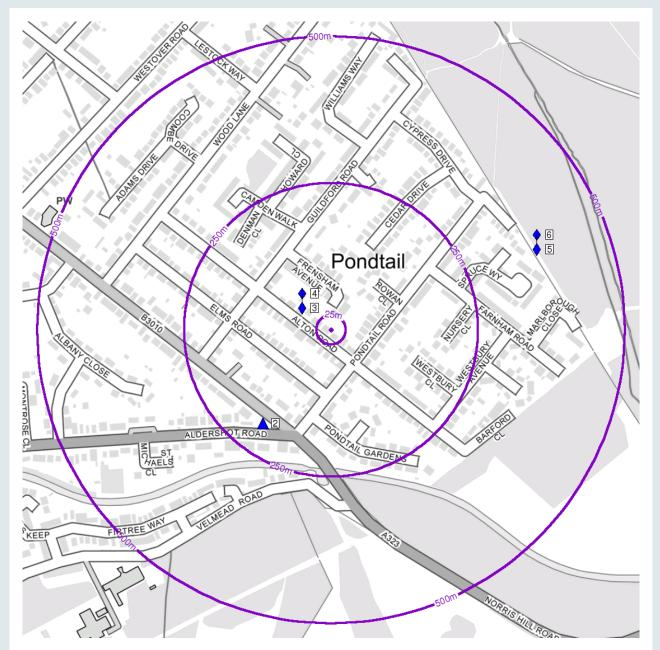
If you would like any further information in respect of the above findings we recommend that you get in touch with those listed in the 'Useful Contacts' section. Each contact reference shown in the above table relates to detailed contact information contained near the back of this report. Further information is also available in the 'Useful Information' section.

Section 1



Section 1c and 1d: Potential and Known Contamination

The map below shows the location of the Potentially Contaminative Activities and Known Pollution Incidents in sections 1c and 1d of this report. Further details are shown on the following pages.



Section 1c

- Local Authority Pollution Prevention and Controls
- Local Authority Integrated Pollution
 Prevention and Control
- Integrated Pollution Controls
- Environmental Permitting Regulations - Industry
- Consent to Discharge to Controlled Waters

- 🗙 Radioactive Substances Register
- ✤ Planning Hazardous Substance Consents
- Control of Major Accident Hazards Sites (COMAH)
- Notification of Installations Handling Hazardous Substances (NIHHS)
- ★ Explosive Sites

Contains Ordnance Survey data © Crown copyright and database right 2022

- Section 1d
- Local Authority Pollution Prevention and Control Enforcements
- Enforcement and Prohibition Notices
- Planning Hazardous
 Substance Enforcements
 Prosecutions Relating to
- Authorised Processes
 Environmental Pollution Incidents
- Prosecutions Relating to Controlled Waters

Section 1



Section 1c: Potentially Contaminative Activities

This section describes current and historic licensed activities within 500 metres of the property, which have the potential to cause contamination or have an impact on the environment. The licensed activities could range from pollution to air, land or water; storage or disposal of radioactive substances; or storage of hazardous or explosive materials. Licences may no longer be active, but the nature of the past activity means it could still have an impact.

Enquiry				Result	
Have an	y potentially contam	inative activities beer	n identified within 500m of the property?	Yes	
Map ID	Reference	Location	Details	Distance	Contact
Local A	uthority Pollution Prev	vention and Controls			
2	Name: Kings Road	160 Kings Road	Description: PG1/14 Petrol filling station	200m	2
	Service Station Reference: Hdc/	FLEET Hampshire	Status: Authorisation revoked		
	Ea/29	GU13 9DT	Date of Issue: 24th February 1999		
			Positional Accuracy: Manually positioned to the address or location		
Local A	uthority Integrated Pc	Ilution Prevention An	d Control		
	No factors identified for	or this property			
Integra	ted Pollution Controls				
	No factors identified for	or this property			
Environ	imental Permitting Re	gulations - Industry			
	No factors identified for	or this property			
Consen	t to Discharge to Cont	trolled Waters			
3	Name: Thames	Marlborough Close	Type: Sewage Discharge	80m	1
	Water Utilities Ltd Reference:		Discharge Type: Sewage Discharges - Pumping Station - Water Company		
	Temp.1465		Property Type: PUMPING STATION ON SEWERAGE NETWORK (WATER COMPANY)		
			Discharge Environment Type: Freshwater Stream/River		
			Receiving Water: Gelvert Brook		
			Status: Temporary Consents (Water Act 1989, Section 113)		
			Date of Issue: 2nd November 1989		
			Positional Accuracy: Located by supplier to within 100m		

Map ID	Reference	Location	Details	Distance	Contact
4	Name: Thames	Marlborough Close	Type: Sewage Discharge	80m	1
	Water Utilities Ltd Reference:		Discharge Type: Sewage Discharges - Pumping Station - Water Company		
	Temp.1465		Property Type: PUMPING STATION ON SEWERAGE NETWORK (WATER COMPANY)		
			Discharge Environment Type: Freshwater Stream/River		
			Receiving Water: Gelvert Brook		
			Status: Surrendered under EPR 2010		
			Date of Issue: 3rd September 2010		
			Positional Accuracy: Located by supplier to within 100m		
5	Name: Thames	Spruce Way	Type: Sewage Discharge	386m	1
	Water Utilities Ltd Reference: Temp.1948		Discharge Type: Sewage Discharges - Pumping Station - Water Company		
			Property Type: PUMPING STATION ON SEWERAGE NETWORK (WATER COMPANY)		
			Discharge Environment Type: Freshwater Stream/River		
			Receiving Water: Gelvert Stream		
			Status: Temporary Consents (Water Act 1989, Section 113)		
			Date of Issue: 2nd November 1989		
			Positional Accuracy: Located by supplier to within 100m		
6	Name: Thames	nes Spruce Way	Type: Sewage Discharge	386m	1
	Water Utilities Ltd Reference:		Discharge Type: Sewage Discharges - Pumping Station - Water Company		
	Temp.1948		Property Type: PUMPING STATION ON		
			SEWERAGE NETWORK (WATER COMPANY)		
			Discharge Environment Type: Freshwater Stream/River		
			Receiving Water: Gelvert Stream		
			Status: Surrendered under EPR 2010		
			Date of Issue: 3rd September 2010		
			Positional Accuracy: Located by supplier to within 100m		
Radioad	ctive Substances Regi	ster			
	No factors identified				

Section 1

Map ID	Reference	Location	Details	Distance Contact				
Plannin	Planning Hazardous Substance Consents							
	No factors identified for this property							
Control	of Major Accident Haz	zards Sites (COMAH)						
	No factors identified for	or this property						
Notifica	ition of Installations Ha	andling Hazardous Su	bstances (NIHHS)					
	No factors identified for	or this property						
Explosiv	ve Sites							
	No factors identified for this property							

Next Steps

If you would like any further information in respect of the above findings we recommend that you contact the relevant Local Authority or the Environment Agency/Natural Resources Wales. Contact details can be found in the 'Useful Contacts' section of this report. Further Information is also available in the 'Useful Information' section.



Section 1d: Known Contamination Incidents

The data within this section describes unpermitted activity in your area (e.g. polluting incidents, or exceedance of permitted allowance) where the activity led to a prosecution or enforcement of regulations. Whilst all of these records are historic, the nature of the incident may have long term effects.

Enquiry			Result
Have any known contaminati	ion incidents been id	entified within 500m of the property?	Νο
Map ID Reference	Location	Details	Distance Contact
Local Authority Pollution Prev	vention and Control E	nforcements	
No factors identified fo	or this property		
Enforcement and Prohibition	Notices		
No factors identified fo	or this property		
Planning Hazardous Substand	ce Enforcements		
No factors identified fo	or this property		
Prosecutions Relating to Auth	norised Processes		
No factors identified fo	or this property		
Environmental Pollution Incid	lents		
No factors identified fo	or this property		

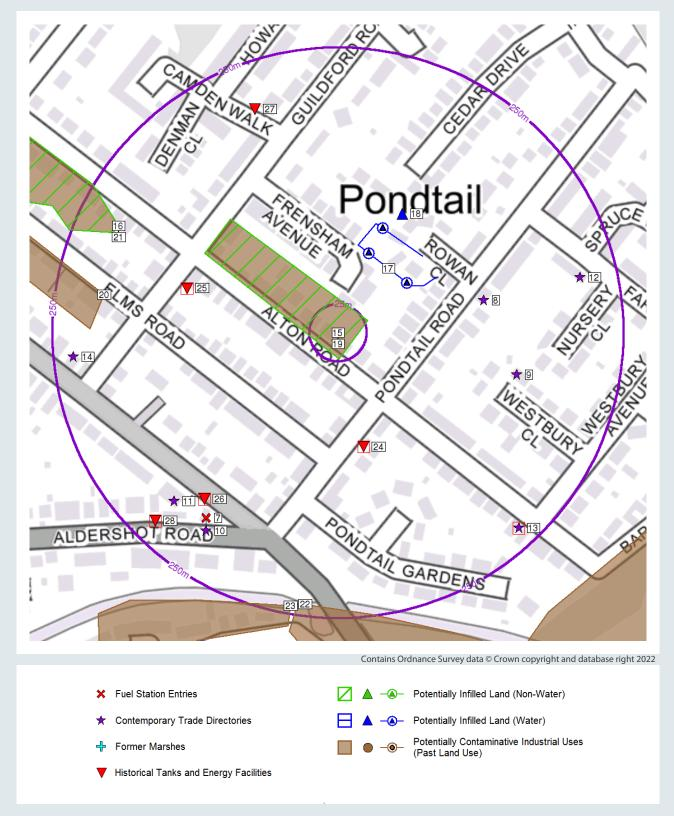
ap ID Reference	Location	Details	Distance Contact
rosecutions Relating to			
No factors identifi	ied for this property		

Section 1



Section 1e: Other Potential Contaminative Land Uses

The map below shows the location of the Other Potential Contaminative Land Uses highlighted within section 1e of this report. Further details are shown on the following pages.



Section 1



Section 1e: Other Potential Contaminative Land Uses

This section describes either current or historic activity, which could be considered to be contaminative. This section makes no statement about whether the activity requires a licence; however our environmental experts deem that the activities described in this section could lead to potential contamination. The information is taken from a variety of sources including trade directories, Landmark's extensive historical map collection and analysis of historic activity. Records are highlighted due to the potential for contamination to exist.

Enquiry				Result	
		rces of contaminatio	n been identified within 250m of the	Yes	
propert	y?				
Map ID	Reference	Location	Details	Distance	Contact
Fuel Sta	ation Entries				
7	Name: Kings Road Service Station	160 Kings Road Aldershot Road Fleet Hampshire GU51 3DT	Premises Type: Not Applicable Status: Obsolete Positional Accuracy: Automatically positioned to the address	200m	-
Conten	nporary Trade Director	ry Entries			
8	Name: Dynostar Uk Agent	32 Pondtail Road Fleet Hampshire GU51 3JJ	Classification: Garage Equipment Status: Inactive Positional Accuracy: Automatically positioned to the address	131m	-
9	Name: Leggero Forte	20 Westbury Close Fleet Hampshire GU51 3HR	Classification: Engineering Machine Services Status: Inactive Positional Accuracy: Automatically positioned to the address	161m	-
10	Name: Kings Road Service Station	160 Kings Road Fleet Hampshire GU51 3DT	Classification: Petrol Filling Stations Status: Inactive Positional Accuracy: Automatically positioned to the address	200m	-
11	Name: Lynchford Tyre Company	158 Kings Road FLEET Hampshire GU51 3DT	Classification: Tyre Dealers Status: Active Positional Accuracy: Automatically positioned to the address	207m	-

Map ID	Reference	Location	Details	Distance	Contact
12	Name: Stanley Fenton	A 2 Farnham Road Fleet Hampshire GU51 3JD	Classification: Lawnmowers & Garden Machinery - Sales & Service Status: Inactive Positional Accuracy: Automatically positioned to the address	217m	-
13	Name: Pallet Sales & Repairs	78 Alton Road Fleet Hampshire GU51 3HW	Classification: Pallets, Crates & Packing Cases Status: Inactive Positional Accuracy: Automatically positioned to the address	233m	-
14	Name: Cleanways	137 Kings Road Fleet Hampshire GU51 3DR	Classification: Commercial Cleaning Services Status: Inactive Positional Accuracy: Automatically positioned to the address	233m	-
13	Name: Pallet Sales & Repairs	78 Alton Road Fleet Hampshire GU51 3HW	Classification: Pallets, Crates & Packing Cases Status: Inactive Positional Accuracy: Automatically positioned to the address	233m	-
Former	Marshes				
	No factors identified fo	or this property			
Potent	ially Infilled Land (Non-	-Water)			

		,			
15	Not Supplied	Not Supplied	Unknown Filled Ground (Pit, quarry etc) Map Published Date: 1978	0m	-
16	Not Supplied	Not Supplied	Unknown Filled Ground (Pit, quarry etc) Map Published Date: 1978	214m	-
Potent	ially Infilled Land (Wat	er)			
17	Not Supplied	Not Supplied	Unknown Filled Ground (Pond, marsh, river, stream, dock etc) Map Published Date: 1961	72m	-
18	Not Supplied	Not Supplied	Unknown Filled Ground (Pond, marsh, river, stream, dock etc) Map Published Date: 1961	118m	-

Map ID	Reference	Location	Details	Distance	Contact
Potent	ally Contaminative	Industrial Uses (Past I	and Use)		
19	Not Supplied	Not Supplied	Class: Quarrying of sand & clay, operation of sand & gravel pits Map Published Date: 1912	0m	-
20	Not Supplied	Not Supplied	Class: Quarrying of sand & clay, operation of sand & gravel pits Map Published Date: 1897	208m	-
21	Not Supplied	Not Supplied	Class: Quarrying of sand & clay, operation of sand & gravel pits Map Published Date: 1897	214m	-
22	Not Supplied	Not Supplied	Class: Military Land Map Published Date: 1873 - 1938	240m	-
23	Not Supplied	Not Supplied	Class: Factory or works - use not specified Map Published Date: 1961	243m	-
Historio	cal Tanks And Energ	y Facilities			
24	Not Supplied	Not Supplied	Type: Electrical Sub Station Facilities Positional Accuracy: Positioned to location of cartographic text Date of Mapping: 1975	99m	-
24	Not Supplied	Not Supplied	Type: Electrical Sub Station Facilities Positional Accuracy: Positioned to location of cartographic text Date of Mapping: 1969	101m	-
25	Not Supplied	Not Supplied	Type: Electrical Sub Station Facilities Positional Accuracy: Positioned to location of cartographic text Date of Mapping: 1969	139m	-
25	Not Supplied	Not Supplied	Type: Electrical Sub Station Facilities Positional Accuracy: Positioned to location of cartographic text Date of Mapping: 1975	140m	_
26	Not Supplied	Not Supplied	Type: Potential Tanks Positional Accuracy: Positioned to location of cartographic text Date of Mapping: 1975	192m	-

Section 1

Map ID	Reference	Location	Details	Distance	Contact
26	Not Supplied	Not Supplied	Type: Potential Tanks Positional Accuracy: Positioned to location of cartographic text Date of Mapping: 1969	193m	-
27	Not Supplied	Not Supplied	Type: Electrical Sub Station Facilities Positional Accuracy: Positioned to location of cartographic text Date of Mapping: 1972	211m	-
28	Not Supplied	Not Supplied	Type: Electrical Sub Station Facilities Positional Accuracy: Positioned to location of cartographic text Date of Mapping: 1969	229m	-
28	Not Supplied	Not Supplied	Type: Electrical Sub Station Facilities Positional Accuracy: Positioned to location of cartographic text Date of Mapping: 1975	229m	-

Next Steps

If you would like any further information in respect of the above findings we recommend that you contact our Customer Services Team, whose details can be found in the 'Useful Contacts' section of this report. Further Information is also available in the 'Useful Information' section.