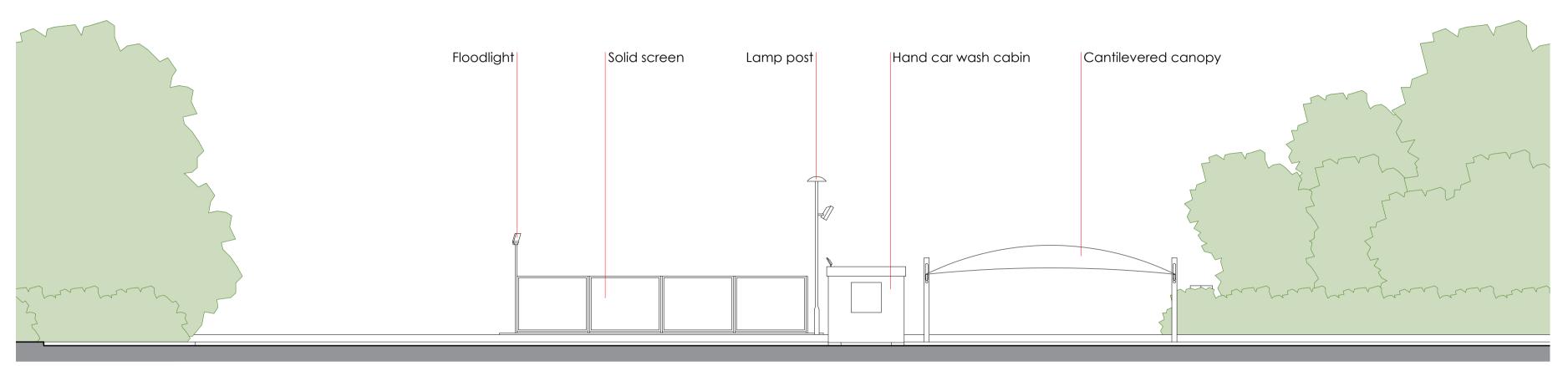
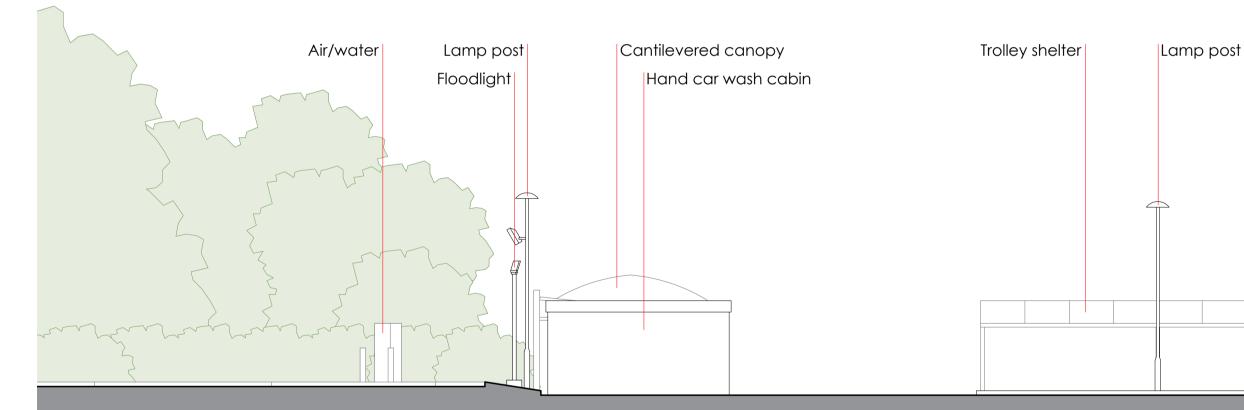


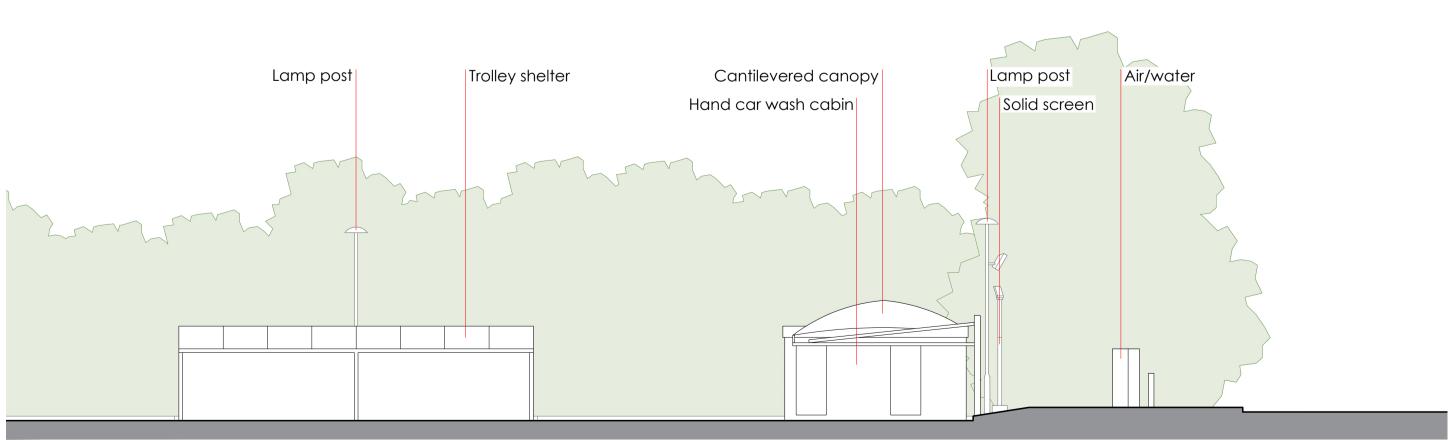
#### **NORTH ELEVATION** 1:100



### **SOUTH ELEVATION** 1:100



### WEST ELEVATION 1:100



## EAST ELEVATION 1:100

# **EXISTING SITE ELEVATIONS**





**SOUTH ELEVATION** 

#### **REVISIONS:**

REV NOTE

DATE

#### NOTES:

Adcock Associates have prepared this drawing for the sole and specific use of the client and are not responsible for any use of its contents by others. Hard copy prints may not scale accurately. All

levels are in metres and dimensions in millimeters unless specified otherwise. To be read in conjunction with all other relevant drawings and specifications. It must not be used for land transfer purposes and not for construction purpose.

The shape and size of the site has been taken from existing drawings prepared by others, accuracy and physical boundaries have not been authenticated.

Local Planning Authority: South Gloucestershire Council



EXISTING SITE ELEVATIONS JOB NO 23947-08 1:100 @ A1 DWG NO PA03 DRAWN DATE 16/04/2024 CHECKED DATE REVISION DATE RETAIL ROADSIDE DESIGN AND PLANNING DESIGN AND PLANNING Elto House Birmingham Road Stratford upon Avon CV37 0AQ +44(0)1789 414202 enquiries@adcockas.co.uk www.adcockassociates.co.uk



#### 15

20 m