Flood Risk Assessment

55 Stafford Rd, Croydon CR0 4NJ

Flood Zone:

"Your selected location is in flood zone 1, an area with a low probability of flooding."

SOURCE: ENVIRONMENTAL AGENCY, FLOOD MAP FOR PLANNING

Design action to mitigate flood risks:

- Any proposed paving is to be water permable.

- Water butts have been considered and will be confirmed with the client.





Flood map for planning

Your reference <Unspecified>

Location (easting/northing) **531244/164721**

Created **29 Apr 2024 21:20**

Your selected location is in flood zone 1, an area with a low probability of flooding.

You will need to do a flood risk assessment if your site is any of the following:

- bigger that 1 hectare (ha)
- In an area with critical drainage problems as notified by the Environment Agency
- identified as being at increased flood risk in future by the local authority's strategic flood risk assessment
- at risk from other sources of flooding (such as surface water or reservoirs) and its development would increase the vulnerability of its use (such as constructing an office on an undeveloped site or converting a shop to a dwelling)

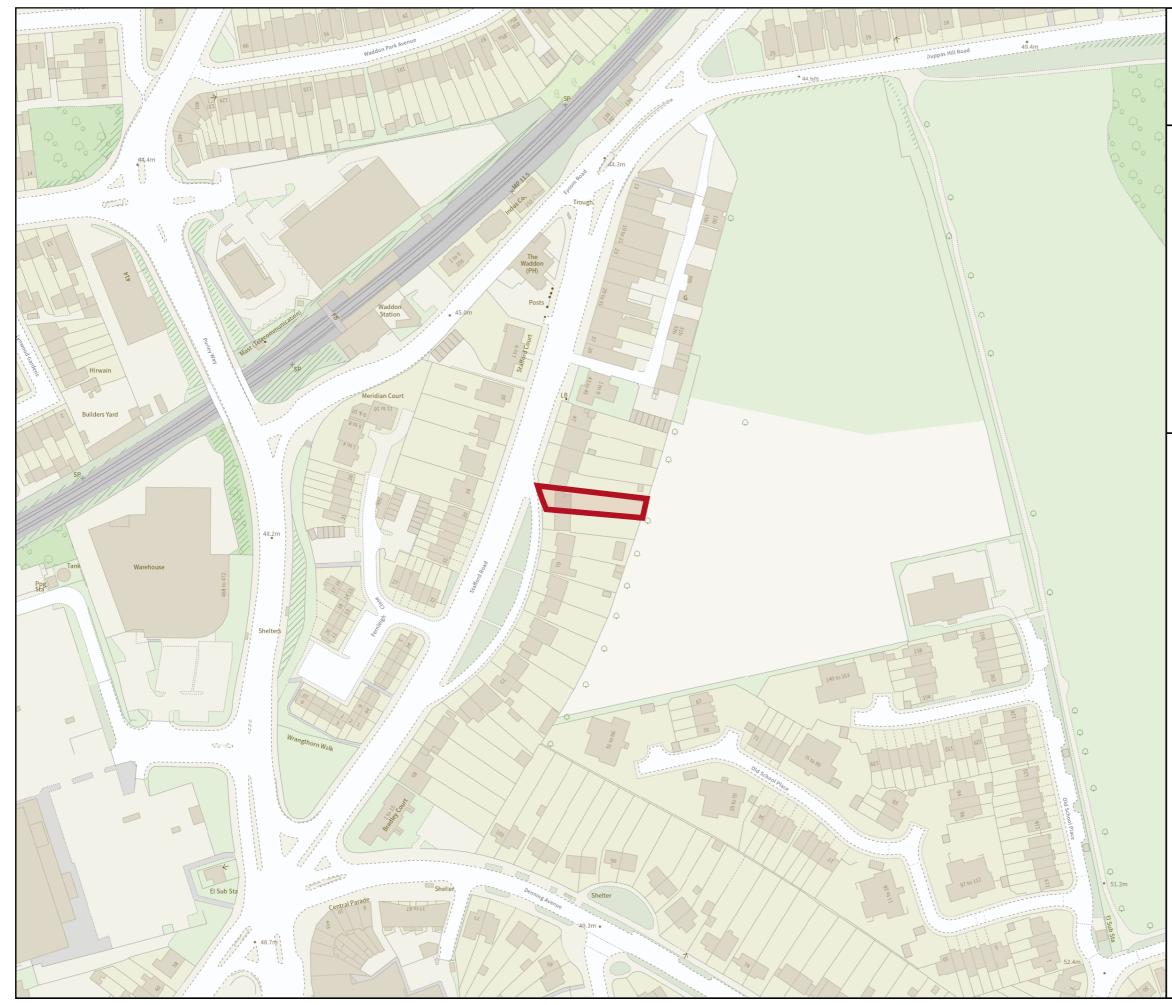
Notes

The flood map for planning shows river and sea flooding data only. It doesn't include other sources of flooding. It is for use in development planning and flood risk assessments.

This information relates to the selected location and is not specific to any property within it. The map is updated regularly and is correct at the time of printing.

Flood risk data is covered by the Open Government Licence **which** sets out the terms and conditions for using government data. https://www.nationalarchives.gov.uk/doc/open-government-licence/version/3/

Use of the address and mapping data is subject to Ordnance Survey public viewing terms under Crown copyright and database rights 2022 OS 100024198. https://flood-map-for-planning.service.gov.uk/os-terms



© Environment Agency copyright and / or database rights 2022. All rights reserved. © Crown Copyright and database right 2022. Ordnance Survey licence number 100024198.



Flood map for planning

Your reference <Unspecified>

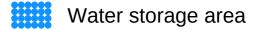
Location (easting/northing) 531244/164721


Scale 1:2500

Created 29 Apr 2024 21:20



- Flood zone 3
- Flood zone 2
- Flood zone 1
- Flood defence
- Main river





Page 2 of 2