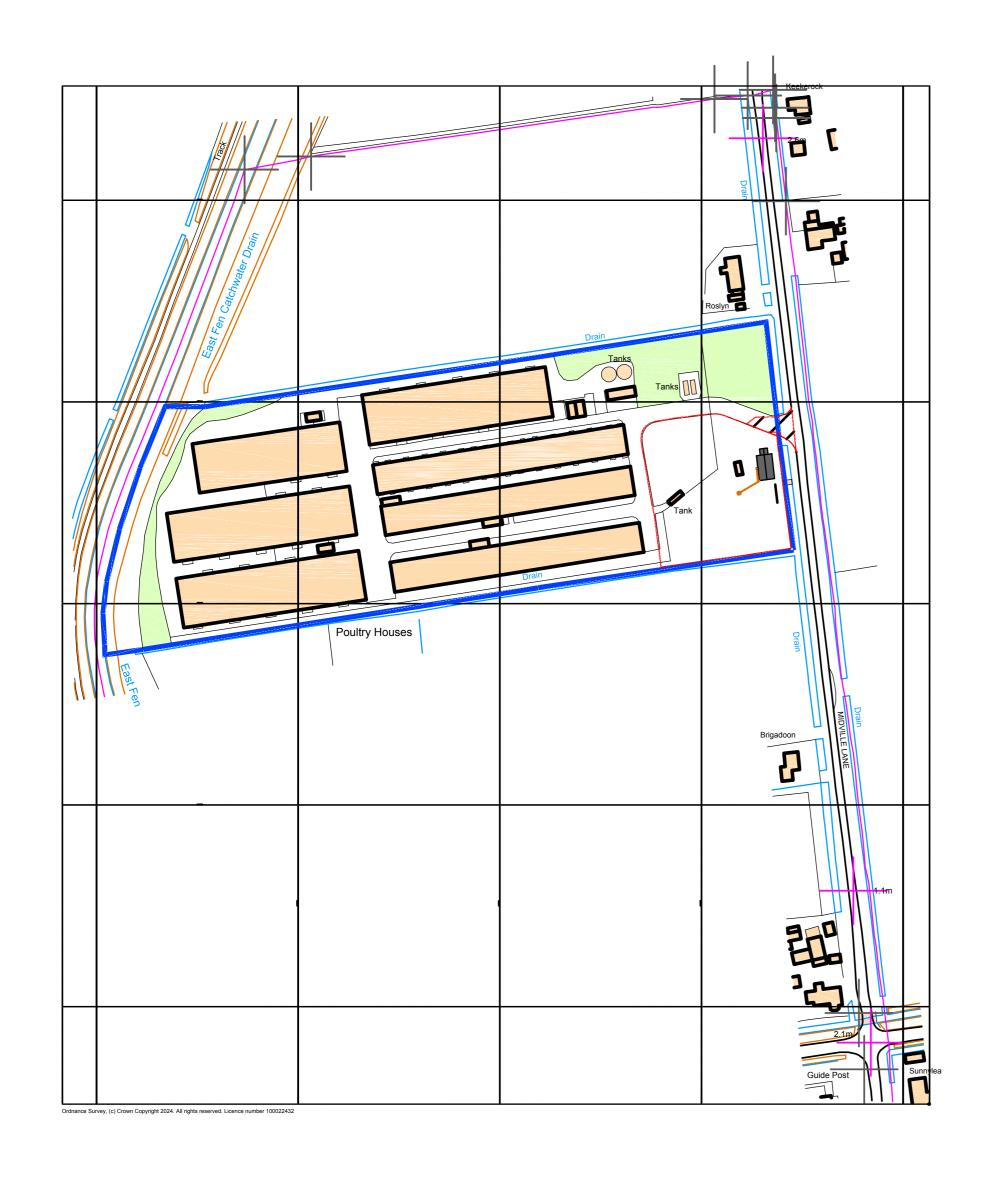
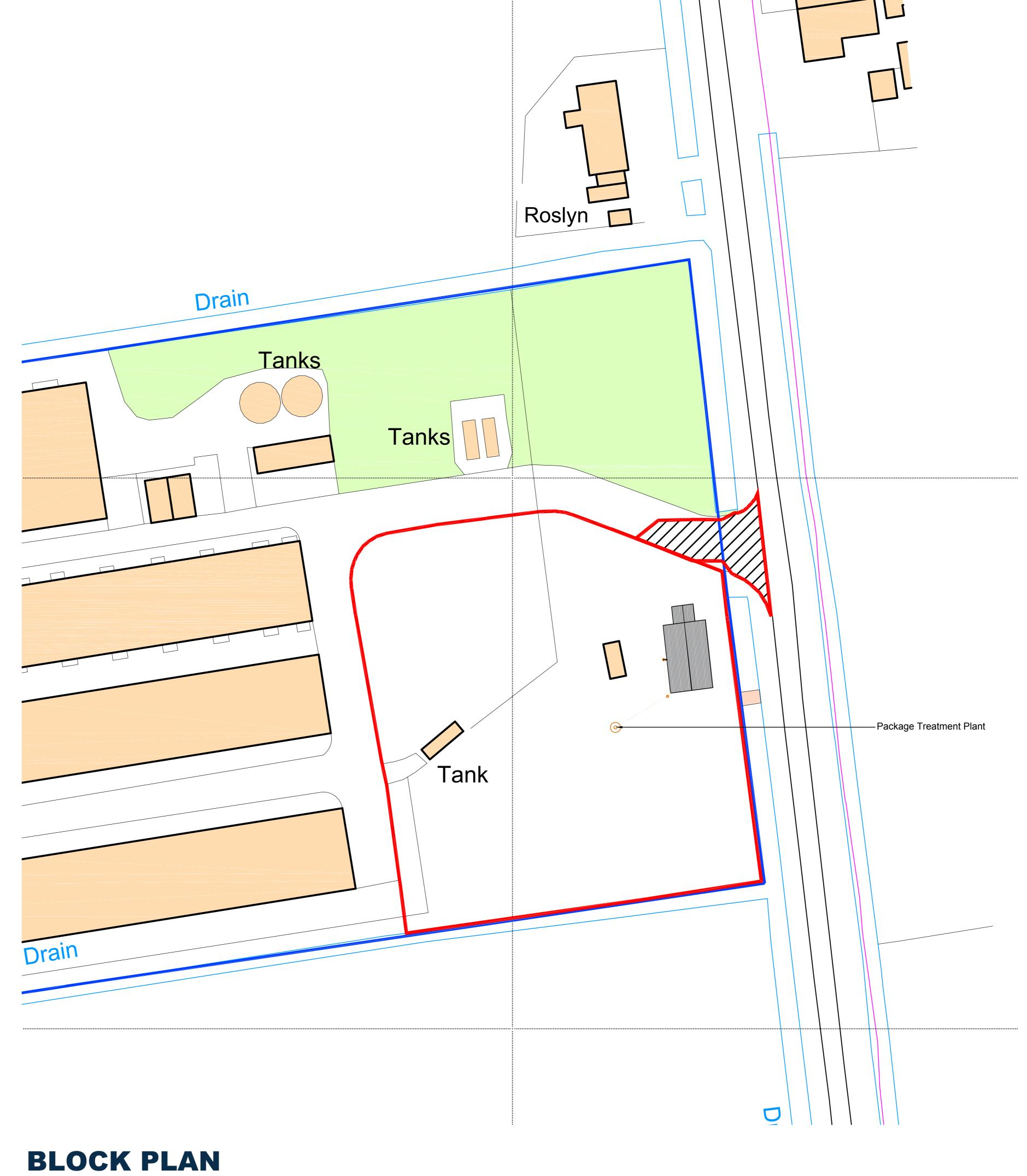
acorus'

Planning. Design. Property.



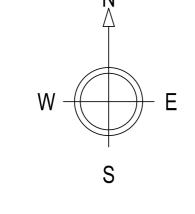


Ownership Boundary

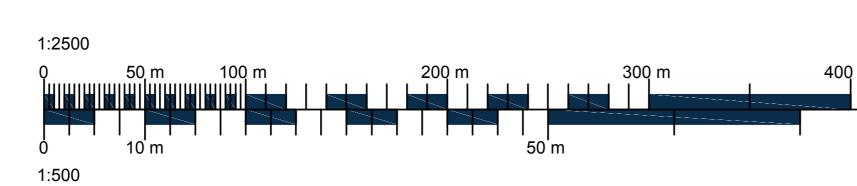
Site Boundary

## **LOCATION PLAN**

**Scale 1:2500** 



**Scale 1:500** 



Amber Real Estate Investments LTD The Poultry Farm, Midville Lane Boston, Stickney, PE22 8DN Dwelling
Location and Block Plan

SCALE

DATE DRAWN BY CHECKED BY AS SHOWN @A1 MAR 24 JT

JOB NO. DRAWING NO.

JW/2209/0324

A 02.05.24 Red line amends and addition of package treatment plant

Rev. Date. Amendment.

DRAWING NO. 200\_01

- Use written dimensions only. All dimensions to be checked on site and any discrepancies reported to ACORUS immediately. If in doubt ask.
   Where relevant, significant hazards have been identified on the drawing. Hazards which should be obvious to a competent contractor or unforeseeable have not been identified.
- This drawing is confidential and remains the exclusive property of ACORUS.
  Ordnance Survey Paper Map Copying Licence Number: 100039456.
  ACORUS Rural Property Services Ltd.