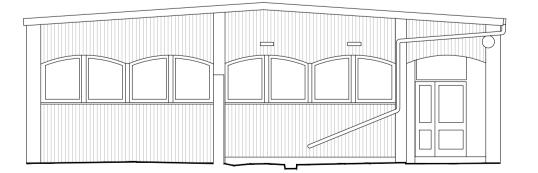
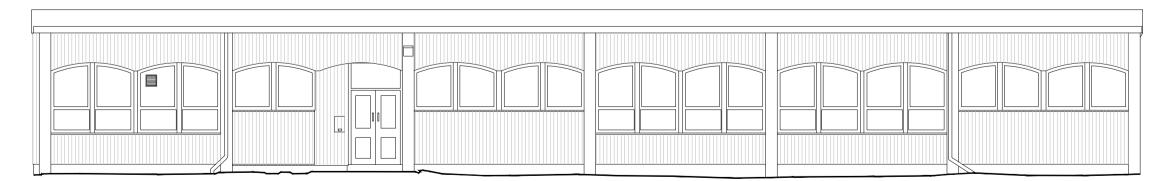
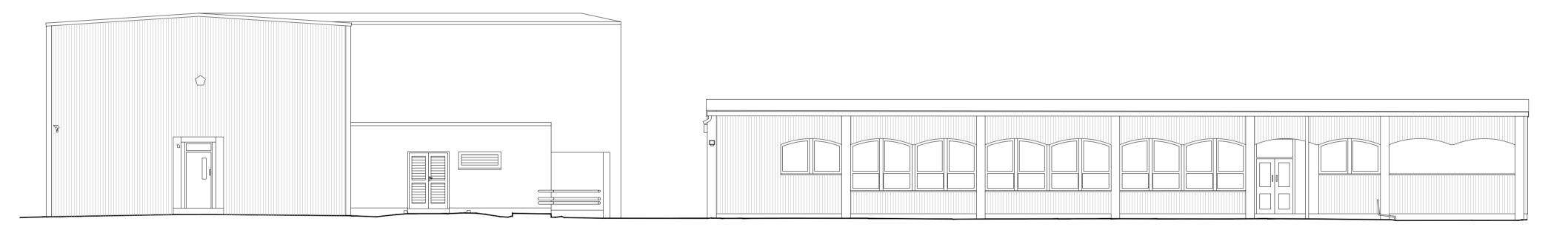
# EXISTING ELEVATION | ELEVATION 8



# EXISTING ELEVATION | ELEVATION 9



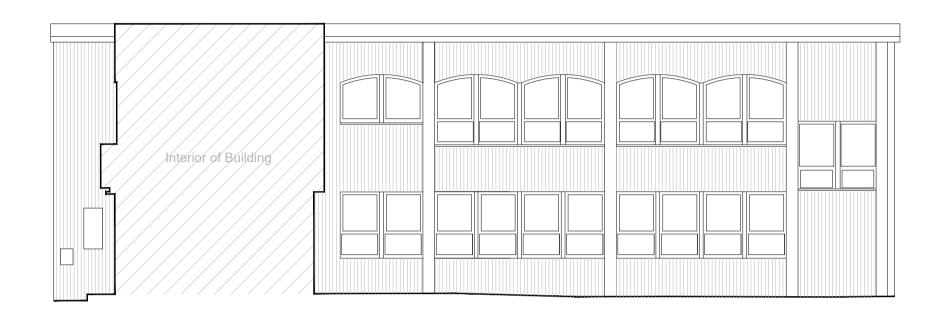
# EXISTING ELEVATION | ELEVATION 6

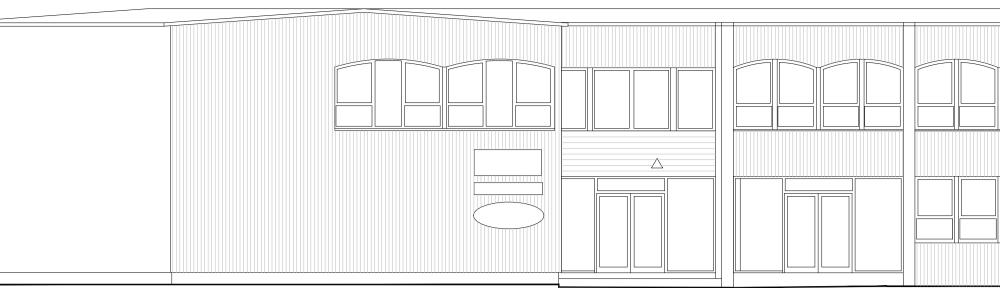


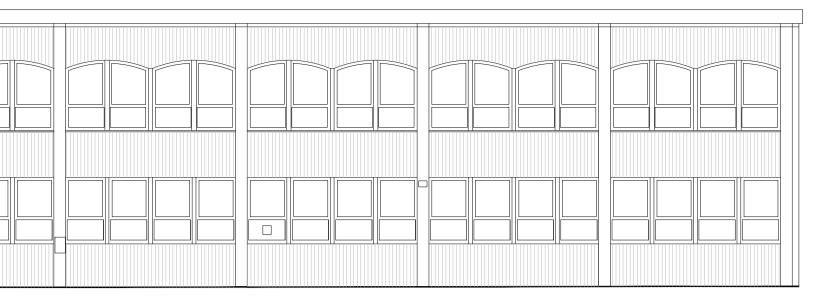
### EXISTING ELEVATION | ELEVATION 3

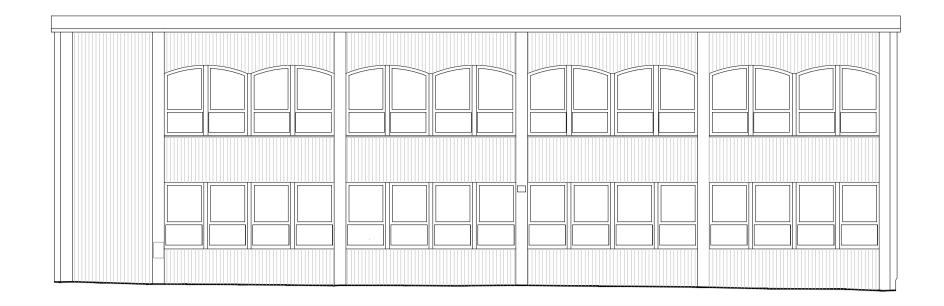
EXISTING ELEVATION | ELEVATION 1

# EXISTING ELEVATION | ELEVATION 4

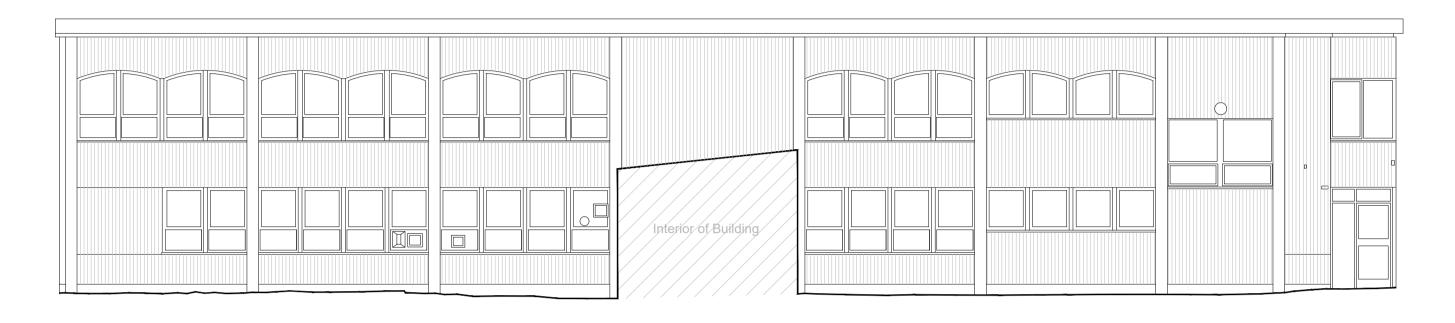




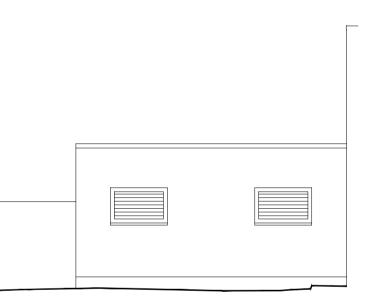


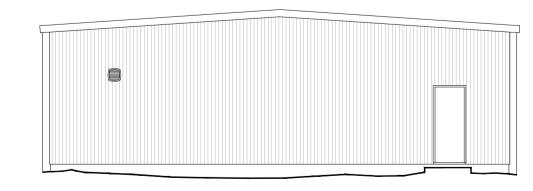


EXISTING ELEVATION | ELEVATION 2



EXISTING ELEVATION | ELEVATION 5



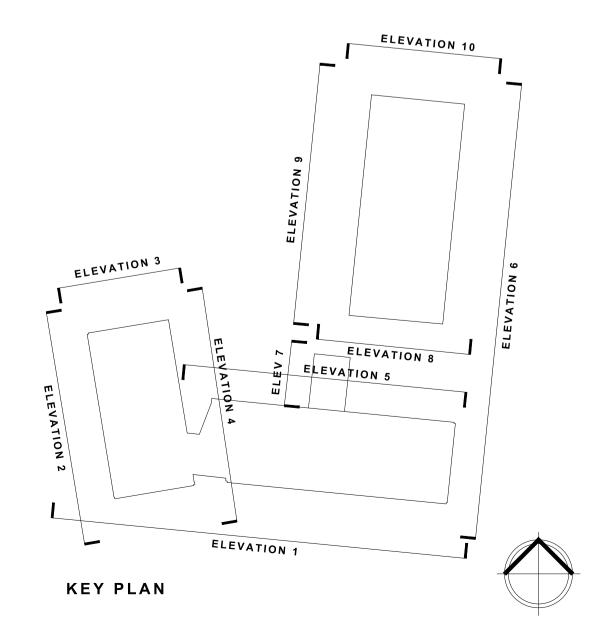


EXISTING ELEVATION | ELEVATION 10



status notes The copyright of this drawing belongs to Marrons Planning and should not be copied or reproduced without written consent. This drawing is for planning purposes only and is not to be used as a basis for construction. Do not scale from this drawing - use figured dimensions only.

# EXISTING ELEVATION | ELEVATION 7





drawing no.	1600529.2.17
scale	1:100@A1
date	March 2022
drawn by	AC
checked by	
revision	

Burley Appliances Ltd Lands End Way, Oakham project title client Burley Appliances Ltd drawing title

Class MA Application Existing Elevations